
# Square Lake Stakeholder Committee Meeting #2 - February 18, 2021

Future Land Use/Building Form

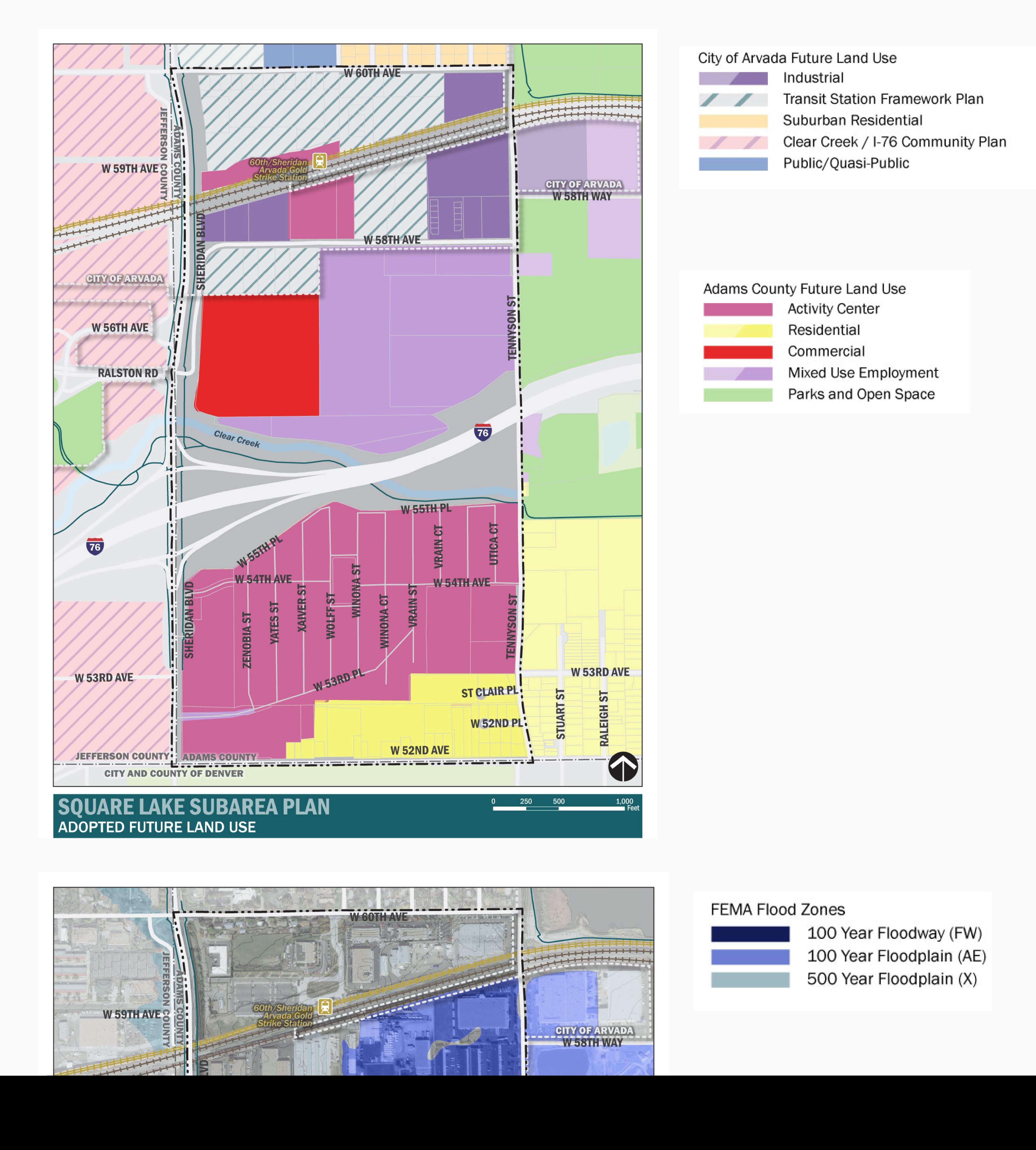




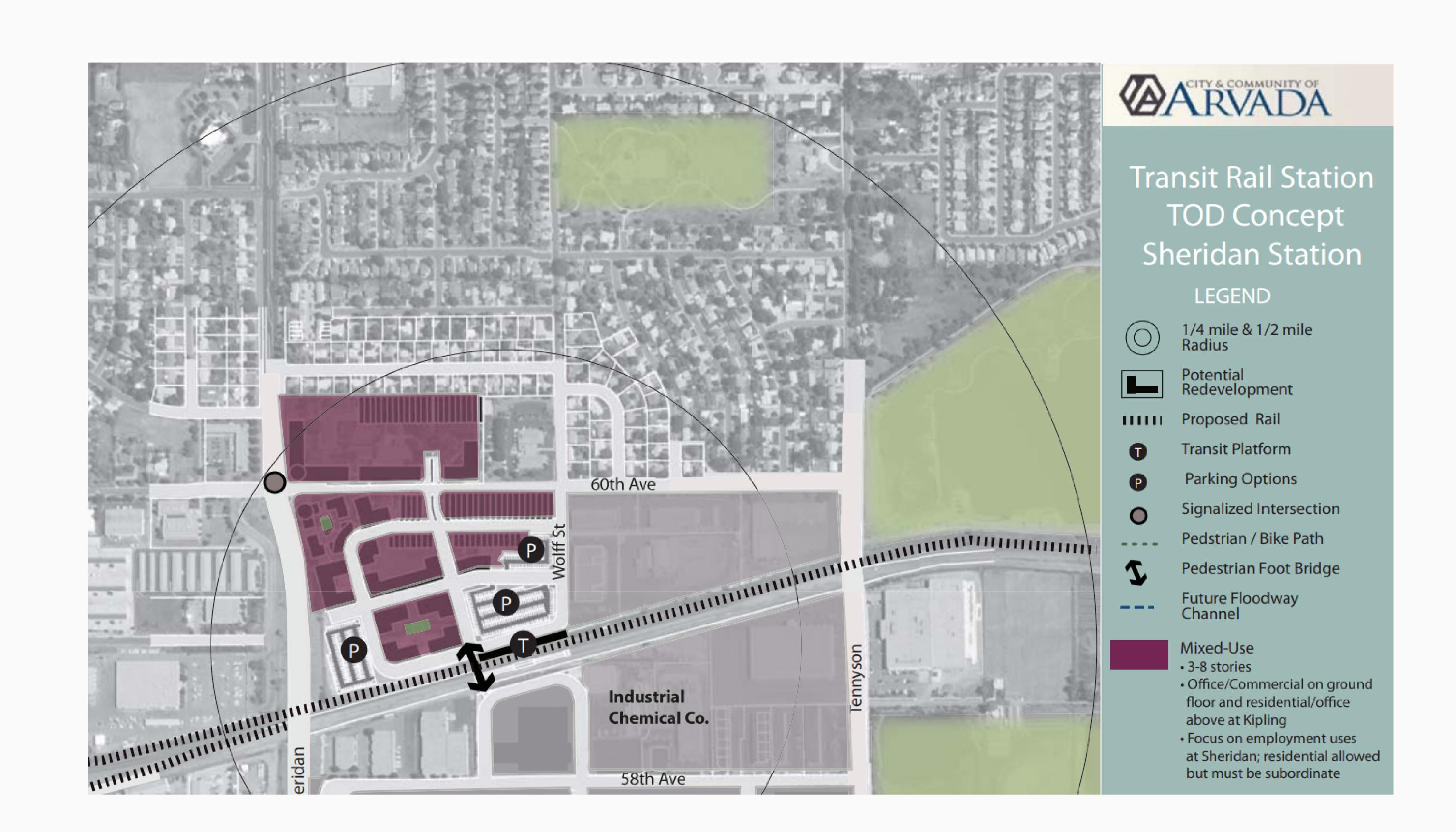


# PRESERVE: No envisioned changes to existing land use and maintain status quo building forms/heights. ENHANCE: Retain existing land use but diversify building form/height. EVOLVE: Re-envision land use.

### Reference Maps & Plan Content



## G-Line Area (from Transit Station Framework Plan)



# TOD Principles (from Transit Station Framework Plan)

- Defined center
- Active, 18-hour place
- Mix of uses, horizontally or vertically
- Compact pedestrian-oriented design
- Moderate to higher density development, especially near transit
- Limited, managed parkingSustained public leadership