

Board of County Commissioners

Eva J. Henry - District #1 Charles "Chaz" Tedesco - District #2 Emma Pinter - District #3 Steve O'Dorisio - District #4 Lynn Baca - District #5

PUBLIC HEARING AGENDA

NOTICE TO READERS: The Board of County Commissioners' meeting packets are prepared several days prior to the meeting. This information is reviewed and studied by the Board members to gain a basic understanding, thus eliminating lengthy discussions. Timely action and short discussion on agenda items does not reflect a lack of thought or analysis on the Board's part. An informational packet is available for public inspection in the Board's Office one day prior to the meeting.

THIS AGENDA IS SUBJECT TO CHANGE

Tuesday May 25, 2021 9:30 AM

Watch the virtual meeting through our You Tube Channel https://www.youtube.com/channel/UC7KDbF1XykrYlxnfhEH5XVA

1. ROLL CALL

2. PLEDGE OF ALLEGIANCE

3. MOTION TO APPROVE AGENDA

4. AWARDS AND PRESENTATIONS

5. PUBLIC COMMENT

A. Citizen Communication

Members of the public may submit written comments on any matter within the Board's subject matter jurisdiction or request to speak at the meeting through our eComment system at https://adcogov.legistar.com/Calendar.aspx

Residents are encouraged to submit comments, prior to the meeting, through written comment using eComment; eComment is integrated with the published meeting agenda and individuals may review the agenda item details and indicate their position on each item. A request to speak at the meeting may also be submitted using the eComment feature. You will be prompted to set up a user profile to allow you to comment, which will become part of the official public record. The eComment period opens when the agenda is published and closes at 4:30 p.m. the Monday prior to the noticed meeting.

- **B. Elected Officials' Communication**
- 6. CONSENT CALENDAR

Α.	List of Expenditures Under the Dates of May 10-14, 2021
В.	Minutes of the Commissioners' Proceedings from May 18, 2021
С.	Resolution Approving Abatement Petitions and Authorizing the Refund of Taxes for Account Numbers R018787, R0198657, R0134551, R0114765, R0181749, R0175862, R0179971, R0176519, R0153234, R0157622, R0165630, R0095605, R0191753 and R0161201 (File approved by ELT)
D.	Resolution Approving Right-of-Way Agreement between Adams County and Cool Sunshine Land, LLC, for Property Necessary for the York Street Roadway and Drainage Improvements Project from East 78th Avenue to East 88th Avenue (File approved by ELT)
Е.	Resolution Regarding Defense and Indemnification of Ryan Nalty as a Defendant Pursuant to C.R.S. § 24-10-101, Et Seq. (File approved by ELT)
F.	Resolution Regarding Defense and Indemnification of James Graham and Jai Rogers as Defendants Pursuant to C.R.S. § 24-10-101, Et Seq. (File approved by ELT)
G.	Resolution Granting a Permanent Drainage Facilities Easement Agreement from Adams County to P8 D-C Industrial Last Mile, LLC for Storm Water Drainage Purposes (File approved by ELT)
H.	Resolution Approving Right-of-Way Agreement between Adams County and Thomas A. Duensing Trust for Property Necessary for the York Street Roadway and Drainage Improvements Project from East 78th Avenue to East 88th Avenue (File approved by ELT)
I.	Resolution Approving Amendment to the Approval of Application in Case #RCU2020-00016 Washington Street Billboard CUP (File approved by ELT)
J.	Resolution Approving Amendment to the Approval of Application in Case #RCU2020-00013 StreetMedia 7080 York Billboard CUP (File approved by ELT)
К.	Resolution Approving Amendment to the Approval of Application in Case #RCU2020-00012 StreetMedia 70th Avenue Billboard (File approved by ELT)

7. NEW BUSINESS

A. COUNTY MANAGER

1.	Resolution Approving Task Order Eight between Adams County and Jviation Inc., to Provide a Cultural Survey and Master Drainage Study for the Colorado Air and Space Port (File approved by ELT)
2.	Resolution Approving Amendment Three to the Agreement between Adams County and Elliott Auto Supply, Inc., d.b.a. Factory Motor Parts for Onsite Auto Parts and General Automotive Lubricant Services (File approved by ELT)
3.	Resolution Approving an Agreement between Adams County and IHC Scott, Inc., for Construction Services for the Dahlia Street Roadway and Drainage Improvement Project (File approved by ELT)

4.	Resolution Approving an Agreement between Adams County and Egan Printing Company for County-Wide Printing Services (File approved by ELT)
5.	Resolution Approving Memorandum of Understanding between Adams County and the National Association of Counties for Services for the Annual Conference in July 2022 (File approved by ELT)
6.	Resolution Approving Memorandum of Understanding between Adams County and Colorado Counties Incorporated to Provide Services at the July 2022 National Association of Counties Conference (File approved by ELT)

B. COUNTY ATTORNEY

8. Motion to Adjourn into Executive Session Pursuant to C.R.S. 24-6-402(4)(e) for the Purpose of Instructing Negotiators Regarding Economic Incentives

9. Motion to Adjourn into Executive Session Pursuant to C.R.S. 24-6-402(4)(a) for the Purpose of Instructing Negotiators Regarding Property Sale or Acquisition

10. LAND USE HEARINGS

A. Cases to be Heard	
----------------------	--

1.	PLT2021-00005 Evelyn Acres Subdivision Exemption (File approved by ELT)
2.	VAC2020-00003 Plant and Hall Roadway Vacation (File approved by ELT)

11. ADJOURNMENT

AND SUCH OTHER MATTERS OF PUBLIC BUSINESS WHICH MAY ARISE

Net Warrant by Fund Summary

5/14/2021 13:56:45 Page - 1

Fund	Fund	
Number	Description	Amount
1	General Fund	534,785.97
4	Capital Facilities Fund	3,186,803.62
5	Golf Course Enterprise Fund	25,737.10
6	Equipment Service Fund	69,074.25
7	Stormwater Utility Fund	10,637.00
13	Road & Bridge Fund	1,464,767.48
19	Insurance Fund	578,141.60
27	Open Space Projects Fund	17,142.68
28	Open Space Sales Tax Fund	510,947.36
31	Head Start Fund	11,672.58
34	Comm Services Blk Grant Fund	25,562.38
35	Workforce & Business Center	4,928.62
43	Colorado Air & Space Port	91,586.21
		6,531,786.85

_

County of Adams

Net Warrants by Fund Detail

Page -

1 General Fund					
	Warrant	Supplier No	Supplier Name	Warrant Date	Amount
	00007517	1116766	GT MOLECULAR LLC	5/12/2021	11,840.00
	00007519	954349	ARTISTIC CUSTOM BADGES AND COI	5/12/2021	6,598.13
	00007520	1017428	B&R INDUSTRIES	5/12/2021	1,725.00
	00007522	378404	CARUSO JAMES LOUIS	5/12/2021	3,075.00
	00007523	37193	CINA & CINA FORENSIC CONSULTIN	5/12/2021	22,250.00
	00007525	1016895	G4S SECURE SOLUTIONS USA INC	5/12/2021	25,158.65
	00007529	77305	ROSTIE SANDRA	5/12/2021	2,600.00
	00759330	300982	UNITED SITE SERVICES	5/11/2021	288.93
	00759335	5991	ALMOST HOME INC	5/13/2021	5,000.00
	00759336	228213	ARAMARK REFRESHMENT SERVICES	5/13/2021	77.12
	00759339	43744	AUTOMATED BUILDING SOLUTIONS I	5/13/2021	6,945.00
	00759340	1103492	AVOLVE SOFTWARE CORP	5/13/2021	16,200.00
	00759342	40942	BI INCORPORATED	5/13/2021	23,363.80
	00759343	414193	BMC SOFTWARE INC	5/13/2021	3,773.47
	00759344	13160	BRIGHTON CITY OF (WATER)	5/13/2021	114.00
	00759345	13160	BRIGHTON CITY OF (WATER)	5/13/2021	778.79
	00759346	13160	BRIGHTON CITY OF (WATER)	5/13/2021	118.22
	00759347	13160	BRIGHTON CITY OF (WATER)	5/13/2021	10,290.33
	00759348	13160	BRIGHTON CITY OF (WATER)	5/13/2021	15,632.49
	00759349	48966	BUEHLER MOVING & STORAGE	5/13/2021	1,109.00
	00759350	726898	CA SHORT COMPANY	5/13/2021	21,154.25
	00759352	90207	CHARM TEX	5/13/2021	21,092.50
	00759353	43659	CINTAS FIRST AID & SAFETY	5/13/2021	110.00
	00759355	2381	COLO ANALYTICAL LABORATORY	5/13/2021	1,363.00
	00759356	4878	COLO BARRICADE CO	5/13/2021	6,989.50
	00759358	209334	COLO NATURAL GAS INC	5/13/2021	100.21
	00759359	2157	COLO OCCUPATIONAL MEDICINE PHY	5/13/2021	520.00
	00759361	1128467	COLORADO BOILER	5/13/2021	10,619.44
	00759362	13049	COMMUNITY REACH CENTER	5/13/2021	686.45
	00759363	1154230	COMMUNITY UPLIFT PARTNERSHIP	5/13/2021	19,208.09
	00759365	43403	COSTELLO ROBERT & SHARON	5/13/2021	100.00
	00759370	491318	EAGLE ROCKS DISTRIBUTING	5/13/2021	960.54
	00759371	430532	EASTERN ADAMS COUNTY METROPOLI	5/13/2021	805.30
	00759372	13409	EASTERN DISPOSE ALL	5/13/2021	72.50
	00759373	35867	ELDORADO ARTESIAN SPRINGS INC	5/13/2021	72.95
	00759378	47723	FEDEX	5/13/2021	171.72

1

General Fund

Warrant

00759379

00759382

County of Adams

Net Warrants by Fund Detail

Supplier No	Supplier Name	Warrant Date	Amount
197938	FIRST CALL OF COLO	5/13/2021	5,100.00
339325	FLEXENTIAL PROFESSIONAL SERVIC	5/13/2021	3,700.02
671123	FOUND MY KEYS	5/13/2021	530.50
12689	GALLS LLC	5/13/2021	406.96
689772	GENEDX INC	5/13/2021	1,500.00
516057	GONZALEZ, ALEXANDRA	5/13/2021	26.34
116633	GOVERNMENTJOBS.COM INC	5/13/2021	1,425.00
808845	GRONQUIST, CHRISTOPHER L	5/13/2021	65.00
809485	HAGGERTY BRIAN	5/13/2021	65.00
1164938	HERMAN MORGAN	5/13/2021	300.00
49039	170 PUBLISHING CO INC	5/13/2021	260.00
115496	INNOVEST PORTFOLIO SOLUTIONS L	5/13/2021	9,500.00
13565	INTERMOUNTAIN REA	5/13/2021	177.20
535598	JACHIMIAK PETERSON LLC	5/13/2021	987.00
10912	LANCHAGE LINE SERVICES	5/12/2021	1 176 70

00759582	339323	TLEAEN HALTKOTESSIONAL SERVIC	5/15/2021	5,700.02
00759385	671123	FOUND MY KEYS	5/13/2021	530.50
00759386	12689	GALLS LLC	5/13/2021	406.96
00759387	689772	GENEDX INC	5/13/2021	1,500.00
00759388	516057	GONZALEZ, ALEXANDRA	5/13/2021	26.34
00759389	116633	GOVERNMENTJOBS.COM INC	5/13/2021	1,425.00
00759390	808845	GRONQUIST, CHRISTOPHER L	5/13/2021	65.00
00759392	809485	HAGGERTY BRIAN	5/13/2021	65.00
00759393	1164938	HERMAN MORGAN	5/13/2021	300.00
00759394	49039	I70 PUBLISHING CO INC	5/13/2021	260.00
00759396	115496	INNOVEST PORTFOLIO SOLUTIONS L	5/13/2021	9,500.00
00759397	13565	INTERMOUNTAIN REA	5/13/2021	177.20
00759398	535598	JACHIMIAK PETERSON LLC	5/13/2021	987.00
00759400	40843	LANGUAGE LINE SERVICES	5/13/2021	1,176.70
00759401	1140349	LOS SIERRA'S BAR	5/13/2021	3,500.00
00759402	488944	MAIL MASTERS OF COLORADO	5/13/2021	10,160.79
00759403	564619	MARK YOUNG CONSTRUCTION INC	5/13/2021	93,969.90
00759404	580927	MASTERS VALUATION SERVICES	5/13/2021	3,250.00
00759405	1039410	MECSTAT LABORATORIES	5/13/2021	390.00
00759406	745674	MR REPAIR INC	5/13/2021	96.00
00759408	32509	NCS PEARSON INC	5/13/2021	269.75
00759410	124449	NMS LABS	5/13/2021	29,582.00
00759411	13774	NORTH PECOS WATER & SANITATION	5/13/2021	41.46
00759412	1164903	OLSON JACQUELINE	5/13/2021	250.00
00759413	429656	OPEX CORPORATION	5/13/2021	8,220.00
00759414	282112	ORACLE AMERICA INC	5/13/2021	3,508.09
00759415	473343	PALEO DNA	5/13/2021	378.00
00759417	669732	PATTERSON VETERINARY SUPPLY IN	5/13/2021	851.89
00759418	100332	PERKINELMER GENETICS	5/13/2021	50.00
00759419	176327	PITNEY BOWES GLOBAL FINANCIAL	5/13/2021	1,223.01
00759420	858763	POLITICO LLC	5/13/2021	7,455.00
00759422	44148	PRO FORCE LAW ENFORCEMENT	5/13/2021	4,312.55
00759423	365736	RACING UNDERGROUND LLC	5/13/2021	500.00
00759424	308437	RANDSTAD TECHNOLOGIES LLC	5/13/2021	648.00
00759427	13538	SHRED IT USA LLC	5/13/2021	30.00

County of Adams Net Warrants by Fund Detail

3

Page -

1	General Fun	d			
	Warrant	Supplier No	Supplier Name	Warrant Date	Amount
	00759428	13932	SOUTH ADAMS WATER & SANITATION	5/13/2021	428.74
	00759429	13932	SOUTH ADAMS WATER & SANITATION	5/13/2021	546.05
	00759430	13932	SOUTH ADAMS WATER & SANITATION	5/13/2021	48.18
	00759431	13932	SOUTH ADAMS WATER & SANITATION	5/13/2021	48.18
	00759432	13932	SOUTH ADAMS WATER & SANITATION	5/13/2021	150.18
	00759433	13932	SOUTH ADAMS WATER & SANITATION	5/13/2021	1,611.29
	00759434	1164901	SOUTH PLATTE CROSSING COMDOMIN	5/13/2021	17,876.56
	00759435	51001	SOUTHLAND MEDICAL LLC	5/13/2021	580.00
	00759436	227044	SOUTHWESTERN PAINTING	5/13/2021	16,742.00
	00759439	599714	SUMMIT FOOD SERVICE LLC	5/13/2021	31,209.50
	00759440	102754	SUMMIT PATHOLOGY	5/13/2021	4,153.38
	00759441	52553	SWEEP STAKES UNLIMITED	5/13/2021	50.00
	00759443	22538	THOMSON REUTERS - WEST	5/13/2021	455.60
	00759444	319978	TONSAGER DENNIS	5/13/2021	65.00
	00759445	38221	TRANE US INC	5/13/2021	5,979.12
	00759446	810316	TRELOAR TARA A	5/13/2021	65.00
	00759447	1094	TRI COUNTY HEALTH DEPT	5/13/2021	517.19
	00759448	666214	TYGRETT DEBRA R	5/13/2021	325.00
	00759449	51179	UNITED PARCEL SERVICE INC	5/13/2021	939.35
	00759452	8076	VERIZON WIRELESS	5/13/2021	294.30
	00759453	8076	VERIZON WIRELESS	5/13/2021	120.03
	00759454	28566	VERIZON WIRELESS	5/13/2021	40.01
	00759455	28617	VERIZON WIRELESS	5/13/2021	3,160.99
	00759456	7162	WAGNER GEORGIA C	5/13/2021	15.00
	00759457	46796	WESTMINSTER CITY OF	5/13/2021	2,649.64
	00759458	702804	WOLFE SANDRA KAY	5/13/2021	65.00
	00759459	13822	XCEL ENERGY	5/13/2021	183.00
	00759460	13822	XCEL ENERGY	5/13/2021	8,984.01
	00759461	13822	XCEL ENERGY	5/13/2021	234.27
	00759462	13822	XCEL ENERGY	5/13/2021	180.70
	00759463	13822	XCEL ENERGY	5/13/2021	708.33
	00759464	13822	XCEL ENERGY	5/13/2021	947.45
	00759465	13822	XCEL ENERGY	5/13/2021	49.33
	00759466	13822	XCEL ENERGY	5/13/2021	85.11
	00759467	13822	XCEL ENERGY	5/13/2021	102.32
	00759468	13822	XCEL ENERGY	5/13/2021	76.35

4

Page -

Net Warrants by Fund Detail

_				
arrant	Supplier No	Supplier Name	Warrant Date	Amount
0759469	13822	XCEL ENERGY	5/13/2021	33.57
0759470	13822	XCEL ENERGY	5/13/2021	169.33
)759471	13822	XCEL ENERGY	5/13/2021	26.37
)^)^	759469 759470	7594691382275947013822	759469 13822 XCEL ENERGY 759470 13822 XCEL ENERGY	75946913822XCEL ENERGY5/13/202175947013822XCEL ENERGY5/13/2021

Fund Total 534,785.97

Net Warrants by Fund Detail

4	Capital Facil	ities Fund			
	Warrant	Supplier No	Supplier Name	Warrant Date	Amount
	00007526	346412	JPMORGAN CHASE BANK	5/12/2021	32,033.25
	00007530	162100	UMB BANK NA	5/12/2021	3,134,329.63
	00007531	737980	WOLD ARCHITECTS AND ENGINEERS	5/12/2021	618.49
	00759366	798606	D2C ARCHITECTS INC	5/13/2021	5,043.95
	00759391	12812	GROUND ENGINEERING CONSULTANTS	5/13/2021	2,053.75
	00759437	740359	STANTEC ARCHITECTURE INC	5/13/2021	12,724.55

Fund Total 3,186,803.62

R5504002			County of Adams		5/14/2021	13:44:55
			Net Warrants by Fund Detail		Page -	6
5	Golf Course	Enterprise Fund				
	Warrant	Supplier No	Supplier Name	Warrant Date	Amount	
	00007527	6177	PROFESSIONAL RECREATION MGMT I	5/12/2021	25,737.10	
				Fund Total	25,737.10	

Net Warrants by Fund Detail

Warrant	Supplier No	Supplier Name	Warrant Date	Amount
00759331	23962	ACS MANAGEMENT LLC	5/13/2021	4,268.0
00759341	32682	BEARCOM WIRELESS WORLDWIDE	5/13/2021	9,763.0
00759376	346750	FACTORY MOTOR PARTS	5/13/2021	8,344.2
00759381	1042593	FLEX FLEET RENTAL LLC	5/13/2021	5,040.0
00759421	324769	PRECISE MRM LLC	5/13/2021	5,784.0
00759425	16237	SAM HILL OIL INC	5/13/2021	35,875.02

Fund Total 69,074.25

Net Warrants by Fund Detail

7	Stormwater Utility Fund							
	Warrant	Supplier No	Supplier Name	Warrant Date	Amount			
	00007528	433702	QUANTUM WATER & ENVIRONMENT	5/12/2021	8,025.00			
	00759360	98554	COLO STORMWATER COUNCIL	5/13/2021	500.00			
	00759451	158184	UTILITY NOTIFICATION CENTER OF	5/13/2021	2,112.00			

10,637.00 **Fund Total**

13

Road & Bridge Fund

Supplier No

Warrant

County of Adams

Page -

9

Net Warrants by Fund Detail

The warrants by Fund Det	an		
Supplier Name	Warrant Date	Amount	
ARVADA CITY OF	5/14/2021	21,113.70	
AURORA CITY OF	5/14/2021	284,959.69	
BENNETT TOWN OF	5/14/2021	11 545 05	

00007533	89295	ARVADA CITY OF	5/14/2021	21,113.70
00007534	89296	AURORA CITY OF	5/14/2021	284,959.69
00007535	89297	BENNETT TOWN OF	5/14/2021	11,545.05
00007536	89298	BRIGHTON CITY OF	5/14/2021	166,224.88
00007538	89299	COMMERCE CITY CITY OF	5/14/2021	200,632.80
00007540	89300	FEDERAL HEIGHTS CITY OF	5/14/2021	32,348.80
00007541	89301	NORTHGLENN CITY OF	5/14/2021	101,082.22
00007542	89302	THORNTON CITY OF	5/14/2021	379,302.81
00007545	89304	WESTMINSTER CITY OF	5/14/2021	203,730.05
00759333	411865	ALFRED BENESCH & CO	5/13/2021	12,768.25
00759334	9507	ALLIED RECYCLED AGGREGATES	5/13/2021	16,039.67
00759368	237568	DESIGN WORKSHOP	5/13/2021	3,052.60
00759375	873559	EST INC	5/13/2021	30,732.25
00759395	34817	ICON ENGINEERING INC	5/13/2021	1,234.71

Fund Total

1,464,767.48

Net Warrants by Fund Detail

19	Insurance Fund								
	Warrant	Supplier No	Supplier Name	Warrant Date	Amount				
	00007543	37223	UNITED HEALTH CARE INSURANCE C	5/14/2021	383,262.72				
	00007544	37223	UNITED HEALTH CARE INSURANCE C	5/14/2021	152,288.43				
	00759351	726898	CA SHORT COMPANY	5/13/2021	9,316.00				
	00759357	17565	COLO FRAME & SUSPENSION	5/13/2021	4,130.09				
	00759374	219503	ELKUS & SISSON PC AND	5/13/2021	6,073.43				
	00759380	34969	FITNESS TECH	5/13/2021	550.00				
	00759384	1142496	FORENSIC DISCOVERY LLC	5/13/2021	12,201.92				
	00759407	61886	NATHAN DUMM & MAYER PC	5/13/2021	10,019.01				
	00759416	1129923	PARENTE LISA	5/13/2021	300.00				
				Fund Total	578,141.60				

Net Warrants by Fund Detail

27	Open Space Projects Fund						
	Warrant 00759438	Supplier No 266133	Supplier Name	Warrant Date	Amount 17,142.68		
	00707120	200100			1,,1,2,00		

17,142.68

Fund Total

Net Warrants by Fund Detail

28	Open Space Sales Tax Fund							
	Warrant	Supplier No	Supplier Name	Warrant Date	Amount			
	00007521	1019666	BENNETT TOWN OF	5/12/2021	82,800.00			
	00007537	1019665	BRIGHTON CITY OF	5/14/2021	378,147.36			
	00007539	89299	COMMERCE CITY CITY OF	5/14/2021	50,000.00			

Fund Total 510,947.36

Net Warrants by Fund Detail

31	Head Start Fund						
	Warrant	Supplier No	Supplier Name	Warrant Date	Amount		
	00759367	45567	DENVER CHILDREN'S ADVOCACY CTR	5/13/2021	8,524.30		
	00759369	1052031	DFA DAIRY BRANDS CORPORATE LLC	5/13/2021	221.25		
	00759442	13770	SYSCO DENVER	5/13/2021	2,927.03		

Fund Total 11,672.58

Net Warrants by Fund Detail

34	Comm Services Blk Grant Fund						
	Warrant	Supplier No	Supplier Name	Warrant Date	Amount		
	00759377	8818069	FAMILY TREE INC	5/13/2021	2,499.28		
	00759409	689895	NEW LEGACY CHARTER	5/13/2021	10,573.81		
	00759426	58925	SERVICIOS DE LA RAZA INC	5/13/2021	12,489.29		
				Fund Total	25,562.38		

Net Warrants by Fund Detail

35	Workforce &	Business Center			
	Warrant	Supplier No	Supplier Name	Warrant Date	Amount
	00759332	252050	ADAMS COUNTY HUMAN SERVICES	5/13/2021	88.62
	00759364	1483	COMPUTER SYSTEMS DESIGN	5/13/2021	4,800.00
	00759383	948755	FLORES ESPARANZA	5/13/2021	40.00

Fund Total 4,928.62

Net Warrants by Fund Detail

43	Colorado Air	& Space Port			
	Warrant	Supplier No	Supplier Name	Warrant Date	Amount
	00007518	977209	ADT COMMERCIAL LLC	5/12/2021	1,184.00
	00007524	709816	CITY SERVICEVALCON LLC	5/12/2021	48,418.81
	00759337	201312	ARAPAHOE SIGN ARTS INC	5/13/2021	564.00
	00759338	80118	AT&T CORP	5/13/2021	113.22
	00759354	852482	CLEARWAY ENERGY GROUP LLC	5/13/2021	2,839.12
	00759399	27626	JOHN ELWAY CHEVROLET	5/13/2021	38,180.00
	00759450	300982	UNITED SITE SERVICES	5/13/2021	287.06

Fund Total 91,586.21

Page - 17

Grand Total <u>6,531,786.85</u>

R5504001	County of Adams						14:03:06	
Vendor Payment Report								
99800	All Ofc Shared Direct	Fund	Voucher	Batch No	GL Date	Amount		
	Postage & Freight ADAMS COUNTY HUMAN SERVICES	00035	995647	391055 De	5/10/2021 Account Total epartment Total	8	88.62 88.62 88.62	

R5504001			5/14/2021 14:03:06			
	Ver		Page - 2			
2051	ANS - Admin & Customer Care	Fund	Voucher	Batch No	GL Date	Amount
	Animal Control/Shelter					
	HERMAN MORGAN	00001	995788	391547	5/12/2021	300.00
	OLSON JACQUELINE	00001	995786	391547	5/12/2021	250.00
					Account Total	550.00
	Operating Supplies					
	ARAMARK REFRESHMENT SERVICES	00001	995787	391547	5/12/2021	77.12
					Account Total	77.12
				D	epartment Total	627.12

R5504001		5/14/2021 14:03:06				
	,	Vendor Payment Repor	t			Page - 3
1040	Assessor Administration	Fund	Voucher	Batch No	GL Date	Amount
	Legal Notices					
	I70 PUBLISHING CO INC	00001	995648	391300	5/10/2021	260.00
					Account Total	260.00
	Printing External					
	MAIL MASTERS OF COLORADO	00001	995654	391300	5/10/2021	10,160.79
					Account Total	10,160.79
				D	epartment Total	10,420.79

R5504001	County of Adams					5/14/2021	14:03:06
Vendor Payment Report							
1011	Board of County Commissioners	Fund	Voucher	Batch No	GL Date	Amount	
	Special Events ALMOST HOME INC	00001	995643	391221 D	5/7/2021 Account Total epartment Total	5,0	00.00 00.00 00.00

Vendor Payment Report

5/14/202	1 14:03:06

Page -	5

4 Capital Facilities Fund	Fund	Voucher	Batch No	GL Date	Amount
Cash With Trustee					
JPMORGAN CHASE BANK	00004	994707	390267	4/27/2021	32,033.25
UMB BANK NA	00004	994234	389477	4/15/2021	3,134,329.63
				Account Total	3,166,362.88
Received not Vouchered Clrg					
D2C ARCHITECTS INC	00004	995850	391633	5/13/2021	5,043.95
GROUND ENGINEERING CONSULTAN	ΓS 00004	995812	391633	5/13/2021	2,053.75
STANTEC ARCHITECTURE INC	00004	995813	391633	5/13/2021	12,724.55
WOLD ARCHITECTS AND ENGINEERS	00004	995805	391551	5/12/2021	450.16
WOLD ARCHITECTS AND ENGINEERS	00004	995806	391551	5/12/2021	168.33
				Account Total	20,440.74
			Ε	Department Total	3,186,803.62

R5504001		5/14/2021 14:03:06					
	Vendor Payment Report						
4302	CASP Administration	Fund	Voucher	Batch No	GL Date	Amount	
	Telephone						
	AT&T CORP	00043	995639	391213	5/7/2021	98.14	
					Account Total	98.14	
	Water/Sewer/Sanitation						
	UNITED SITE SERVICES	00043	995770	391213	5/7/2021	287.06	
					Account Total	287.06	
				D	Department Total	385.20	

R5504001		County of Adams				5/14/2021	14:03:06
Vendor Payment Report							
4308	CASPATCT	Fund	Voucher	Batch No	GL Date	Amount	
	Telephone AT&T CORP	00043	995639	391213 D	5/7/2021 Account Total epartment Total		7.54 7.54 7.54

504001		County of Adams				5/14/2021 14:03:06	
	Vendor Payment Report						
4304	CASP Operations/Maintenance	Fund	Voucher	Batch No	GL Date	Amount	
	Building Repair & Maint						
	ADT COMMERCIAL LLC	00043	995771	391450	5/11/2021	1,184.00	
					Account Total	1,184.00	
	Gas & Electricity						
	CLEARWAY ENERGY GROUP LLC	00043	995626	391108	5/6/2021	1,120.43	
	CLEARWAY ENERGY GROUP LLC	00043	995627	391108	5/6/2021	699.50	
	CLEARWAY ENERGY GROUP LLC	00043	995628	391108	5/6/2021	512.22	
	CLEARWAY ENERGY GROUP LLC	00043	995629	391108	5/6/2021	506.97	
					Account Total	2,839.12	
	Landside Expenses						
	ARAPAHOE SIGN ARTS INC	00043	995808	391554	5/12/2021	564.00	
					Account Total	564.00	
	Telephone						
	AT&T CORP	00043	995639	391213	5/7/2021	7.54	
					Account Total	7.54	
				Γ	Department Total	4,594.66	

R5504001		County of Adams				5/14/2021 14:03:06
		Vendor Payment Repo	rt			Page - 9
1022	CLK Elections	Fund	Voucher	Batch No	GL Date	Amount
	Destruction of Records					
	SHRED IT USA LLC	00001	995785	391543	5/12/2021	30.00
					Account Total	30.00
	Mileage Reimbursements					
	31912	00001	995625	391101	5/6/2021	26.34
					Account Total	26.34
				Ε	Department Total	56.34

R5504001		County of Adams				5/14/2021	14:03:06
		Vendor Payment Repor	t			Page -	10
43	Colorado Air & Space Port	Fund	Voucher	Batch No	GL Date	Amount	
	Received not Vouchered Clrg						
	CITY SERVICEVALCON LLC	00043	995807	391551	5/12/2021	17,5	84.74
	CITY SERVICEVALCON LLC	00043	995798	391551	5/12/2021	30,8	34.07
	JOHN ELWAY CHEVROLET	00043	995837	391633	5/13/2021	38,1	80.00
					Account Total	86,5	98.81
				De	epartment Total	86,5	98.81

R5504001		County of Adams				5/14/2021 14:03:06
		Vendor Payment Report	t			Page - 11
9264	Community Recovery	Fund	Voucher	Batch No	GL Date	Amount
	Contract Employment					
	RANDSTAD TECHNOLOGIES LLC	00001	995719	391437	5/11/2021	648.00
					Account Total	648.00
	Equipment Rental					
	FLEX FLEET RENTAL LLC	00001	995610	391085	5/6/2021	5,040.00
					Account Total	5,040.00
	Grants to Other Institutions					
	LOS SIERRA'S BAR	00001	995809	391631	5/13/2021	3,500.00
					Account Total	3,500.00
				D	epartment Total	9,188.00

R5504001		County of Adams				5/14/2021	14:03:06
		Vendor Payment Repor	t			Page -	12
1013	County Attorney	Fund	Voucher	Batch No	GL Date	Amount	-
	Other Professional Serv						
	SWEEP STAKES UNLIMITED	00001	995655	391407	5/11/2021		50.00
	WAGNER GEORGIA C	00001	995656	391407	5/11/2021		15.00
					Account Total		65.00
				D	epartment Total		65.00

R5504001

County of Adams

5/14/2021 14:03:06

Vendor Payment Report

Page - 13

2031	County Coroner	Fund	Voucher	Batch No	GL Date	Amount
	Medical Services					
	CARUSO JAMES LOUIS	00001	995665	391414	5/11/2021	3,075.00
	CINA & CINA FORENSIC CONSULTIN	00001	995664	391413	5/11/2021	22,250.00
					Account Total	25,325.00
	Operating Supplies					
	ELDORADO ARTESIAN SPRINGS INC	00001	995743	391441	5/11/2021	11.0
	ELDORADO ARTESIAN SPRINGS INC	00001	995744	391441	5/11/2021	22.0
	ELDORADO ARTESIAN SPRINGS INC	00001	995746	391441	5/11/2021	39.9
	SOUTHLAND MEDICAL LLC	00001	995759	391441	5/11/2021	580.00
					Account Total	652.9
	Other Professional Serv					
	COLO OCCUPATIONAL MEDICINE PHY	00001	995754	391441	5/11/2021	520.0
	FEDEX	00001	995760	391441	5/11/2021	113.4
	FEDEX	00001	995761	391441	5/11/2021	24.5
	FEDEX	00001	995762	391441	5/11/2021	33.6
	FIRST CALL OF COLO	00001	995755	391441	5/11/2021	5,100.0
	GENEDX INC	00001	995750	391441	5/11/2021	1,500.0
	MECSTAT LABORATORIES	00001	995747	391441	5/11/2021	195.0
	MECSTAT LABORATORIES	00001	995749	391441	5/11/2021	195.0
	MR REPAIR INC	00001	995742	391441	5/11/2021	96.0
	NMS LABS	00001	995753	391441	5/11/2021	29,582.0
	PALEO DNA	00001	995751	391441	5/11/2021	378.0
	PERKINELMER GENETICS	00001	995764	391441	5/11/2021	50.0
	SUMMIT PATHOLOGY	00001	995752	391441	5/11/2021	4,153.3
	THOMSON REUTERS - WEST	00001	995763	391441	5/11/2021	455.6
	UNITED PARCEL SERVICE INC	00001	995756	391441	5/11/2021	510.6
	UNITED PARCEL SERVICE INC	00001	995757	391441	5/11/2021	125.7
	UNITED PARCEL SERVICE INC	00001	995758	391441	5/11/2021	302.9
					Account Total	43,336.0
				Γ	Department Total	69,314.0

Vendor Payment Report						
951016	CSBG	Fund	Voucher	Batch No	GL Date	Amount
	Grants to Other Instit					
	FAMILY TREE INC	00034	995548	391076	5/6/2021	2,499.28
	NEW LEGACY CHARTER	00034	995550	391076	5/6/2021	10,573.81
	SERVICIOS DE LA RAZA INC	00034	995553	391076	5/6/2021	12,489.29
					Account Total	25,562.38
				De	partment Total	25,562.38

5/14/2021 14:03:06

R5504001

Vendor Payment Report

6	Equipment Service Fund	Fund	Voucher	Batch No	GL Date	Amount
	Received not Vouchered Clrg					
	ACS MANAGEMENT LLC	00006	995877	391633	5/13/2021	4,268.00
	BEARCOM WIRELESS WORLDWIDE	00006	995871	391633	5/13/2021	9,763.02
	PRECISE MRM LLC	00006	995882	391633	5/13/2021	5,784.00
	SAM HILL OIL INC	00006	995872	391633	5/13/2021	1,239.87
	SAM HILL OIL INC	00006	995873	391633	5/13/2021	354.45
	SAM HILL OIL INC	00006	995874	391633	5/13/2021	18,287.56
	SAM HILL OIL INC	00006	995875	391633	5/13/2021	2,015.42
	SAM HILL OIL INC	00006	995876	391633	5/13/2021	13,977.72
					Account Total	55,690.04
				De	partment Total	55,690.04

5/14/2021 14:03:06

15 Page -

R5504001		County of Adams				5/14/2021 14:03:06
		Vendor Payment Repor	·t			Page - 16
9114	Fleet - Commerce City	Fund	Voucher	Batch No	GL Date	Amount
	Vehicle Parts & Supplies FACTORY MOTOR PARTS	00006	995609	391085 De	5/6/2021 Account Total partment Total	8,344.21 8,344.21 8,344.21

R5504001		County of Adams				5/14/2021 14:03:06
		Vendor Payment Report	t			Page - 17
1076	FO - Adams County Svc Center	Fund	Voucher	Batch No	GL Date	Amount
	Gas & Electricity					
	Energy Cap Bill ID=11655	00001	995504	391058	4/23/2021	8,984.01
					Account Total	8,984.01
	Water/Sewer/Sanitation					
	Energy Cap Bill ID=11641	00001	995505	391058	4/13/2021	1,611.29
					Account Total	1,611.29
				D	Department Total	10,595.30

Vendor Payment Report

5/14/2021 14:03:06

Page - 18

1091FO - Administration	Fund	Voucher	Batch No	GL Date	Amount
Consultant Services					
MASTERS VALUATION SERVICES	00001	995677	391419	5/11/2021	3,250.00
				Account Total	3,250.00
Gas & Electricity					
Energy Cap Bill ID=11638	00001	995507	391058	4/12/2021	177.20
Energy Cap Bill ID=11648	00001	995508	391058	4/19/2021	100.21
Energy Cap Bill ID=11651	00001	995509	391058	4/19/2021	234.27
Energy Cap Bill ID=11653	00001	995510	391058	4/23/2021	180.70
Energy Cap Bill ID=11656	00001	995511	391058	4/21/2021	708.33
				Account Total	1,400.71
Maintenance Contracts					
VERIZON WIRELESS	00001	995680	391419	5/11/2021	294.30
VERIZON WIRELESS	00001	995681	391419	5/11/2021	120.03
				Account Total	414.33
Water/Sewer/Sanitation					
EASTERN DISPOSE ALL	00001	995683	391419	5/11/2021	72.50
				Account Total	72.50
			E	Department Total	5,137.54

R5504001		County of Adams				5/14/2021	14:03:06
		Vendor Payment Repor	·t			Page -	19
1060	FO - Community Corrections	Fund	Voucher	Batch No	GL Date	Amount	
	Water/Sewer/Sanitation Energy Cap Bill ID=11643	00001	995495	391058	4/13/2021		28.74
					Account Total		28.74
				D	epartment Total	4	28.74

5504001		County of Adams				5/14/2021 14:03:06
		Vendor Payment Repo	rt			Page - 20
1070	FO - Honnen/Plan&Devel/MV Ware	Fund	Voucher	Batch No	GL Date	Amount
	Gas & Electricity					
	Energy Cap Bill ID=11654	00001	995496	391058	4/23/2021	183.00
					Account Total	183.00
	Water/Sewer/Sanitation					
	Energy Cap Bill ID=11639	00001	995497	391058	4/13/2021	546.05
	Energy Cap Bill ID=11640	00001	995498	391058	4/13/2021	48.18
	Energy Cap Bill ID=11642	00001	995499	391058	4/13/2021	48.18
	Energy Cap Bill ID=11649	00001	995500	391058	4/20/2021	150.18
					Account Total	792.59
				D	epartment Total	975.59

R5504001		County of Adams				5/14/2021	14:03:06
		Vendor Payment Repor	·t			Page -	21
1079	FO - Human Services Center	Fund	Voucher	Batch No	GL Date	Amount	
	Water/Sewer/Sanitation Energy Cap Bill ID=11645	00001	995506	391058	4/15/2021 Account Total		46.84 46.84
				D	epartment Total		46.84

R5504001	C	County of Adams				5/14/2021 14:03:06
	Vend	lor Payment Repo	·t			Page - 22
1067	FO - Old Human Service Bldg	Fund	Voucher	Batch No	GL Date	Amount
	Other Repair & Maint					
	SOUTH PLATTE CROSSING COMDOMIN	00001	995676	391419	5/11/2021	5,784.63
	SOUTH PLATTE CROSSING COMDOMIN	00001	995676	391419	5/11/2021	5,582.58
	SOUTH PLATTE CROSSING COMDOMIN	00001	995676	391419	5/11/2021	6,509.35
					Account Total	17,876.56
				De	epartment Total	17,876.56

R5504001		County of Adams				5/14/2021 14:03:06
		Vendor Payment Repor	t			Page - 23
1062	FO - Other Facilities	Fund	Voucher	Batch No	GL Date	Amount
	Building Rental					
	ROSTIE SANDRA	00001	995646	391297	5/10/2021	2,600.00
					Account Total	2,600.00
	Gas & Electricity					
	XCEL ENERGY	00001	995645	391055	5/10/2021	85.11
					Account Total	85.11
				D	epartment Total	2,685.11

R5504001		County of Adams				5/14/2021 14:03:06
	Ve	endor Payment Repo	t			Page - 24
1123	FO - Riverdale Animal Shelter	Fund	Voucher	Batch No	GL Date	Amount
	Building Repair & Maint COLO ANALYTICAL LABORATORY	00001	995672	391419 De	5/11/2021 Account Total partment Total	1,363.00 1,363.00 1,363.00

R5504001		County of Adams				5/14/2021 14:03:06
		Vendor Payment Repor	t			Page - 25
1112	FO - Sheriff HQ/Coroner Bldg	Fund	Voucher	Batch No	GL Date	Amount
	Gas & Electricity					
	Energy Cap Bill ID=11652	00001	995512	391058	4/23/2021	947.45
					Account Total	947.45
	Water/Sewer/Sanitation					
	Energy Cap Bill ID=11637	00001	995513	391058	4/15/2021	114.00
	Energy Cap Bill ID=11650	00001	995514	391058	4/15/2021	778.79
					Account Total	892.79
				D	epartment Total	1,840.24

	·				
	Vendor Payment Repo	rt			Page - 26
FO - Sheriff Maintenance	Fund	Voucher	Batch No	GL Date	Amount
Building Repair & Maint					
COLORADO BOILER	00001	995884	391633	5/13/2021	.44
TRANE US INC	00001	995671	391419	5/11/2021	617.00
				Account Total	617.44
Water/Sewer/Sanitation					
Energy Cap Bill ID=11634	00001	995515	391058	4/15/2021	118.22
Energy Cap Bill ID=11635	00001	995516	391058	4/15/2021	10,290.33
Energy Cap Bill ID=11636	00001	995517	391058	4/15/2021	15,632.49
				Account Total	26,041.04
			Γ	Department Total	26,658.48
	Building Repair & Maint COLORADO BOILER TRANE US INC Water/Sewer/Sanitation Energy Cap Bill ID=11634 Energy Cap Bill ID=11635	FO - Sheriff MaintenanceFundBuilding Repair & MaintCOLORADO BOILER00001TRANE US INC00001Water/Sewer/SanitationEnergy Cap Bill ID=1163400001Energy Cap Bill ID=1163500001	Building Repair & MaintCOLORADO BOILER00001995884TRANE US INC00001995671Water/Sewer/SanitationEnergy Cap Bill ID=1163400001995515Energy Cap Bill ID=1163500001995516	FO - Sheriff MaintenanceFundVoucherBatch NoBuilding Repair & Maint COLORADO BOILER00001995884391633TRANE US INC00001995671391419Water/Sewer/Sanitation Energy Cap Bill ID=1163400001995515391058Energy Cap Bill ID=1163500001995516391058Energy Cap Bill ID=1163600001995517391058	FO - Sheriff Maintenance Fund Voucher Batch No GL Date Building Repair & Maint GL Date GL Date GL Date </td

5/14/2021 14:03:06

R5504001

R5504001	County of Adams						14:03:06
		Vendor Payment Repor	·t			Page -	27
1075	FO - Strasburg/Whittier	Fund	Voucher	Batch No	GL Date	Amount	
	Water/Sewer/Sanitation Energy Cap Bill ID=11644	00001	995503	391058 D	4/13/2021 Account Total epartment Total	8	05.30 05.30 05.30

R5504001	County of Adams						14:03:06
	Vendor Payment Report						
1072	FO - West Services Center	Fund	Voucher	Batch No	GL Date	Amount	
	Water/Sewer/Sanitation						
	Energy Cap Bill ID=11646	00001	995501	391058	4/15/2021	5	49.62
	Energy Cap Bill ID=11647	00001	995502	391058	4/15/2021		53.18
					Account Total	6	602.80
				D	epartment Total	6	02.80

R5504001

County of Adams

5/14/2021 14:03:06

Vendor Payment Report

1	General Fund	Fund	Voucher	Batch No	GL Date	Amount
	Received not Vouchered Clrg					
	GT MOLECULAR LLC	00001	995803	391551	5/12/2021	11,840.00
	AUTOMATED BUILDING SOLUTIONS I	00001	995856	391633	5/13/2021	6,945.00
	AVOLVE SOFTWARE CORP	00001	995869	391633	5/13/2021	8,100.00
	AVOLVE SOFTWARE CORP	00001	995870	391633	5/13/2021	8,100.00
	B&R INDUSTRIES	00001	995795	391551	5/12/2021	600.00
	B&R INDUSTRIES	00001	995796	391551	5/12/2021	525.00
	B&R INDUSTRIES	00001	995797	391551	5/12/2021	600.00
	BI INCORPORATED	00001	995820	391633	5/13/2021	23,363.80
	BMC SOFTWARE INC	00001	995840	391633	5/13/2021	3,773.47
	BUEHLER MOVING & STORAGE	00001	995811	391633	5/13/2021	1,109.00
	CA SHORT COMPANY	00001	995878	391633	5/13/2021	18,854.25
	CA SHORT COMPANY	00001	995879	391633	5/13/2021	2,300.00
	CHARM TEX	00001	995821	391633	5/13/2021	21,092.50
	COLORADO BOILER	00001	995884	391633	5/13/2021	10,619.00
	COMMUNITY UPLIFT PARTNERSHIP	00001	995818	391633	5/13/2021	19,208.09
	EAGLE ROCKS DISTRIBUTING	00001	995881	391633	5/13/2021	960.54
	FLEXENTIAL PROFESSIONAL SERVIC	00001	995838	391633	5/13/2021	1,850.01
	FLEXENTIAL PROFESSIONAL SERVIC	00001	995839	391633	5/13/2021	1,850.01
	FOUND MY KEYS	00001	995822	391633	5/13/2021	530.50
	G4S SECURE SOLUTIONS USA INC	00001	995799	391551	5/12/2021	6,253.92
	G4S SECURE SOLUTIONS USA INC	00001	995800	391551	5/12/2021	6,313.23
	G4S SECURE SOLUTIONS USA INC	00001	995801	391551	5/12/2021	6,313.23
	G4S SECURE SOLUTIONS USA INC	00001	995802	391551	5/12/2021	6,278.27
	GALLS LLC	00001	995823	391633	5/13/2021	119.47
	GALLS LLC	00001	995824	391633	5/13/2021	139.97
	GALLS LLC	00001	995825	391633	5/13/2021	123.55
	GALLS LLC	00001	995826	391633	5/13/2021	23.97
	GOVERNMENTJOBS.COM INC	00001	995842	391633	5/13/2021	1,425.00
	INNOVEST PORTFOLIO SOLUTIONS L	00001	995857	391633	5/13/2021	9,500.00
	JACHIMIAK PETERSON LLC	00001	995816	391633	5/13/2021	987.00
	MARK YOUNG CONSTRUCTION INC	00001	995862	391633	5/13/2021	29,327.70
	MARK YOUNG CONSTRUCTION INC	00001	995863	391633	5/13/2021	6,188.50
	MARK YOUNG CONSTRUCTION INC	00001	995864	391633	5/13/2021	63,399.50
	NCS PEARSON INC	00001	995827	391633	5/13/2021	269.75
	OPEX CORPORATION	00001	995886	391633	5/13/2021	8,220.00

Vendor Payment Report

5/14/2021 14:03:06

1	General Fund	Fund	Voucher	Batch No	GL Date	Amount
	ORACLE AMERICA INC	00001	995883	391633	5/13/2021	3,508.09
	PATTERSON VETERINARY SUPPLY IN	00001	995814	391633	5/13/2021	851.89
	PITNEY BOWES GLOBAL FINANCIAL	00001	995828	391633	5/13/2021	1,223.01
	SOUTHWESTERN PAINTING	00001	995858	391633	5/13/2021	5,530.00
	SOUTHWESTERN PAINTING	00001	995859	391633	5/13/2021	5,780.00
	SOUTHWESTERN PAINTING	00001	995860	391633	5/13/2021	5,432.00
	SUMMIT FOOD SERVICE LLC	00001	995830	391633	5/13/2021	898.02
	SUMMIT FOOD SERVICE LLC	00001	995830	391633	5/13/2021	2,738.51
	SUMMIT FOOD SERVICE LLC	00001	995831	391633	5/13/2021	21,603.85
	TRANE US INC	00001	995854	391633	5/13/2021	5,362.12
	TRI COUNTY HEALTH DEPT	00001	995841	391633	5/13/2021	517.19
	TYGRETT DEBRA R	00001	995832	391633	5/13/2021	325.00
	UNITED SITE SERVICES	00001	995660	391411	5/11/2021	288.93
					Account Total	341,162.84
	Retainages Payable					
	MARK YOUNG CONSTRUCTION INC	00001	995862	391633	5/13/2021	1,466.39-
	MARK YOUNG CONSTRUCTION INC	00001	995864	391633	5/13/2021	3,169.98-
	MARK YOUNG CONSTRUCTION INC	00001	995863	391633	5/13/2021	309.43-
					Account Total	4,945.80-
				D	epartment Total	336,217.04

R5504001	County of Adams					
	Ven	dor Payment Repor	·t			Page - 31
5026	Golf Course- Maintenance	Fund	Voucher	Batch No	GL Date	Amount
	Membership Dues PROFESSIONAL RECREATION MGMT I	00005	995781	391534 De	5/12/2021 Account Total partment Total	400.00 400.00 400.00

County of Adams	County	of Adams
-----------------	--------	----------

5/14/2021 14:03:06

Vendor Payment Report

5021	Golf Course- Pro Shop	Fund	Voucher	Batch No	GL Date	Amount
	Golf Carts					
	PROFESSIONAL RECREATION MGMT I	00005	995781	391534	5/12/2021	649.00
					Account Total	649.00
	Golf Merchandise					
	PROFESSIONAL RECREATION MGMT I	00005	995781	391534	5/12/2021	945.16
	PROFESSIONAL RECREATION MGMT I	00005	995781	391534	5/12/2021	1,668.37
	PROFESSIONAL RECREATION MGMT I	00005	995781	391534	5/12/2021	5,091.15
	PROFESSIONAL RECREATION MGMT I	00005	995781	391534	5/12/2021	818.88
	PROFESSIONAL RECREATION MGMT I	00005	995781	391534	5/12/2021	6,451.43
	PROFESSIONAL RECREATION MGMT I	00005	995781	391534	5/12/2021	2,098.55
	PROFESSIONAL RECREATION MGMT I	00005	995781	391534	5/12/2021	1,042.19
	PROFESSIONAL RECREATION MGMT I	00005	995781	391534	5/12/2021	463.97
					Account Total	18,579.70
	Golf Range Expense					
	PROFESSIONAL RECREATION MGMT I	00005	995781	391534	5/12/2021	2,615.00
					Account Total	2,615.00
	Janitorial Services					
	PROFESSIONAL RECREATION MGMT I	00005	995781	391534	5/12/2021	2,208.90
					Account Total	2,208.90
	Other Professional Serv					
	PROFESSIONAL RECREATION MGMT I	00005	995781	391534	5/12/2021	637.00
					Account Total	637.00
	Security Service					
	PROFESSIONAL RECREATION MGMT I	00005	995781	391534	5/12/2021	647.50
					Account Total	647.50
				E	Department Total	25,337.10

5/14/2021 14:03:06

Vendor Payment Report

31	Head Start Fund	Fund	Voucher	Batch No	GL Date	Amount
	Received not Vouchered Clrg					
	DENVER CHILDREN'S ADVOCACY CTR	00031	995851	391633	5/13/2021	8,524.30
	DFA DAIRY BRANDS CORPORATE LLC	00031	995865	391633	5/13/2021	59.00
	DFA DAIRY BRANDS CORPORATE LLC	00031	995866	391633	5/13/2021	73.75
	DFA DAIRY BRANDS CORPORATE LLC	00031	995867	391633	5/13/2021	29.50
	DFA DAIRY BRANDS CORPORATE LLC	00031	995868	391633	5/13/2021	59.00
	SYSCO DENVER	00031	995843	391633	5/13/2021	165.45
	SYSCO DENVER	00031	995844	391633	5/13/2021	1,616.78
	SYSCO DENVER	00031	995845	391633	5/13/2021	48.62
	SYSCO DENVER	00031	995846	391633	5/13/2021	1,028.46
	SYSCO DENVER	00031	995846	391633	5/13/2021	67.72
					Account Total	11,672.58
				De	partment Total	11,672.58

R5504001	County of Adams						
	Vendor Payment Report						
8613	Insurance - UHC EPO Medical	Fund	Voucher	Batch No	GL Date	Amount	
	Claims						
	UNITED HEALTH CARE INSURANCE C	00019	995779	391533	5/12/2021	383,262.72	
	UNITED HEALTH CARE INSURANCE C	00019	995780	391533	5/12/2021	152,288.43	
					Account Total	535,551.15	
				De	partment Total	535,551.15	

5/14/2021 14:03:06

Vendor Payment Report

19	Insurance Fund	Fund	Voucher	Batch No	GL Date	Amount
	Received not Vouchered Clrg					
	CA SHORT COMPANY	00019	995835	391633	5/13/2021	1,778.00
	CA SHORT COMPANY	00019	995836	391633	5/13/2021	7,538.00
	COLO FRAME & SUSPENSION	00019	995880	391633	5/13/2021	4,103.09
	COLO FRAME & SUSPENSION	00019	995880	391633	5/13/2021	27.00
	FITNESS TECH	00019	995833	391633	5/13/2021	550.00
	NATHAN DUMM & MAYER PC	00019	995815	391633	5/13/2021	10,019.01
	PARENTE LISA	00019	995834	391633	5/13/2021	300.00
					Account Total	24,315.10
				De	partment Total	24,315.10

R5504001		County of Adams				5/14/2021	14:03:06
		Vendor Payment Repor	·t			Page -	36
8611	Insurance- Property/Casualty	Fund	Voucher	Batch No	GL Date	Amount	
	General Liab - Other than Prop						
	ELKUS & SISSON PC AND	00019	995658	391407	5/11/2021	6,0	073.43
	FORENSIC DISCOVERY LLC	00019	995657	391407	5/11/2021	12,2	201.92
					Account Total	18,2	275.35
				De	epartment Total	18,2	275.35

Vendor Payment Report						
27	Open Space Projects Fund	Fund	Voucher	Batch No	GL Date	Amount
	Received not Vouchered Clrg					
	STREAM LANDSCAPE ARCHITECTURE	00027	995847	391633	5/13/2021	1,395.0
	STREAM LANDSCAPE ARCHITECTURE	00027	995848	391633	5/13/2021	3,712.5
	STREAM LANDSCAPE ARCHITECTURE	00027	995852	391633	5/13/2021	4,937.5
	STREAM LANDSCAPE ARCHITECTURE	00027	995853	391633	5/13/2021	7,097.6
					Account Total	17,142.6
				De	partment Total	17,142.6

5/14/2021 14:03:06

R5504001

R5504001	County of Adams								
	Vendor Payment Report								
6202	Open Space Tax- Grants	Fund	Voucher	Batch No	GL Date	Amount			
	Grants to Other Instit								
	BENNETT TOWN OF	00028	995666	391415	5/11/2021	82,800.00			
	BRIGHTON CITY OF	00028	995783	391542	5/12/2021	378,147.36			
	COMMERCE CITY CITY OF	00028	995782	391538	5/12/2021	50,000.00			
					Account Total	510,947.36			
				De	partment Total	510,947.36			

R5504001		County of Adams				5/14/2021	14:03:06
		Vendor Payment Repor	·t			Page -	39
2061	PKS - Weed & Pest	Fund	Voucher	Batch No	GL Date	Amount	
	Other Communications VERIZON WIRELESS	00001	995622	391096 De	5/6/2021 Account Total epartment Total		40.01 40.01 40.01

R5504001		County of Adams				5/14/2021 14:03:06		
	Vendor Payment Report							
5010	PKS- Fair	Fund	Voucher	Batch No	GL Date	Amount		
	Equipment Rental							
	COLO BARRICADE CO	00001	995713	391435	5/11/2021	1,984.50		
	COLO BARRICADE CO	00001	995714	391435	5/11/2021	5,005.00		
					Account Total	6,989.50		
	Regional Park Rentals							
	COSTELLO ROBERT & SHARON	00001	995620	391096	5/6/2021	100.00		
					Account Total	100.00		
	Special Events							
	RACING UNDERGROUND LLC	00001	995789	391548	5/12/2021	500.00		
					Account Total	500.00		
				E	Department Total	7,589.50		

R5504001	County of Adams					
		Vendor Payment Report	t			Page - 41
5012	PKS- Regional Complex	Fund	Voucher	Batch No	GL Date	Amount
	Gas & Electricity					
	XCEL ENERGY	00001	995623	391096	5/6/2021	49.33
					Account Total	49.33
	Other Repair & Maint					
	CINTAS FIRST AID & SAFETY	00001	995619	391096	5/6/2021	110.00
					Account Total	110.00
				E	Department Total	159.33

R5504001		County of Adams				5/14/2021 14:03:06
	Ve	ndor Payment Repor	٠t			Page - 42
5016	PKS- Trail Ranger Patrol	Fund	Voucher	Batch No	GL Date	Amount
	Gas & Electricity					
	XCEL ENERGY	00001	995790	391548	5/12/2021	102.32
	XCEL ENERGY	00001	995791	391548	5/12/2021	76.35
	XCEL ENERGY	00001	995792	391548	5/12/2021	33.57
	XCEL ENERGY	00001	995793	391548	5/12/2021	169.33
	XCEL ENERGY	00001	995794	391548	5/12/2021	26.37
					Account Total	407.94
	Water/Sewer/Sanitation					
	NORTH PECOS WATER & SANITATION	00001	995621	391096	5/6/2021	41.46

 1096
 5/6/2021
 41.46

 Account Total
 41.46

 Department Total
 449.40

Vendor Payment Report

5/14/2021 14:03:06

1089	PLN- Boards & Commissions	Fund	Voucher	Batch No	GL Date	Amount
	Other Professional Serv					
	GRONQUIST, CHRISTOPHER L	00001	995638	391202	5/7/2021	65.00
	HAGGERTY BRIAN	00001	995637	391202	5/7/2021	65.00
	TONSAGER DENNIS	00001	995636	391202	5/7/2021	65.00
	TRELOAR TARA A	00001	995635	391202	5/7/2021	65.00
	WOLFE SANDRA KAY	00001	995634	391202	5/7/2021	65.00
					Account Total	325.00
				De	partment Total	325.00

R5504001

County of Adams

5/14/2021 14:03:06

Vendor Payment Report

3019	PW - Admin/Org	Fund	Voucher	Batch No	GL Date	Amount
	Payments To Cities-Sales Taxes					
	ARVADA CITY OF	00013	995887	391635	5/13/2021	21,113.70
	AURORA CITY OF	00013	995888	391635	5/13/2021	284,959.69
	BENNETT TOWN OF	00013	995889	391635	5/13/2021	11,545.05
	BRIGHTON CITY OF	00013	995890	391635	5/13/2021	166,224.88
	COMMERCE CITY CITY OF	00013	995891	391635	5/13/2021	200,632.80
	FEDERAL HEIGHTS CITY OF	00013	995892	391635	5/13/2021	32,348.80
	NORTHGLENN CITY OF	00013	995893	391635	5/13/2021	101,082.22
	THORNTON CITY OF	00013	995894	391635	5/13/2021	379,302.81
	WESTMINSTER CITY OF	00013	995895	391635	5/13/2021	203,730.05
					Account Total	1,400,940.00
				De	partment Total	1,400,940.00

R5504001		County of Adams				5/14/2021	14:03:06
		Vendor Payment Repor	t			Page -	45
1038	Regional Affairs	Fund	Voucher	Batch No	GL Date	Amount	
	Membership Dues POLITICO LLC	00001	995624	391098 D	5/6/2021 Account Total repartment Total	7,4	55.00 55.00 55.00

R5504001	
K5504001	

Vendor Payment Report

5/14/2021 14:03:06

13	Road & Bridge Fund	Fund	Voucher	Batch No	GL Date	Amount
	Received not Vouchered Clrg					
	ALFRED BENESCH & CO	00013	995855	391633	5/13/2021	12,768.25
	ALLIED RECYCLED AGGREGATES	00013	995885	391633	5/13/2021	16,039.67
	DESIGN WORKSHOP	00013	995819	391633	5/13/2021	3,052.60
	EST INC	00013	995849	391633	5/13/2021	30,732.25
	ICON ENGINEERING INC	00013	995817	391633	5/13/2021	1,234.71
					Account Total	63,827.48
				De	partment Total	63,827.48

R5504001		County of Adams				5/14/2021 14:03:06
Vendor Payment Report						
2004	Sheriff Training	Fund	Voucher	Batch No	GL Date	Amount
	Operating Supplies PRO FORCE LAW ENFORCEMENT	00001	995767	391446	5/11/2021	4,312.55
	FRO FORCE LAW ENFORCEMENT	00001	<i>JJJ</i> 101	571440	Account Total	4,312.55
				De	partment Total	4,312.55

R5504001		County of Adams				5/14/2021 14:03:06
Vendor Payment Report						
2070	SHF - Booking Fee	Fund	Voucher	Batch No	GL Date	Amount
	Operating Supplies COMMUNITY REACH CENTER	00001	995765	391446 De	5/11/2021 Account Total epartment Total	686.45 686.45 686.45

R5504001		County of Adams				5/14/2021	14:03:06
Vendor Payment Report							49
2008	SHF - Training Academy	Fund	Voucher	Batch No	GL Date	Amount	
	Other Communications VERIZON WIRELESS	00001	995769	391446 De	5/11/2021 Account Total partment Total	119	9.04 9.04 9.04

R5504001	001 County of Adams						14:03:06
Vendor Payment Report							50
2011	SHF- Admin Services Division	Fund	Voucher	Batch No	GL Date	Amount	
	Other Communications						
	VERIZON WIRELESS	00001	995769	391446	5/11/2021	1,1	00.31
					Account Total	1,1	00.31
	Public Relations						
	ARTISTIC CUSTOM BADGES AND COI	00001	995745	391442	5/11/2021	2,8	80.00
					Account Total	2,8	80.00
				D	Department Total	3,9	80.31

R5504001		County of Adams				5/14/2021 14:03:06
Vendor Payment Report						
2015	SHF- Civil Section	Fund	Voucher	Batch No	GL Date	Amount
	Other Communications VERIZON WIRELESS	00001	995769	391446	5/11/2021	445.93
				De	Account Total partment Total	<u>445.93</u> <u>445.93</u>

R5504001	4001 County of Adams						
Vendor Payment Report							52
2016	SHF- Detective Division	Fund	Voucher	Batch No	GL Date	Amount	
	Interpreting Services						
	LANGUAGE LINE SERVICES	00001	995766	391446	5/11/2021	268.96	_
					Account Total	268.96	
	Other Communications						
	VERIZON WIRELESS	00001	995769	391446	5/11/2021	40.01	_
					Account Total	40.01	_
				D	Department Total	308.97	:

R5504001	County of Adams						
	Vendor Payment Report						
2071	SHF- Detention Facility	Fund	Voucher	Batch No	GL Date	Amount	
	Interpreting Services						
	LANGUAGE LINE SERVICES	00001	995766	391446	5/11/2021	599.42	
					Account Total	599.42	
	Operating Supplies						
	SUMMIT FOOD SERVICE LLC	00001	995768	391446	5/11/2021	5,969.12	
					Account Total	5,969.12	
	Other Communications						
	VERIZON WIRELESS	00001	995769	391446	5/11/2021	393.20	
					Account Total	393.20	
				D	epartment Total	6,961.74	

R5504001	County of Adams						14:03:06
Vendor Payment Report							
2072	SHF- Justice Center	Fund	Voucher	Batch No	GL Date	Amount	
	Other Communications VERIZON WIRELESS	00001	995769	391446 Dej	5/11/2021 Account Total partment Total		30.89 30.89 30.89

R5504001	County of Adams						14:03:06	
Vendor Payment Report Page								
2010	SHF- MIS Unit	Fund	Voucher	Batch No	GL Date	Amount		
	Other Communications VERIZON WIRELESS	00001	995769	391446 De	5/11/2021 Account Total epartment Total	1	00.75 00.75 00.75	

R5504001	County of Adams						
Vendor Payment Report							
2017	SHF- Patrol Division	Fund	Voucher	Batch No	GL Date	Amount	
	Interpreting Services						
	LANGUAGE LINE SERVICES	00001	995766	391446	5/11/2021	308.32	
					Account Total	308.32	
	Other Communications						
	VERIZON WIRELESS	00001	995769	391446	5/11/2021	563.09	
					Account Total	563.09	
				D	epartment Total	871.41	

R5504001	County of Adams						14:03:06
Vendor Payment Report							57
2018	SHF- Records/Warrants Section	Fund	Voucher	Batch No	GL Date	Amount	
	Other Communications VERIZON WIRELESS	00001	995769	391446 Dej	5/11/2021 Account Total partment Total		40.01 40.01 40.01

R5504001	County of Adams						
Vendor Payment Report							
2005	SHF- TAC Section	Fund	Voucher	Batch No	GL Date	Amount	
	Other Communications						
	VERIZON WIRELESS	00001	995769	391446	5/11/2021	327.76	
					Account Total	327.76	
	Printing External						
	ARTISTIC CUSTOM BADGES AND COI	00001	995745	391442	5/11/2021	3,718.13	
					Account Total	3,718.13	
				E	Department Total	4,045.89	

R5504001	County of Adams						
Vendor Payment Report							59
3701	Stormwater Administration	Fund	Voucher	Batch No	GL Date	Amount	-
	Membership Dues						
	COLO STORMWATER COUNCIL	00007	995540	390815	5/6/2021		500.00
					Account Total	4	500.00
	Other Professional Serv						
	UTILITY NOTIFICATION CENTER OF	00007	995313	390815	5/4/2021	2,	112.00
					Account Total	2,	112.00
				E	Department Total	2,0	512.00

R5504001	County of Adams						14:03:06
Vendor Payment Report Page							
7	Stormwater Utility Fund	Fund	Voucher	Batch No	GL Date	Amount	
	Received not Vouchered Clrg QUANTUM WATER & ENVIRONMENT	00007	995804	391551 D	5/12/2021 Account Total epartment Total	8,02	25.00 25.00 25.00

R5504001		County of Adams				5/14/2021	14:03:06
Vendor Payment Report							
97500	WIOA YOUTH OLDER	Fund	Voucher	Batch No	GL Date	Amount	
	Supp Svcs-Incentives FLORES ESPARANZA	00035	995494	391055 De	5/6/2021 Account Total partment Total		40.00 40.00 40.00

R5504001	County of Adams						14:03:06
Vendor Payment Report							
35	Workforce & Business Center	Fund	Voucher	Batch No	GL Date	Amount	
	Received not Vouchered Clrg COMPUTER SYSTEMS DESIGN	00035	995861	391633 D	5/13/2021 Account Total epartment Total	4,8	00.00 00.00 00.00

County of Adams	5/14/2021	14:03:06
Vendor Payment Report	Page -	63

Grand Total

6,531,786.85



Board of County Commissioners Minutes of Commissioners' Proceedings

Eva J. Henry - District #1 Charles "Chaz" Tedesco - District #2 Emma Pinter - District #3 Steve O'Dorisio - District #4 Lynn Baca - District #5

> Tuesday May 18, 2021 9:30 AM

1. ROLL CALL

Present: 5 - Commissioner Henry, Commissioner Tedesco, Commissioner Pinter, Commissioner O'Dorisio, and Commissioner Baca

2. PLEDGE OF ALLEGIANCE

3. MOTION TO APPROVE AGENDA

A motion was made by Commissioner O'Dorisio, seconded by Commissioner Baca, that this Agenda be approved. The motion carried by the following vote:

Aye: 5 - Commissioner Henry, Commissioner Tedesco, Commissioner Pinter, Commissioner O'Dorisio, and Commissioner Baca

4. AWARDS AND PRESENTATIONS

A. Recognition of May 16-22, 2021 as National Public Works Week

5. PUBLIC COMMENT

- A. Citizen Communication
- **B.** Elected Officials' Communication

6. CONSENT CALENDAR

A motion was made by Commissioner Tedesco, seconded by Commissioner O'Dorisio, that this Consent Calendar be approved. The motion carried by the following vote:

- Aye: 5 Commissioner Henry, Commissioner Tedesco, Commissioner Pinter, Commissioner O'Dorisio, and Commissioner Baca
- A. List of Expenditures Under the Dates of May 3-7, 2021
- **B.** Minutes of the Commissioners' Proceedings from May 11, 2021
- C. Resolution Approving a Memorandum of Understanding between Adams County Workforce Development Board and Adams County Workforce and Business Center for Workforce Innovation and Opportunity Act of 2014 One Stop Operator Services (File approved by ELT)
- D. Resolution Approving Right-of-Way Agreement between Adams County and Sang Soo, LLC for Property Necessary for the York Street Roadway and Drainage Improvements Project from East 78th Avenue to East 88th Avenue (File approved by ELT)
- E. Resolution Correcting Erroneous Tax Abatement Refund for Account Number R0170346 (File approved by ELT)
- F. Resolution Delegating Authority to the Community and Economic Development Department to Administratively Renew Ambulance Licenses (File approved by ELT)
- G. Resolution Approving Amendment One to the Intergovernmental Agreement between Adams County, Colorado, and the Town of Bennett for Animal Management Services (File approved by ELT)
- Resolution Accepting Permanent Drainage Easement from 53 Fed Partners, LLLP, to Adams County for Storm Water Drainage Purposes (File approved by ELT)
- I. Resolution Accpeting Permanent Drainage Easement from 53 Fed Partners, LLLP, to Adams County for Storm Water Drainage Purposes (File approved by ELT)
- J. Resolution Approving Amendment One to the Memorandum of Understanding Regarding Community Corrections Second Distribution Facility Payment Plan by and between Adams County, Colorado, and Intervention Community Corrections Services, Inc.

(File approved by ELT)

- K. Resolution Approving Amendment One to the Memorandum of Understanding Regarding Community Corrections Second Distribution Facility Payment Plan by and between Adams County, Colorado and CoreCivic Inc. (File approved by ELT)
- L. Resolution Appointing Pernell Olson to the Adams County Retirement Board as a BOCC Appointee Representative (File approved by ELT)
- 7. NEW BUSINESS

A. COUNTY MANAGER

 Resolution Approving an Agreement between Adams County and JCOR Mechanical, Inc., for the Detention Facility Modules "C, D, & E" Sanitary Sewer Replacement

(File approved by ELT)

A motion was made by Commissioner Tedesco, seconded by Commissioner Baca, that this New Business be approved. The motion carried by the following vote:

- Aye: 5 Commissioner Henry, Commissioner Tedesco, Commissioner Pinter, Commissioner O'Dorisio, and Commissioner Baca
- 2. Resolution Approving Amendment Seven to the Agreement between Adams County and CareHere Management, PLLC, to Provide Employee Healthcare Services

(File approved by ELT)

A motion was made by Commissioner O'Dorisio, seconded by Commissioner Tedesco, that this New Business be approved. The motion carried by the following vote:

Aye: 5 - Commissioner Henry, Commissioner Tedesco, Commissioner Pinter, Commissioner O'Dorisio, and Commissioner Baca

B. COUNTY ATTORNEY

Motion to Adjourn into Executive Session Pursuant to C.R.S. 24-6-402(4)(b) and (e) for the Purpose of Receiving Legal Advice and Instructing Negotiators Regarding Daves, DIA Noise, and ACCDAN Cases

A motion was made by Commissioner O'Dorisio, seconded by Commissioner Baca, that this Executive Session be approved. The motion carried by the following vote:

Aye: 5 - Commissioner Henry, Commissioner Tedesco, Commissioner Pinter, Commissioner O'Dorisio, and Commissioner Baca

8. ADJOURNMENT

AND SUCH OTHER MATTERS OF PUBLIC BUSINESS WHICH MAY ARISE



PUBLIC HEARING AGENDA ITEM

DATE OF PUBLIC HEARING: May 25, 2021
SUBJECT: Abatements
FROM: Meredith P. Van Horn, Assistant Adams County Attorney;
AGENCY/DEPARTMENT: County Attorney

HEARD AT STUDY SESSION ON: N/A

AUTHORIZATION TO MOVE FORWARD:
YES NO

RECOMMENDED ACTION: That the Board of County Commissioners approves the recommendations of the Assessor's Office for the attached abatement petitions.

BACKGROUND:

The Assessor's Office reviewed the attached abatement petitions concerning tax years 2018, 2019 and 2020 and has agreed to the abated values for the respective accounts. The findings and recommendations of the Assessor's Office are attached hereto for approval and adoption.

AGENCIES, DEPARTMENTS OR OTHER OFFICES INVOLVED:

Adams County Assessor's Office

ATTACHED DOCUMENTS:

Resolution Summary Findings and Recommendations of the Assessor's Office

FISCAL IMPACT:

Please check if there is no fiscal impact \boxtimes . If there is fiscal impact, please fully complete the section below.

Fund:

Cost Center:

	Object Account	Subledger	Amount
Current Budgeted Revenue:			
Additional Revenue not included in Current Budget:			
Total Revenues:			

	Object Account	Subledger	Amount
Current Budgeted Operating Expenditure:			
Add'l Operating Expenditure not included in Current Budget:			
Current Budgeted Capital Expenditure:			
Add'l Capital Expenditure not included in Current Budget:			
Total Expenditures:			

New FTEs requested:	YES	

Future Amendment Needed:	YES	🗌 NO
--------------------------	------------	------

Additional Note:

RESOLUTION APPROVING ABATEMENT PETITIONS AND AUTHORIZING THE REFUND OF TAXES FOR ACCOUNT NUMBERS R018787, R0198657, R0134551, R0114765, R0181749, R0175862, R0179971, R0176519, R0153234, R0157622, R0165630, R0095605, R0191753 AND R0161201

WHEREAS, pursuant to C.R.S. § 39-1-113, the Board of County Commissioners may approve abatement petitions concerning property tax assessment and may refund taxes associated therewith; and,

WHEREAS, the attached petitions for account numbers R018787, R0198657, R0134551, R0114765, R0181749, R0175862, R0179971, R0176519, R0153234, R0157622, R0165630, R0095605, R0191753 and R0161201 have been processed, reviewed and approved by the Adams County Assessor's Office; and,

WHEREAS, information regarding the initial assessed value and the justification for reduction in assessed value and refund of taxes is included for each property in the documentation attached; and,

WHEREAS, it is the recommendation of the Assessor's Office that these petitions be approved and refunds be issued by the Board of County Commissioners; and,

WHEREAS, for account numbers R0181749, R0175862, R0179971, R0176519, R0153234, R0157622, R0165630, R0191753 and R0161201, approval by the Board of County Commissioners shall be forwarded as a recommendation to the Colorado Property Tax Administrator for review and approval as required by C.R.S. §§ 39-1-113(3) and 39-2-116.

NOW, THERFORE, BE IT RESOLVED, by the Board of County Commissioners, County of Adams, State of Colorado, that the abatement petitions for account numbers R018787, R0198657, R0134551, R0095605 and R0114765, are hereby approved.

BE IT FURTHER RESOLVED, by the Board of County Commissioners, County of Adams, State of Colorado, that the resolution approving the petitions for account numbers R0181749, R0175862, R0179971, R0176519, R0153234, R0157622, R0165630, R0191753 and R0161201 be forwarded, for review, to the Colorado Property Tax Administrator to approve the abatement petitions for the Property.

ADAMS COUNTY ASSESSOR'S RECOMMENDATION WORKSHEET BOARD OF COUNTY COMMISSIONERS (BOCC)

	Account No :					72306106028			
-	tition Year :			Petition Filed Date :	Ma	rch 31, 2021			
Owner Entity : H AND A STORAGE LLC									
			050 W 41st Ave Unit 20)2					
	Owner City :			State :	со				
Propert	<u>y Location :</u>	15	150 E 119th Place - Con		0				
ТҮРЕ	OCC CODE		PETITIONER'S REQUE			ASSESSOR'S ASSIG		ORIGINAL T	AX WARRANT
	0000000		Actual Value	Assessed Value		Actual Value	Assessed Value		
REAL	252	L:			L:	\$1,136,048	\$329,450		29.00%
		1:			1:	\$7,568,039	\$2,194,730		167.725
	OTALS :		\$1,470,000	\$426,300		\$8,704,087	\$2,524,180	Original Tax	\$423,368
Petition	er's Stateme	nt :	,						
Property	is overvalue	ed a	nd characteristics are in	ncorrect.					
	r's Report								
Situat	ion :								
Property	is new and	cha	aracteristics are incorre	ct.					
Action	n:								
			ARS TO BE OVER VALUED - FIRST OF						
			R, A REVIEW OF RENT AT THIS TIMI						
			PERATION. AS A RESULT RAN A 3 ALSO DISCUSSED SELF-STORAGE M						
			THE MORE RURAL AREAS. AS A RI						
			T ON VALUE FROM THE MODEL. A						
CREATES SIG	NIFICANT DOWNW	VARD	PRESSURE ON VALUE USING THE E	TR METHOD.					
Recon	nmendation	:							
Upon further review, a reduction in value appears warranted.									
opon further review, a readerior in value appears warrancea.									
ASSESSOR'S RECOMMENDED ADJUSTMENT									
			ASSESSOR'S ASSIG	SNED VALUE	1	RECOMMENDE	DVALUE	REVISED TAX	WARRANT
TYPE	OCC CODE		Actual Value	Assessed Value		Actual Value		Tax Refund	
		L:	\$1,136,048	\$329,450	1.	\$1,136,048	Assessed Value \$329,450	Tax Keruno	\$262,855.26
REAL	252	1:	\$1,136,048 \$7,568,039	\$2,194,730	1:	\$1,136,048 \$2,163,952	\$627,550	Revised Tax	
т/	DTALS :	1.			1.			neviseu Id	
	JIALS.		\$8,704,087	\$2,524,180		\$3,300,000	\$957,000		\$160,512.83

Shannon Wheeler	May 3, 2021
Appraiser	Date

Ken Musso

Assessor



Assessor's Office 4430 South Adams County Parkway 2nd Floor, Suite C2100 Brighton, CO 80601-8201 Phone 720-523-6038 Fax 720-523-6037 www.adcogov.org

BOARD OF COUNTY COMMISSIONERS

STIPULATION (As to Tax Year(s) 2020 Actual Value(s))

- 1. The property subject to this Stipulation is: Schedule No. (S): R0191753 Parcel N0.(S) 0172306106028
- 2. The subject property is classified as a Commercial property.
- 3. The County Assessor originally assigned the following actual value to the subject property for tax year(s) 2020

Land	\$1,136,048
Improvements	\$7,568,039
Total	\$8,704,087

4. The Adams County Assessor has reviewed this file and agrees to make the following adjustment to the valuation for the subject property for tax year(s) <u>2020</u>:

Land	
Improvements	
Total	

\$1,136,048 \$2,163,952 \$3,300,000

5. By entering into this agreement, the Petitioner understands that they are giving up rights to further appeal of the value of this property for tax year(s) 2020

DATED this: May 3, 2021

1

1

indrus s Representative

HAND A Storage LLC

Shannon Digitaly lighted by Shannon C. Wheeler ON Can Shannon C. Wheeler ON Can Shannon C. Wheeler ON Can Shannon C. Wheeler or Assessor's Office Adams County Assessor's Office

County: ADAMS		D	ate Received		
A MARKET THREE IN THE			lse Assessor's or Comm	issioners' Date Stamp)	-
Section I: Petitioner, please	complete Section	I only.			
Date: March 29, 2021					
	'ear			MAR	3 1 2020
Petitioner's Name:	AND A STO	RAGE LLC			LULU
Petitioner's Mailing Address; 10	0050 W 41ST AVE S	TE 202	a faire a	ADAMS COL	E OF THE
WHEAT RIDGE		COLORADO	80033	ADAMS CUL	INTY ASSESSO
City or Town	-	State	Zip Code		7
SCHEDULE OR PARCEL NUMBE 0172308106028		RTY ADDRESS OR LEGA		PROPERTY	57
R0191753	= =				2
Petitioner requests an abateme above property for the property the taxes have been levied erro clerical error, or overvaluation.	tax year 2020 pheously or illegally Attach additional s	are incorrect for the , whether due to erroned theets if necessary.)	following reasons:	(Briefly describe w	ne hy
See attached d	locumentation	1.			
	4 4	70 000 10/0	10000		
Petitioner's estimate of value	1,4,	70,269 12/3	1/2020		
· · · · · · · · · · · · · · · · · · ·	Ψ	Value Year			
I declare, under penalty of perju or statements, has been prepar	iry in the second de	anna that this patition t			
	red or examined by	me, and to the best of r	ogether with any ac ny knowledge, infor	companying exhibit mation, and belief, i	S S
	red or examined by	me, and to the best of r	ny knowledge, infor umber (.303)	mation, and belief, i 232 - 132 -	s 7
	red or examined by	me, and to the best of r	ny knowledge, infor umber (.303)	mation, and belief, i 232 - 132 -	s 7
true, correct, and complete.	red or examined by	me, and to the best of r Daytime Phone Nu Email <u>andr</u>	ny knowledge, infor umber <u>(303)</u> ws. kevin (mation, and belief, i	s 7
true, correct, and complete.	red or examined by	Daytime Phone Nu Email Daytime Phone Nu	ny knowledge, infor umber <u>(303)</u> ws. kevin (mation, and belief, i 232 - 132 -	s 7
true, correct, and complete.	red or examined by	me, and to the best of r Daytime Phone Nu Email_ <u>andr</u> Daytime Phone Nu Email	ny knowledge, infor umber <u>(303)</u> ws. kevin (mation, and belief, i 232 - 132 -	s 7
true, correct, and complete. Petitioner's Signature By Agent's Signature* *Letter of agency must be attached w	vhen petition is subm	me, and to the best of r Daytime Phone Nu Email <u>and r</u> Daytime Phone Nu Email <u></u> Itted by an agent.	ny knowledge, infor umber <u>(303)</u> umber <u>(</u>)	mation, and belief, i 232 - 132 ⁻ Dgmail.com	s Z
true, correct, and complete.	when petition is subm , pursuant to § 39-10-11 nent of taxes in whole o	me, and to the best of r Daytime Phone Nu Email Daytime Phone Nu Email Itted by an agent. Itted by an agent. Ittel Property 'r in part, the Petitioner may ag	ny knowledge, infor umber (<u>303)</u> umber (<u>)</u> Tax Administrator, pursu	mation, and belief, i	s Z m
true, correct, and complete. Petitioner's Signature By Agent's Signature* *Letter of agency must be attached v If the Board of County Commissioners, denies the petition for refund or abatem to the provisions of § 39-2-125, C.R.S.,	when petition is subm , pursuant to § 39-10-11 nent of taxes in whole o , within thirty days of the Assessor's	me, and to the best of r Daytime Phone Nu Email Daytime Phone Nu Email Itted by an agent. Itted by an agent. Ittel (1), C.R.S., or the Property r in part, the Petitioner may ag e entry of any such decision, § Recommendation	ny knowledge, infor umber (<u>303)</u> umber (<u>)</u> Tax Administrator, pursu	mation, and belief, i	s Z m
true, correct, and complete. Petitioner's Signature By	when petition is subm pursuant to § 39-10-11 nent of taxes in whole o within thirty days of the Assessor's (For Asse	me, and to the best of r Daytime Phone Nu Email	ny knowledge, infor umber (<u>303)</u> umber (<u>)</u> Tax Administrator, pursu	mation, and belief, i	s Z m
true, correct, and complete. Petitioner's Signature By	when petition is subm pursuant to § 39-10-11 nent of taxes in whole o , within thirty days of the Assessor's (For Asse fax Year	The me, and to the best of r Daytime Phone Nu Email Daytime Phone Nu Email Itted by an agent. It(1), C.R.S., or the Property r in part, the Petitioner may ag e entry of any such decision, § Recommendation essor's Use Only)	ny knowledge, infor umber (<u>303)</u> umber (<u>)</u> Tax Administrator, pursu	mation, and belief, i	s Z m
true, correct, and complete. Petitioner's Signature By	when petition is subm pursuant to § 39-10-11 nent of taxes in whole o within thirty days of the Assessor's (For Asse	me, and to the best of r Daytime Phone Nu Email Daytime Phone Nu Email Itted by an agent. Itted by an agent. Itted the Petitioner may ag e entry of any such decision, § Recommendation	ny knowledge, infor umber (<u>303)</u> umber (<u>)</u> Tax Administrator, pursu	mation, and belief, i	s Z m
true, correct, and complete. Petitioner's Signature By	when petition is subm pursuant to § 39-10-11 nent of taxes in whole o , within thirty days of the Assessor's (For Asse fax Year	The me, and to the best of r Daytime Phone Nu Email Daytime Phone Nu Email Itted by an agent. It(1), C.R.S., or the Property r in part, the Petitioner may ag e entry of any such decision, § Recommendation essor's Use Only)	ny knowledge, infor umber (<u>303)</u> umber (<u>)</u> Tax Administrator, pursu	mation, and belief, i	s Z m
true, correct, and complete. Petitioner's Signature By	when petition is subm pursuant to § 39-10-11 nent of taxes in whole o , within thirty days of the Assessor's (For Asse fax Year	The me, and to the best of r Daytime Phone Nu Email Daytime Phone Nu Email Itted by an agent. It(1), C.R.S., or the Property r in part, the Petitioner may ag e entry of any such decision, § Recommendation essor's Use Only)	ny knowledge, infor umber (<u>303)</u> umber (<u>)</u> Tax Administrator, pursu	mation, and belief, i	s Z m
true, correct, and complete. Petitioner's Signature By Agent's Signature* *Letter of agency must be attached v If the Board of County Commissioners, denies the petition for refund or abatem to the provisions of § 39-2-125, C.R.S., Section II: T Actual Original	when petition is subm pursuant to § 39-10-11 nent of taxes in whole o , within thirty days of the Assessor's (For Asse fax Year	The me, and to the best of r Daytime Phone Nu Email Daytime Phone Nu Email Itted by an agent. It(1), C.R.S., or the Property r in part, the Petitioner may ag e entry of any such decision, § Recommendation essor's Use Only)	ny knowledge, infor umber (<u>303)</u> umber (<u>)</u> Tax Administrator, pursu	mation, and belief, i	s Z m
true, correct, and complete. Petitioner's Signature ByAgent's Signature* *Letter of agency must be attached v If the Board of County Commissioners, denies the petition for refund or abatem to the provisions of § 39-2-125, C.R.S., Section II: T	when petition is subm , pursuant to § 39-10-11 nent of taxes in whole o , within thirty days of the Assessor's (For Asse fax Year	Tax	ny knowledge, infor umber (<u>303)</u> umber (<u>)</u> Tax Administrator, pursu	mation, and belief, i	s Z m
true, correct, and complete. Petitioner's Signature ByAgent's Signature* *Letter of agency must be attached v If the Board of County Commissioners, denies the petition for refund or abatem to the provisions of § 39-2-125, C.R.S., Section II: Corrected	when petition is subm , pursuant to § 39-10-11 nent of taxes in whole o , within thirty days of the Assessor's (For Asse fax Year	Tax	ny knowledge, infor umber (<u>303)</u> umber (<u>)</u> Tax Administrator, pursu	mation, and belief, i	s Z m
true, correct, and complete. Petitioner's Signature ByAgent's Signature* *Letter of agency must be attached v If the Board of County Commissioners, denies the petition for refund or abatem to the provisions of § 39-2-125, C.R.S., Section II: Corrected Abate/Refund Abate/Refund Assessor recommends ap If the request for abatement is based u	when petition is subm pursuant to § 39-10-11 hent of taxes in whole o , within thirty days of the Assessor's (For Asse fax Year Assessed proval as outlined pon the grounds of ove	Tax Trajuation, no abatement or reference of a postement	ny knowledge, infor umber (<u>303)</u> umber (<u>)</u> Imber (<u>)</u> Tax Administrator, pursu opeal to the Board of Ast 39-10-114.5(1), C.R.S.	mation, and belief, i	s Z m
true, correct, and complete. Petitioner's Signature ByAgent's Signature* *Letter of agency must be attached v If the Board of County Commissioners, denies the petition for refund or abatem to the provisions of § 39-2-125, C.R.S., Section II: Corrected Corrected Abate/Refund Assessor recommends ap	when petition is subm pursuant to § 39-10-11 nent of taxes in whole o , within thirty days of the Assessor's (For Asse fax Year	Tax Trajuation, no abatement or reference of a postement	ny knowledge, infor umber (<u>303</u>) <u>2</u> <u>2</u> <u>2</u> <u>2</u> <u>2</u> <u>3</u> <u>3</u> <u>3</u> <u>3</u> <u>3</u> <u>3</u> <u>3</u> <u>3</u> <u>3</u> <u>3</u>	mation, and belief, i	s Z m
true, correct, and complete. Petitioner's Signature ByAgent's Signature* *Letter of agency must be attached v If the Board of County Commissioners, denies the petition for refund or abatem to the provisions of § 39-2-125, C.R.S., Section II: Corrected Corrected Abate/Refund Corrected Abate/Refund Graphasessor recommends ap If the request for abatement is based u protest to such valuation has been filed Tax year: Protest? ☐ No	when petition is subm pursuant to § 39-10-1 nent of taxes in whole o , within thirty days of the Assessor's (For Ass (For Ass (For Ass (For Ass) (For Ass) (Tax	ny knowledge, infor umber (<u>303</u>) <u>2</u> <u>2</u> <u>2</u> <u>2</u> <u>2</u> <u>3</u> <u>3</u> <u>3</u> <u>3</u> <u>3</u> <u>3</u> <u>3</u> <u>3</u> <u>3</u> <u>3</u>	mation, and belief, i	s Z m
true, correct, and complete. Petitioner's Signature ByAgent's Signature* *Letter of agency must be attached v If the Board of County Commissioners, denies the petition for refund or abatem to the provisions of § 39-2-125, C.R.S., Section II: Corrected Corrected Abate/Refund Corrected Intervention and the provision of a statement is based u protest to such valuation has been filed	when petition is subm pursuant to § 39-10-1 nent of taxes in whole o , within thirty days of the Assessor's (For Ass (For Ass (For Ass (For Ass) (For Ass) (Tax	ny knowledge, infor umber (<u>303</u>) <u>2</u> <u>2</u> <u>2</u> <u>2</u> <u>2</u> <u>3</u> <u>3</u> <u>3</u> <u>3</u> <u>3</u> <u>3</u> <u>3</u> <u>3</u> <u>3</u> <u>3</u>	mation, and belief, i	s Z m
true, correct, and complete. Petitioner's Signature ByAgent's Signature* *Letter of agency must be attached v If the Board of County Commissioners, denies the petition for refund or abatem to the provisions of § 39-2-125, C.R.S., Section II: Corrected Corrected Abate/Refund Corrected Abate/Refund Graphasessor recommends ap If the request for abatement is based u protest to such valuation has been filed Tax year: Protest? ☐ No	when petition is subm pursuant to § 39-10-1 nent of taxes in whole o , within thirty days of the Assessor's (For Ass (For Ass (For Ass (For Ass) (For Ass) (Tax	ny knowledge, infor umber (<u>303</u>) <u>2</u> <u>2</u> <u>2</u> <u>2</u> <u>2</u> <u>3</u> <u>3</u> <u>3</u> <u>3</u> <u>3</u> <u>3</u> <u>3</u> <u>3</u> <u>3</u> <u>3</u>	mation, and belief, i	s Z m

.

FOR ASSESSORS AND COUNTY COMMISSIONERS USE ONLY (Section III or Section IV must be completed)

Section III:	written i	Autual Agreem	or abatements up	
abatement or r	ons for abateme efund in an am	ent or refund and to	County au o settle by writte less per tract, j	horize the Assessor by Resolution No. on mutual agreement any such petition for barcel, or lot of land or per schedule of personal
				nd tax abatement/refund of:
		Tax Year		
	Actual	Assessed	Tax	
Original _				
Corrected		<u></u>		
Abate/Refund				
		nclude accrued interest y Treasurer for full pay		es associated with late and/or delinquent tax payments, if
Petitioner's Signa	ature		Date	
Assessor's or De	puty Assessor's S	ignature	Date	
WHEREAS, the	ed if Section III do e County Comm neeting held on	nissioners of	, at which me	County, State of Colorado, at a duly and lawfully eting there were present the following members:
WHEREAS, the called regular r	e County Comm neeting held on	nissioners of/ // Month Day Yea	, at which me	eting there were present the following members:
WHEREAS, the called regular r	e County Comm neeting held on uch meeting an	nissioners of/ // Month Day Yea	, at which me ^{ar} be present ha	eting there were present the following members:
WHEREAS, the called regular r with notice of s of said County	e County Comm neeting held on uch meeting an and Assessor _	hissioners of Month Day Yea	, at which me ar be present ha Name	
WHEREAS, the called regular r with notice of s of said County Petitioner County Commi NOW BE IT RE	e County Comm neeting held on uch meeting an and Assessor _ Nan ssioners have of ESOLVED that t	hissioners of/ Month Day Yea d an opportunity to he arefully considered he Board (agrees	, at which me ar be present ha <u>Name</u> (being pre d the within pet does not agr	ving been given to the Petitioner and the Assessor (being presentnot present) and
WHEREAS, the called regular r with notice of s of said County Petitioner County Commi NOW BE IT RE and that the pe	e County Comm neeting held on uch meeting an and Assessor _ Nan ssioners have of ESOLVED that t	hissioners of/ Month Day Yea d an opportunity to he arefully considered he Board (agrees	, at which me ar be present ha <u>(being pre</u> d the within pet does not agr partdenied)	ving been given to the Petitioner and the Assessor (being presentnot present) and sentnot present), and WHEREAS, the said tion, and are fully advised in relation thereto, see) with the recommendation of the Assessor,
WHEREAS, the called regular r with notice of s of said County Petitioner County Commi NOW BE IT RE and that the pe	e County Comm neeting held on uch meeting an and Assessor _ Nam ssioners have of ESOLVED that t tition be <i>(appro</i>	hissioners of/ Month Day Yea d an opportunity to he Board (agrees- ivedapproved in	, at which me ar be present ha <u>Name</u> (being pre d the within pet does not agr partdenied) 	ving been given to the Petitioner and the Assessor (being presentnot present) and sentnot present), and WHEREAS, the said tion, and are fully advised in relation thereto, see) with the recommendation of the Assessor, with an abatement/refund as follows:
WHEREAS, the called regular r with notice of s of said County Petitioner County Commi NOW BE IT RE and that the pe Year As I, in and for the a	e County Comm neeting held on uch meeting an and Assessor	hissioners of Month Day Yea d an opportunity to he Board (agrees- ivedapproved in Taxes Abate/Refur County	, at which me ar be present ha <u>Name</u> (being pre d the within pet does not agr the partdenied) d Chair Clerk and Ex-C certify that the	ving been given to the Petitioner and the Assessor (being presentnot present) and sentnot present), and WHEREAS, the said tion, and are fully advised in relation thereto, bee with the recommendation of the Assessor, with an abatement/refund as follows:
WHEREAS, the called regular r with notice of s of said County Petitioner County Commi NOW BE IT RE and that the pe Year As I, Year As I, In and for the a record of the pu	e County Comm neeting held on uch meeting an and Assessor _ Ssioners have of ESOLVED that to tition be (appro ssessed Value forementioned of roceedings of the VHEREOF, I ha	hissioners of Month Day Yea d an opportunity to arefully considered he Board (agrees- wedapproved in Taxes Abate/Refur County county, do hereby the Board of County	, at which me , at which me , be present ha , being pre d the within pet does not agr partdenied) chair Clerk and Ex-C certify that the / Commissioned	ving been given to the Petitioner and the Assessor (being presentnot present) and sentnot present), and WHEREAS, the said tion, and are fully advised in relation thereto, bee with the recommendation of the Assessor, with an abatement/refund as follows:
WHEREAS, the called regular r with notice of s of said County Petitioner County Commi NOW BE IT RE and that the pe Year As I, Year As I, In and for the a record of the pu	e County Comm neeting held on uch meeting an and Assessor	hissioners of Month Day Yea d an opportunity to arefully considered he Board (agrees- wedapproved in Taxes Abate/Refur County county, do hereby the Board of County	, at which me , at which me , be present ha , being pre d the within pet does not agr partdenied) chair Clerk and Ex-C certify that the / Commissioned	ving been given to the Petitioner and the Assessor (being presentnot present) and sentnot present), and WHEREAS, the said tion, and are fully advised in relation thereto, see) with the recommendation of the Assessor, with an abatement/refund as follows:
WHEREAS, the called regular r	e County Comm neeting held on uch meeting an and Assessor _ ssioners have of ESOLVED that to tition be (appro ssessed Value forementioned of roceedings of the VHEREOF, I ha day of	hissioners of Month Day Yea d an opportunity to tarefully considered he Board (agrees- ivedapproved in Taxes Abate/Refur County to county, do hereby le Board of County ve hereunto set m 	, at which me ar be present ha <u>Name</u> (being pre d the within pet does not agr the artdenied) chair Clerk and Ex-C certify that the Commissioner y hand and affi	ving been given to the Petitioner and the Assessor (being presentnot present) and sentnot present), and WHEREAS, the said tion, and are fully advised in relation thereto, see) with the recommendation of the Assessor, with an abatement/refund as follows:
WHEREAS, the called regular r	e County Comm neeting held on uch meeting an and Assessor _ ssioners have of ESOLVED that to tition be (appro ssessed Value forementioned of roceedings of the VHEREOF, I ha day of	hissioners of Month Day Yea d an opportunity to he Board (agrees- wedapproved in Taxes Abate/Refur County to county, do hereby le Board of County ve hereunto set m Month 00 per schedule, per y Action of the	, at which me ar be present ha <u>Name</u> (being pre d the within pet does not agr (being petdoes not agr (bei	A county Clerk's or Deputy County Clerk's Signature ited in duplicate to the Property Tax Administrator for review. X Administrator

15-DPT-AR No. 920-66/15

Ken Musso Assessor



BOARD OF COUNTY COMMISSIONERS

STIPULATION (As to Tax Year(s) <u>2019/2020</u> Actual Value(s))

- 1.The property subject to this Stipulation is:
Schedule No. (S): R0181749Parcel N0.(S)0171910401023
- 2. The subject property is classified as a <u>Commercial</u> property.
- 3. The County Assessor originally assigned the following actual value to the subject property for tax year(s) <u>2019/2020</u>:

Land	\$1,790,303
Improvements	\$2,101,725
Total	\$3,892,028

4. The Adams County Assessor has reviewed this file and agrees to make the following adjustment to the valuation for the subject property for tax year(s) <u>2019/2020</u>:

Land	\$1,790,303
Improvements	\$1,549,537
Total	\$3,339,840

5. By entering into this agreement, the Petitioner understands that they are giving up rights to further appeal of the value of this property for tax year(s) = 2019/2020.

DATED this: April 20, 2021

Petitioner's Representative Michelle Bush Silverstein & Pomerantz LLP



Assessor Representative Adams County Assessor's Office

ADAMS COUNTY ASSESSOR'S RECOMMENDATION WORKSHEET BOARD OF COUNTY COMMISSIONERS (BOCC)

А	ccount No :	R0181749	Parcel No :	0171910401023		
	tition Year :			February 26, 2021		
		WAL MART REAL ESTATE	BUSINESS TRUST			
Owne	er Address :	2001 SE 10th Street				
C	Owner City :	Bentonville	State :	AR		
Propert	y Location :	10755 Washington Street				
TYPE	OCC CODE	PETITIONER'S REQUE	STED VALUES	ASSESSOR'S ASSIG	NED VALUES	ORIGINAL TAX WARRANT
TIPE	OCC CODE	Actual Value	Assessed Value	Actual Value	Assessed Value	ORIGINAL TAX WARRANT
REAL	446	L:		L: \$1,790,303	+	A. Ratio 29.00%
		l:		l: \$2,101,725	\$609,500	
	DTALS :	N/A	\$0	\$3,892,028	\$1,128,690	Original Tax \$144,203
Petition	er's Stateme	ent :				
Property	is overvalue	ed when appropriate consi	deration is made t	to the three approache	s to value.	
Assessor	's Report					
Situat						
Walmart	netitioner h	pelieves values are erroned				
vvaimart			/u3.			
Action	n :					
Reviewed income approaches for portfolio of Walmart properties. Believe that an amendment to value is warranted based on						
bringing consistency (equalization) across the portfolio.						
Recon	nmendation	•				
				4		
Upo	n further rev	view, a reduction in value a	appears warranted	1.		
				MENDED ADJUSTMENT		
TYPE	OCC CODE	ASSESSOR'S ASSIC	SNED VALUE	RECOMMENDE	D VALUE	REVISED TAX WARRANT
TIFE	OCC CODE	Actual Value	Assessed Value	Actual Value	Assessed Value	Tax Refund
	446	L: \$1,790,303	\$519,190	L: \$1,790,303	\$519,190	\$20,458.37
REAL	446	1: \$2,101,725	\$609,500	l: \$1,549,537	\$449,370	Revised Tax
TC	OTALS :	\$3,892,028	\$1,128,690	\$3,339,840	\$968,560	\$123,744.19
p			., .,.,.		,	

Shannon Wheeler - Commercial Supervisor	April 20, 2021
Appraiser	Date

PETITION FOR ABATEMENT OR REFUND OF TAXES

County: Adams

Date Received	
(Use Assessor's or	Commissioners' Date Stamp)

Section I: Petitioner, p	please complet	e Section I only.		
Date: February 26, 2	2021			
Month Day	,			
		Estate Business Trus		
Petitioner's Mailing Addr	ress: <u>c/o</u> Prope	rty Tax Department, PO B	ox 8050 MS 0555	
Bentonville		AR	72712-8050	
City or To	own	State	Zip Code	
SCHEDULE OR PARCEL NUMBER(S) Sch. R0181749 / Parcel 0171910401023			PROPERTY ADDRESS OR LEGAL DESCRIPTION OF PROPERTY 10755 Washington St, Northglenn, CO 80233	

Petitioner requests an abatement or refund of the appropriate taxes and states that the taxes assessed against the above property for property tax year(s) $\frac{2019}{2019}$ and $\frac{2020}{2020}$ are incorrect for the following reasons: (Briefly describe why the taxes have been levied erroneously or illegally, whether due to erroneous valuation, irregularity in levying, clerical error or overvaluation. Attach additional sheets if necessary.)

The actual value established for tax years 2019 and 2020 is above the value that would be established upon consideration of comparable sales and properly calculated cost and income approaches.

Petitioner's estimate of value:	\$ 3,339,840	(2019 _{)a}	_{nd \$} 3,339,840	(2020)
	Value	Year	Value	Year

I declare, under penalty of perjury in the second degree, that this petition, together with any accompanying exhibits or statements, has been prepared or examined by me, and to the best of my knowledge, information and belief, is true, correct, and complete.

Email

Petitioner's Signature Bv

Daytime Phone Number (303) 991-3659

)

Agent's Signature* Printed Name: Michelle Bush

Email mbush@sptaxlaw.com

Daytime Phone Number (

*Letter of agency must be attached when petition is submitted by an agent.

If the Board of County Commissioners, pursuant to § 39-10-114(1), C.R.S., or the Property Tax Administrator, pursuant to § 39-2-116, C.R.S., denies the petition for refund or abatement of taxes in whole or in part, the Petitioner may appeal to the Board of Assessment Appeals pursuant to the provisions of § 39-2-125, C.R.S., within thirty days of the entry of any such decision, § 39-10-114.5(1), C.R.S.

Section II:	Section II: Assessor's Recommendation (For Assessor's Use Only)					
	1	Fax Year		Тах	Year	
	Actual	Assessed	Tax	Actual	Assessed	Tax
Original						
Corrected						
Abate/Refund						
Assessor	recommends a	approval as ou	tlined above.			
			of overvaluation, no ab Determination has bee			
Tax year:	Protest?	🗌 No	☐ Yes (If a prot	est was filed, please a	attach a copy of the N	IOD.)
Tax year:	Protest?	🗌 No	☐ Yes (If a prot	est was filed, please a	attach a copy of the N	IOD.)
Assessor recommends denial for the following reason(s):						
Assessor's or Deputy Assessor's Signature						

FOR ASSESSORS AN COUN Y COMMISSIONERS USE ONLY (Sectio`III o'Sectio`F`´st°e co``eted" `) ery pet`t`´5 abatement refund 5led pursuant t 6 39-10-114, 2, `,(, shall be acted upon pursuant t the ")`s`ons 5 t+`s secti ~ by the ^ ard 52 unty 2 mm`ss` ners the Assess r, as appro"`ate, 4 t+~ s*#m nt+s 5the date 55ing suc+ pet`t`n, 6 39-1-113(1.7), 2, ~,(,

Section III# Written Mutual A& eement of Assessor and Petitioner (On) for %°atements ~~ to *+,-,,,"
he Comm'ss' ners 5999999999999999999999999999999999999
. e A $_{_{\rm c}}$ essor and Petitio ̆ er mutual y agree to the / %ues and ta0 abatement/refund of:
T%0 Year 222222222
Actu% A sessed T%
O`i&i`% 2222222222222222 22222222222222 222222
Corrected 2222222222222 _2 22222222222222
A° ate/Refuč !
Note<, +e t tal ta# amount does "ot "" °lude a° °ued interest, penaltes, and 5ees ass ° ated 4 t+ late and/ del nquent tax " ayments, 5 appl " able. ! lease ° " tact the 2 unty, reasurer 5 full payment "5 rmat" ",
999999999999999999999999999999999999999
Petitio`e`3, Si&`%t´´`e %te
99999999999999999999999999999999999999
Sectio i # Decision of the County Commissioners
(M [°] , t be com [°] ete! i' Section III doe, not ap [°])"
W>EREAS, the County 2 mmiss ners 5999999999999999999 2 unty, State o52 lo ado, at a duly and la45ully
°alled regular meeting held "9 9999"99999"9999_, at 4+" h meet "g there were p esent the foll 4 ng members<
M ″t+ \$ay Yea 999999999999999999999999999999999999
99999999999999999999999999999999999999
5 said County and Assess 99999999999999999999999999999999
Petiti ner 99999999999999999999999999999999999
County 2 ommissioners ha) e [°] arefully [°] onsidered the with [·] petition, and are fully advised [°] elation thereto, 1%W [°] [®] ₀ [°] (% AB [*]) that the Board (<i>agreesdoes not agree</i>) 4 t+ the re [°] mmendatio [°] 5the Assess , and that the petiti [°] be (<i>approvedapproved in partdenied</i>) with an abatement/refund as 5oll 4 s<
999999 9999999999999999999999999999999
99999999999999999999999999999999999999
I, <u>999999999999999999999999999999999999</u>
in and f the af ementio" ed c u" ty, do hereby °e t 5y that the above and f e0 "0 der 's truly ° " ed 5 m the e° d 5the pr °eedings 5the Board o52 u" ty 2 mmiss ners,
IN WITNESS W5 EREOF- @ave hereunto set my ha d and af5#ed the seal 5 sad Cou ty
this 999999999_day \$999999999999999999999999999999999999
M ″t+ Yea 999999999999999999999999999999999999
1 te< Abatements greater than \$10,000 per schedule, per year, must be submitted ~ duplio ate t the ! perty, a# Admir strat 5 review,
Sectio ~# Action of the Propert) Tax A! ministrator
(Fo° % % 4e' e' ts &'eater t. % *+,- ,,,"
, he actio 5the ard 52 unty 2 mmiss ners, elative t this petit ", is +ereby
☐ Appr) ed ☐ Ap") ed `´´ pa t ;999 9999999999999999

9999999999999999999999999999999999999	9999999999999999999999999999999	9999999999
Se° eta yB (`0 ″ atu e	! operty Ta# Adm strat Ds ([.] gnature	\$ ate

15-DP, -A 1, 920-66/17

Ken Musso Assessor



BOARD OF COUNTY COMMISSIONERS

STIPULATION (As to Tax Year(s) <u>2019/2020</u> Actual Value(s))

- 1.The property subject to this Stipulation is:
Schedule No. (S): R0181749Parcel N0.(S)0171910401023
- 2. The subject property is classified as a <u>Commercial</u> property.
- 3. The County Assessor originally assigned the following actual value to the subject property for tax year(s) <u>2019/2020</u>:

Land	\$1,790,303
Improvements	\$2,101,725
Total	\$3,892,028

4. The Adams County Assessor has reviewed this file and agrees to make the following adjustment to the valuation for the subject property for tax year(s) <u>2019/2020</u>:

Land	\$1,790,303
Improvements	\$1,549,537
Total	\$3,339,840

5. By entering into this agreement, the Petitioner understands that they are giving up rights to further appeal of the value of this property for tax year(s) = 2019/2020.

DATED this: April 20, 2021

Petitioner's Representative Michelle Bush Silverstein & Pomerantz LLP



Assessor Representative Adams County Assessor's Office

ADAMS COUNTY ASSESSOR'S RECOMMENDATION WORKSHEET BOARD OF COUNTY COMMISSIONERS (BOCC)

	ccount No :			0171910401023		
	tition Year :			February 26, 2021		
	Owner Entity : WAL MART REAL ESTATE BUSINESS TRUST					
		2001 SE 10th Street				
C	Wner City :	Bentonville	State :	AR		
Propert	y Location :	10755 Washington Street				
TYPE	OCC CODE	PETITIONER'S REQUE	STED VALUES	ASSESSOR'S ASSIG	NED VALUES	ORIGINAL TAX WARRAN
TTPE	OCC CODE	Actual Value	Assessed Value	Actual Value	Assessed Value	ORIGINAL TAX WARRAN
REAL	446	L:		L: \$1,790,303	\$519,190	A. Ratio 29.009
		1:		l: \$2,101,725	\$609,500	
	DTALS :	N/A	\$0	\$3,892,028	\$1,128,690	Original Tax \$144,299
Petition	er's Stateme	nt :				·
Property	is overvalue	ed when appropriate consi	deration is made t	to the three approache	s to value.	
lioperty	15 6 7 61 7 61 6					
Assessor	's Report					
Situat						
Walmart	notitionark	pelieves values are erroned				
vvaimari	. petitioner i	believes values are enoned	Jus.			
Action :						
Reviewed income approaches for portfolio of Walmart properties. Believe that an amendment to value is warranted based on						
bringing consistency (equalization) across the portfolio.						
	nmendation					
Upo	n further rev	view, a reduction in value a	ppears warranted	1.		
		A	SSESSOR'S RECOMI	MENDED ADJUSTMENT		
		ASSESSOR'S ASSIG	GNED VALUE	RECOMMENDE	D VALUE	REVISED TAX WARRANT
TYPE	OCC CODE	Actual Value	Assessed Value	Actual Value	Assessed Value	Tax Refund
		L: \$1,790,303	\$519,190		\$519,190	\$20,471.9
REAL	446	l: \$2,101,725	\$609,500	l: \$1,549,537	\$449,370	Revised Tax
Т	DTALS :	\$3,892,028	\$1,128,690	\$3,339,840	\$968,560	\$123,826.5
			91,120,090	,JJJJJ,040	<i>\$</i> 500,500	÷====;020.3

Shannon Wheeler - Commercial Supervisor	April 20, 2021
Appraiser	Date

PETITION FOR ABATEMENT OR REFUND OF TAXES

County: Adams

Date Received	
(Use Assessor's or	Commissioners' Date Stamp)

Section I: Petitioner, p	please complet	e Section I only.			
Date: February 26, 2	2021				
Month Day	,				
Petitioner's Name: Wal-Mart Real Estate Business Trust					
Petitioner's Mailing Address: c/o Property Tax Department, PO Box 8050 MS 0555					
Bentonville		AR	72712-8050		
City or To	own	State	Zip Code		
SCHEDULE OR PARCEL NUMBER(S) Sch. R0181749 / Parcel 0171910401023		PROPERTY ADDRESS OR LEGAL DESCRIPTION OF PROPERTY 10755 Washington St, Northglenn, CO 80233			

Petitioner requests an abatement or refund of the appropriate taxes and states that the taxes assessed against the above property for property tax year(s) $\frac{2019}{2019}$ and $\frac{2020}{2020}$ are incorrect for the following reasons: (Briefly describe why the taxes have been levied erroneously or illegally, whether due to erroneous valuation, irregularity in levying, clerical error or overvaluation. Attach additional sheets if necessary.)

The actual value established for tax years 2019 and 2020 is above the value that would be established upon consideration of comparable sales and properly calculated cost and income approaches.

Petitioner's estimate of value:	\$ 3,339,840	(2019 _{)a}	_{nd \$} 3,339,840	(2020)
	Value	Year	Value	Year

I declare, under penalty of perjury in the second degree, that this petition, together with any accompanying exhibits or statements, has been prepared or examined by me, and to the best of my knowledge, information and belief, is true, correct, and complete.

Email

Petitioner's Signature Bv

Daytime Phone Number (303) 991-3659

)

Agent's Signature* Printed Name: Michelle Bush

Email mbush@sptaxlaw.com

Daytime Phone Number (

*Letter of agency must be attached when petition is submitted by an agent.

If the Board of County Commissioners, pursuant to § 39-10-114(1), C.R.S., or the Property Tax Administrator, pursuant to § 39-2-116, C.R.S., denies the petition for refund or abatement of taxes in whole or in part, the Petitioner may appeal to the Board of Assessment Appeals pursuant to the provisions of § 39-2-125, C.R.S., within thirty days of the entry of any such decision, § 39-10-114.5(1), C.R.S.

Section II:	Assessor's Recommendation (For Assessor's Use Only)					
	1	Fax Year		Тах	Year	
	Actual	Assessed	Tax	Actual	Assessed	Tax
Original						
Corrected						
Abate/Refund						
Assessor	recommends a	approval as ou	tlined above.			
			of overvaluation, no ab Determination has bee			
Tax year:	Protest?	🗌 No	☐ Yes (If a prot	est was filed, please a	attach a copy of the N	IOD.)
Tax year:	Protest?	🗌 No	☐ Yes (If a prot	est was filed, please a	attach a copy of the N	IOD.)
Assessor	r recommends o	denial for the f	ollowing reason(s):		
				Assess	or's or Deputy Asses	sor's Signature

FOR ASSESSORS AN COUN Y COMMISSIONERS USE ONLY (Sectio`III o'Sectio`F`´st°e co``eted" `) ery pet`t`´5 abatement refund 5led pursuant t 6 39-10-114, 2, `,(, shall be acted upon pursuant t the ")`s`ons 5 t+`s secti ~ by the ^ ard 52 unty 2 mm`ss` ners the Assess r, as appro"`ate, 4 t+~ s*#m nt+s 5the date 55ing suc+ pet`t`n, 6 39-1-113(1.7), 2, ~,(,

Section III# Written Mutual A& eement of Assessor and Petitioner (On) for %°atements ~~ to *+,-,,,"
he Comm'ss' ners 5999999999999999999999999999999999999
. e A $_{_{\rm c}}$ essor and Petitio ̆ er mutual y agree to the / %ues and ta0 abatement/refund of:
T%0 Year 222222222
Actu% A sessed T%
O`i&i`% 2222222222222222 22222222222222 222222
Corrected 2222222222222 _2 22222222222222
A° ate/Refuč !
Note<, +e t tal ta# amount does "ot "" °lude a° °ued interest, penaltes, and 5ees ass ° ated 4 t+ late and/ del nquent tax " ayments, 5 appl " able. ! lease ° " tact the 2 unty, reasurer 5 full payment "5 rmat" ",
999999999999999999999999999999999999999
Petitio`e`3, Si&`%t´´`e %te
99999999999999999999999999999999999999
Sectio i # Decision of the County Commissioners
(M [°] , t be com [°] ete! i' Section III doe, not ap [°])"
W>EREAS, the County 2 mmiss ners 5999999999999999999 2 unty, State o52 lo ado, at a duly and la45ully
°alled regular meeting held "9 9999"99999"9999_, at 4+" h meet "g there were p esent the foll 4 ng members<
M ″t+ \$ay Yea 999999999999999999999999999999999999
99999999999999999999999999999999999999
5 said County and Assess 99999999999999999999999999999999
Petiti ner 99999999999999999999999999999999999
County 2 ommissioners ha) e [°] arefully [°] onsidered the with [·] petition, and are fully advised [°] elation thereto, 1%W [°] [®] ₀ [°] (% AB [*]) that the Board (<i>agreesdoes not agree</i>) 4 t+ the re [°] mmendatio [°] 5the Assess , and that the petiti [°] be (<i>approvedapproved in partdenied</i>) with an abatement/refund as 5oll 4 s<
999999 9999999999999999999999999999999
99999999999999999999999999999999999999
I, <u>999999999999999999999999999999999999</u>
in and f the af ementio" ed c u" ty, do hereby °e t 5y that the above and f e0 "0 der 's truly ° " ed 5 m the e° d 5the pr °eedings 5the Board o52 u" ty 2 mmiss ners,
IN WITNESS W5 EREOF- @ave hereunto set my ha d and af5#ed the seal 5 sad Cou ty
this 999999999_day \$999999999999999999999999999999999999
M ″t+ Yea 999999999999999999999999999999999999
1 te< Abatements greater than \$10,000 per schedule, per year, must be submitted ~ duplio ate t the ! perty, a# Admir strat 5 review,
Sectio ~# Action of the Propert) Tax A! ministrator
(Fo° % % 4e' e' ts &'eater t. % *+,- ,,,"
, he actio 5the ard 52 unty 2 mmiss ners, elative t this petit ", is +ereby
☐ Appr) ed ☐ Ap") ed `´´ pa t ;999 9999999999999999

9999999999999999999999999999999999999	9999999999999999999999999999999	9999999999
Se° eta yB (`0 ″ atu e	! operty Ta# Adm strat Ds ([.] gnature	\$ ate

15-DP, -A 1, 920-66/17

Ken Musso Assessor



BOARD OF COUNTY COMMISSIONERS

STIPULATION (As to Tax Year(s) <u>2019/2020</u> Actual Value(s))

- 1.The property subject to this Stipulation is:
Schedule No. (S): R0175862Parcel N0.(S)0171926207038
- 2. The subject property is classified as a <u>Commercial</u> property.
- 3. The County Assessor originally assigned the following actual value to the subject property for tax year(s) <u>2019/2020</u>:

Land	\$796,500
Improvements	\$4,019,590
Total	\$4,816,090

4. The Adams County Assessor has reviewed this file and agrees to make the following adjustment to the valuation for the subject property for tax year(s) <u>2019/2020</u>:

Land	\$796,500
Improvements	\$3,336,300
Total	\$4,132,800

5. By entering into this agreement, the Petitioner understands that they are giving up rights to further appeal of the value of this property for tax year(s) = 2019/2020.

DATED this: April 20, 2021

Petitioner's Representative Michelle Bush Silverstein & Pomerantz LLP

Shannon C. Wheeler bN: cn=5hannon C. Wheeler, ou=Assessor's Office, email=swiheeler@adcogw.org,c=US Date: 2021.04.20 14.47.50-06'00'

Assessor Representative Adams County Assessor's Office

ADAMS COUNTY ASSESSOR'S RECOMMENDATION WORKSHEET BOARD OF COUNTY COMMISSIONERS (BOCC)

	ccount No :			Parcel No :					
	tition Year :			Petition Filed Date : February 26, 2021					
				BUSINESS TRUST					
			50 M/S 0555						
	Owner City :			State :	AR				
Propert	<u>y Location</u> :								
ТҮРЕ	OCC CODE		TIONER'S REQUE			ASSESSOR'S ASSIG		ORIGINAL TA	X WARRANT
	0000000		tual Value	Assessed Value		Actual Value	Assessed Value		
REAL	446	L:			L:	\$796,500	\$230,990		29.00%
		1:	-		1:	\$4,019,590	\$1,165,680		154.337
	OTALS :		N/A	\$0		\$4,816,090	\$1,396,670	Original Tax	\$215,558
Petition	er's Stateme	nt:							
Property	is overvalue	ed when app	propriate consi	deration is made t	to the	three approache	s to value.		
	r's Report								
Situat	ion :								
Walmart	petitioner b	pelieves valu	les are erroneo	ous.					
Action :									
Reviewed income approaches for portfolio of Walmart properties. Believe that an amendment to value is warranted based on									
bringing consistency (equalization) across the portfolio.									
Recon	nmendation	:							
Upo	n further rev	/iew. a redu	ction in value a	ppears warranted	1.				
			A	SSESSOR'S RECOMI	MEND	ED ADJUSTMENT			
	[A	SSESSOR'S ASSIG	GNED VALUE	<u> </u>	RECOMMENDE	D VALUE	REVISED TAX	WARRANT
TYPE	OCC CODE		tual Value	Assessed Value		Actual Value	Assessed Value	Tax Refund	
		L:	\$796,500		L:	\$796,500	\$230,990		\$30,581.88
REAL	446	1:	\$4,019,590	\$230,990	1:	\$796,500 \$3,336,300	\$967,530	Revised Tax	
т	DTALS :	1.	\$4,816,090	\$1,396,670	1.	\$4,132,800	\$1,198,520	Neviseu 1d	\$184,975.98
	JIALJ.		\$4,010,090	\$1,590,070	<u> </u>	,132,00U	¥1,190,920	<u> </u>	710 4 ,373.30

Shannon Wheeler - Commercial Supervisor	April 20, 2021
Appraiser	Date

PETITION FOR ABATEMENT OR REFUND OF TAXES

County: Adams

Date Received	
(Use Assessor's or	Commissioners' Date Stamp)

Section I: Petitioner, p	lease comple	te Section I only.				
Date: February 26, 2	2021					
Month Day	/ Year					
	Petitioner's Name: Wal-Mart Real Estate Business Trust					
Petitioner's Mailing Address: c/o Property Tax Department, PO Box 8050 MS 0555						
Bentonville		AR	72712-8050			
City or To	wn	State	Zip Code			
SCHEDULE OR PARCEL NUMBER(S) Sch. R0175862 / Parcel 0171926207038		PROPERTY ADDRESS OR LEGAL DESCRIPTION OF PROPERT 850 E. 88th Ave, Thornton, CO 80229				

Petitioner requests an abatement or refund of the appropriate taxes and states that the taxes assessed against the above property for property tax year(s) $\frac{2019}{2019}$ and $\frac{2020}{2020}$ are incorrect for the following reasons: (Briefly describe why the taxes have been levied erroneously or illegally, whether due to erroneous valuation, irregularity in levying, clerical error or overvaluation. Attach additional sheets if necessary.)

The actual value established for tax years 2019 and 2020 is above the value that would be established upon consideration

of comparable sales and properly calculated cost and income approaches.

Petitioner's estimate of value:	\$ 4,132,800	(2019 _{)and}	\$ 4,132,800	(2020)
	Value	Year	Value	Year

I declare, under penalty of perjury in the second degree, that this petition, together with any accompanying exhibits or statements, has been prepared or examined by me, and to the best of my knowledge, information and belief, is true, correct, and complete.

Petitioner's Signature
By Mholeut
Agent's Signature*

Email _____

)

Daytime Phone Number (303) 991-3659

Printed Name: Michelle Bush

Email mbush@sptaxlaw.com

Daytime Phone Number (

*Letter of agency must be attached when petition is submitted by an agent.

If the Board of County Commissioners, pursuant to § 39-10-114(1), C.R.S., or the Property Tax Administrator, pursuant to § 39-2-116, C.R.S., denies the petition for refund or abatement of taxes in whole or in part, the Petitioner may appeal to the Board of Assessment Appeals pursuant to the provisions of § 39-2-125, C.R.S., within thirty days of the entry of any such decision, § 39-10-114.5(1), C.R.S.

Section II:	Assessor's Recommendation (For Assessor's Use Only)					
	r	「ax Year	_	Тах	Year	
	Actual	Assessed	Tax	Actual	Assessed	Tax
Original						
Corrected						
Abate/Refund						
Assessor	r recommends a	approval as out	lined above.			
If the request for abatement is based upon the grounds of overvaluation, no abatement or refund of taxes shall be made if an objection or protest to such valuation has been filed and a Notice of Determination has been mailed to the taxpayer, § 39-10-114(1)(a)(I)(D), C.R.S.						
Tax year:	Protest?	🗌 No	☐ Yes (If a prote	st was filed, please	attach a copy of the N	IOD.)
Tax year:	Protest?	🗌 No	☐ Yes (If a prote	st was filed, please	attach a copy of the N	IOD.)
Assessor recommends denial for the following reason(s):						
				Assess	or's or Deputy Asses	sor's Signature

FOR ASSESSORS AND COUNTY COMMISSIONERS USE ONLY (Section III or Section IV must be completed)

Every petition for abatement or refund filed pursuant to § 39-10-114, C.R.S. shall be acted upon pursuant to the provisions of this section by the Board of County Commissioners or the Assessor, as appropriate, within six months of the date of filing such petition, § 39-1-113(1.7), C.R.S.

Section III: Written Mutual Agreement of Assessor and Petitioner (Only for abatements up to \$10,000)				
The Commissioners of County authorize the Assessor by Resolution No to review petitions for abatement or refund and to settle by written mutual agreement any such petition for abatement or refund in an amount of \$10,000 or less per tract, parcel, or lot of land or per schedule of personal property, in accordance with § 39-1-113(1.5), C.R.S.				
The Assessor	and Petition	er mutually agree	to the value	s and tax abatement/refund of:
		Tax Year		
	Actual	Assessed	Tax	
Original				_
Corrected				_
Abate/Refund				
		include accrued interes nty Treasurer for full pay		I fees associated with late and/or delinquent tax payments, if n.
Petitioner's Signat	ture		Date	
Assessor's or Dep	outy Assessor's	Signature	Date	
Section IV:			e County	Commissioners
(Must be complete	d if Section III o	loes not apply)		
WHEREAS, the	County Com	missioners of		County, State of Colorado, at a duly and lawfully
called regular m	neeting held o	n// Month Day Yea		n meeting there were present the following members:
		Monul Day re	a	
	-			t having been given to the Petitioner and the Assessor
	anu Assessoi		Name	(being presentnot present) and
Petitioner	Na	ame	(being	presentnot present), and WHEREAS, the said
	sioners have	carefully considered		petition, and are fully advised in relation thereto,
				agree) with the recommendation of the Assessor, ed) with an abatement/refund as follows:
and that the per		oved-approved in	n part-dem	eu with an abatementrefund as follows.
Year Ass	sessed Value	Taxes Abate/Refu	 nd	
100. 7100			_	
			С	hairperson of the Board of County Commissioners' Signature
I,		•		x-Officio Clerk of the Board of County Commissioners
		d county, do hereby the Board of Count	-	the above and foregoing order is truly copied from the
	0		,	
	•	ave hereunto set m	ny hand and	affixed the seal of said County
this	day of	, Month	Year	
		Month	1 Gui	Ocurto Oladela de Danste Ocurto Oladela Oladela
County Clerk's or Deputy County Clerk's Signature				
Note: Abatements	greater than \$10	,000 per schedule, per y	/ear, must be s	ubmitted in duplicate to the Property Tax Administrator for review.
Section V: Action of the Property Tax Administrator (For all abatements greater than \$10,000)				
The action of the Board of County Commissioners, relative to this petition, is hereby				
Approved Approved in part \$ Denied for the following reason(s):				
Secret	arv's Signature		Property Ta	x Administrator's Signature Date

15-DPT-AR No. 920-66/17

Ken Musso Assessor



BOARD OF COUNTY COMMISSIONERS

STIPULATION (As to Tax Year(s) <u>2019/2020</u> Actual Value(s))

- 1.The property subject to this Stipulation is:
Schedule No. (S): R0175862Parcel N0.(S)0171926207038
- 2. The subject property is classified as a <u>Commercial</u> property.
- 3. The County Assessor originally assigned the following actual value to the subject property for tax year(s) <u>2019/2020</u>:

Land	\$796,500
Improvements	\$4,019,590
Total	\$4,816,090

4. The Adams County Assessor has reviewed this file and agrees to make the following adjustment to the valuation for the subject property for tax year(s) <u>2019/2020</u>:

Land	\$796,500
Improvements	\$3,336,300
Total	\$4,132,800

5. By entering into this agreement, the Petitioner understands that they are giving up rights to further appeal of the value of this property for tax year(s) = 2019/2020.

DATED this: April 20, 2021

Petitioner's Representative Michelle Bush Silverstein & Pomerantz LLP

Shannon C. Wheeler bN: cn=5hannon C. Wheeler, ou=Assessor's Office, email=swiheeler@adcogw.org,c=US Date: 2021.04.20 14.47.50-06'00'

Assessor Representative Adams County Assessor's Office

	ccount No :					1926207038			
Petition Year : 2019			Petition Filed Date :	Feb	ruary 26, 2021				
Owner Entity : WAL MART REAL ESTATE BUSINESS TRUST									
Owner Address : PO BOX 8050 M/S 0555									
	Wner City:			State :	AR				
Propert	<u>y Location</u> :	<u>850 E</u>			î 			1	
ТҮРЕ	OCC CODE		PETITIONER'S REQUE			ASSESSOR'S ASSIG		ORIGINAL T	AX WARRANT
			Actual Value	Assessed Value		Actual Value	Assessed Value		
REAL	446	L:			L:	\$796,500	\$230,990		29.00%
		I:	N/ A		I:	\$4,019,590	\$1,165,680		154.570
	DTALS :		N/A	\$0		\$4,816,090	\$1,396,670	Original Tax	\$215,883
	er's Stateme								
Property	is overvalue	ed wh	en appropriate consid	deration is made t	to th	e three approache	s to value.		
A	la Dava ant								
	's Report								
Situat									
Walmart	: petitioner l	oelieve	es values are erroneo	us.					
Action									
Action :									
Reviewe	d income ap	proac	hes for portfolio of W	/almart propertie	s. Be	elieve that an ame	ndment to value	is warranted	based on
bringing	consistency	(equa	lization) across the p	ortfolio.					
00	,	· ·	, ,						
Recon	nmendation	:							
Upo	n further rev	view, a	a reduction in value a	ppears warranted	1.				
			A	SSESSOR'S RECOMI	MENI	DED ADJUSTMENT			
TVDE	0.00000		ASSESSOR'S ASSIG	SNED VALUE		RECOMMENDE	D VALUE	REVISED TAX	WARRANT
TYPE	OCC CODE		Actual Value	Assessed Value		Actual Value	Assessed Value	Tax Refund	1
	446	L:	\$796,500	\$230,990	L:	\$796,500	\$230,990	1	\$30,628.04
REAL	446	1:	\$4,019,590	\$1,165,680	I:	\$3,336,300	\$967,530	Revised Tax	
TC	DTALS :		\$4,816,090	\$1,396,670		\$4,132,800	\$1,198,520	1	\$185,255.24
							•		

Shannon Wheeler - Commercial Supervisor	April 20, 2021
Appraiser	Date

County: Adams

Date Received	
(Use Assessor's or	Commissioners' Date Stamp)

Section I: Petitioner, please complete Section I only.								
Date: February 26, 2								
Month Day	/ Year							
Petitioner's Name: Wal-Mart Real Estate Business Trust								
Petitioner's Mailing Address: c/o Property Tax Department, PO Box 8050 MS 0555								
Bentonville		AR	72712-8050					
City or To	wn	State	Zip Code					
SCHEDULE OR PARCEL NUMBER(S) Sch. R0175862 / Parcel 0171926207038			ESS OR LEGAL DESCRIPTION OF PROPERTY Thornton, CO 80229					

Petitioner requests an abatement or refund of the appropriate taxes and states that the taxes assessed against the above property for property tax year(s) $\frac{2019}{2019}$ and $\frac{2020}{2020}$ are incorrect for the following reasons: (Briefly describe why the taxes have been levied erroneously or illegally, whether due to erroneous valuation, irregularity in levying, clerical error or overvaluation. Attach additional sheets if necessary.)

The actual value established for tax years 2019 and 2020 is above the value that would be established upon consideration

of comparable sales and properly calculated cost and income approaches.

Petitioner's estimate of value:	\$ 4,132,800	(2019 _{)and}	\$ 4,132,800	(2020)
	Value	Year	Value	Year

I declare, under penalty of perjury in the second degree, that this petition, together with any accompanying exhibits or statements, has been prepared or examined by me, and to the best of my knowledge, information and belief, is true, correct, and complete.

Petitioner's Signature
By Mholeut
Agent's Signature*

Email _____

)

Daytime Phone Number (303) 991-3659

Printed Name: Michelle Bush

Email mbush@sptaxlaw.com

Daytime Phone Number (

*Letter of agency must be attached when petition is submitted by an agent.

If the Board of County Commissioners, pursuant to § 39-10-114(1), C.R.S., or the Property Tax Administrator, pursuant to § 39-2-116, C.R.S., denies the petition for refund or abatement of taxes in whole or in part, the Petitioner may appeal to the Board of Assessment Appeals pursuant to the provisions of § 39-2-125, C.R.S., within thirty days of the entry of any such decision, § 39-10-114.5(1), C.R.S.

Section II:	Assessor's Recommendation (For Assessor's Use Only)					
	r	Tax Year	_	Тах	Year	
	Actual	Assessed	Tax	Actual	Assessed	Tax
Original						
Corrected						
Abate/Refund						
🗌 Assessor	r recommends a	approval as out	lined above.			
			of overvaluation, no aba Determination has been			
Tax year:	Protest?	🗌 No	☐ Yes (If a prote	st was filed, please a	attach a copy of the N	IOD.)
Tax year:	Protest?	🗌 No	☐ Yes (If a prote	st was filed, please a	attach a copy of the N	IOD.)
Assessor recommends denial for the following reason(s):						
				Assess	or's or Deputy Asses	sor's Signature

Every petition for abatement or refund filed pursuant to § 39-10-114, C.R.S. shall be acted upon pursuant to the provisions of this section by the Board of County Commissioners or the Assessor, as appropriate, within six months of the date of filing such petition, § 39-1-113(1.7), C.R.S.

Section III:	Written			sessor and Petitioner sup to \$10,000)
abatement or re	ns for abaten		o settle by v	authorize the Assessor by Resolution No ritten mutual agreement any such petition for ct, parcel, or lot of land or per schedule of personal
The Assessor	and Petition	er mutually agree	to the value	s and tax abatement/refund of:
		Tax Year		
	Actual	Assessed	Tax	
Original			<u> </u>	_
Corrected				_
Abate/Refund				
		include accrued interes nty Treasurer for full pay		I fees associated with late and/or delinquent tax payments, if n.
Petitioner's Signat	ture		Date	
Assessor's or Dep	outy Assessor's	Signature	Date	
Section IV:			e County	Commissioners
(Must be complete	d if Section III o	loes not apply)		
WHEREAS, the	County Com	missioners of		County, State of Colorado, at a duly and lawfully
called regular m	neeting held c	n// Month Day Yea		n meeting there were present the following members:
		Monul Day re	a	
	-			t having been given to the Petitioner and the Assessor
	anu Assessoi		Name	(being presentnot present) and
Petitioner	Na	ame	(being	presentnot present), and WHEREAS, the said
	sioners have	carefully considered		petition, and are fully advised in relation thereto,
				agree) with the recommendation of the Assessor, ed) with an abatement/refund as follows:
and that the per		oved-approved in	n part-dem	eu with an abatementrefund as follows.
Year Ass	sessed Value	Taxes Abate/Refu	 nd	
100. 7100			_	
			С	hairperson of the Board of County Commissioners' Signature
I,				x-Officio Clerk of the Board of County Commissioners
		d county, do hereby the Board of Count	•	the above and foregoing order is truly copied from the
	0		,	
		ave hereunto set m	ny hand and	affixed the seal of said County
this	day of	, Month	Year	
		Month	1 Gui	Ocurto Oladela de Danste Ocurto Oladela Oladela
				County Clerk's or Deputy County Clerk's Signature
Note: Abatements	greater than \$10	,000 per schedule, per y	/ear, must be s	ubmitted in duplicate to the Property Tax Administrator for review.
<u>Section V</u> :				Tax Administrator ater than \$10,000)
The action of th	e Board of Co	ounty Commissione	ers, relative t	o this petition, is hereby
Approved	Approved in	n part \$		Denied for the following reason(s):
Secret	arv's Signature		Property Ta	x Administrator's Signature Date



BOARD OF COUNTY COMMISSIONERS

STIPULATION (As to Tax Year(s) <u>2020</u> Actual Value(s))

- 1.The property subject to this Stipulation is:
Schedule No. (S): R0179971Parcel N0.(S)0156918201006
- 2. The subject property is classified as a <u>Commercial</u> property.
- 3. The County Assessor originally assigned the following actual value to the subject property for tax year(s) <u>2020</u>:

Land	\$3,556,608
Improvements	\$11,905,212
Total	\$15,461,820

4. The Adams County Assessor has reviewed this file and agrees to make the following adjustment to the valuation for the subject property for tax year(s) ______:

Land	\$3,556,608
Improvements	\$10,018,037
Total	\$13,574,645

5. By entering into this agreement, the Petitioner understands that they are giving up rights to further appeal of the value of this property for tax year(s) **2020**.

DATED this: April 20, 2021

Petitioner's Representative Michelle Bush

Silverstein & Pomerantz LLP

Shannon C. Wheeler DN: cn=Shannor C. Wheeler, out=Adams Courty Government, ut=Adams Courty Government, ut=Adams Courty Government, ut=Adams Courty Government, ut=Adams Courty Government, Date: 2021.04.20 12.39 000-06 007

Assessor Representative Adams County Assessor's Office

Δ	ccount No :	R0179971	Parcel No ·	0156918201006		
Petition Year : 2020			Petition Filed Date : February 26, 2021			
Owner Entity : WAL MART REAL ESTATE BUSINESS TRUST						
		PO BOX 8050 MS 055				
		Bentonville	State	AR		
		60 W Bromley Lane	State			
	ĺ		EQUESTED VALUES	ASSESSOR'S ASSIG	INED VALUES	
TYPE	OCC CODE	Actual Value	Assessed Value	Actual Value	Assessed Value	ORIGINAL TAX WARRANT
		L:		L: \$3,556,608	\$1,031,420	A. Ratio 29.00%
REAL	446	1:		1: \$11,905,212	\$3,452,510	
T	OTALS :	N/A	\$0	\$15,461,820		Original Tax \$448,003
Petition	er's Stateme		i			
Property	, is overvalue	ed when annronriate (consideration is made	to the three approache	es to value	
rioperty				to the three approache		
Assessor	r's Report					
Situat						
Walmar	netitioner h	pelieves values are err	oneous			
vvaiman			oncous.			
Action :						
Reviewed income approaches for portfolio of Walmart properties. Believe that an amendment to value is warranted based on						
	-	(equalization) across				is warranted based on
Buildung	consistency	(equalization) across	the portiolio.			
Recon	nmendation	:				
Llno	n further rev	view a reduction in va	alue appears warrante	d		
000			ince appears warrante	u.		
			ASSESSOR'S RECOM	MENDED ADJUSTMENT		
			ASSIGNED VALUE	RECOMMENDE		REVISED TAX WARRANT
TYPE	OCC CODE				1	
		Actual Value	Assessed Value	Actual Value	Assessed Value	Tax Refund
REAL	446	L: \$3,556,			\$1,031,420	\$54,680.39
		l: \$11,905,		I: \$10,018,037	\$2,905,230	Revised Tax
T(DTALS :	\$15,461	,820 \$4,483,930	\$13,574,645	\$3,936,650	\$393,322.51

Shannon Wheeler - Commercial Supervisor	April 20, 2021
Appraiser	Date

County: Adams		Date Received
		(Use Assessor's or Commissioners' Date Stamp)
Section I: Petitioner, please complet	e Section I only.	
_{Date:} February 26, 2021		
Month Day Year		
Petitioner's Name: Wal-Mart Real Es	state Business Trust	
Petitioner's Mailing Address: c/o Prop	erty Tax Department, P	O Box 8050 MS 0555
Bentonville	AR	72712-8050
City or Town	State	Zip Code
SCHEDULE OR PARCEL NUMBER(S) Sch. R0179971 / Parcel 0156918201006	PROPERTY ADDRESS O 60 W. Bromley Ln, Brig	PR LEGAL DESCRIPTION OF PROPERTY hton, CO 80601

Petitioner requests an abatement or refund of the appropriate taxes and states that the taxes assessed against the above property for the property tax year 2020 are incorrect for the following reasons: (Briefly describe why the taxes have been levied erroneously or illegally, whether due to erroneous valuation, irregularity in levying, clerical error, or overvaluation. Attach additional sheets if necessary.)

The actual value established for tax year 2020 is above the value that would be established upon consideration

of comparable sales and properly calculated cost and income approaches.

Petitioner's estimate of value:

\$<u>11,463,909</u> (2020) Value (2020) Year

I declare, under penalty of perjury in the second degree, that this petition, together with any accompanying exhibits or statements, has been prepared or examined by me, and to the best of my knowledge, information, and belief, is true, correct, and complete.

	Daytime Phone Number ()
Petitioner's Signature	Email
ByAgent's Signature*	Daytime Phone Number (303) 991-3659
Printed Name: Michelle Bush	Email mbush@sptaxlaw.com

*Letter of agency must be attached when petition is submitted by an agent.

If the Board of County Commissioners, pursuant to § 39-10-114(1), C.R.S., or the Property Tax Administrator, pursuant to § 39-2-116, C.R.S., denies the petition for refund or abatement of taxes in whole or in part, the Petitioner may appeal to the Board of Assessment Appeals pursuant to the provisions of § 39-2-125, C.R.S., within thirty days of the entry of any such decision, § 39-10-114.5(1), C.R.S.

Section II:	Assessor's Recommendation (For Assessor's Use Only)				
	т	ax Year	_		
	Actual	Assessed	Tax		
Original					
Corrected					
Abate/Refund					
Assessor recommends approval as outlined above. If the request for abatement is based upon the grounds of overvaluation, no abatement or refund of taxes shall be made if an objection or protest to such valuation has been filed and a Notice of Determination has been mailed to the taxpayer, § 39-10-114(1)(a)(I)(D), C.R.S.					
Tax year:	Protest? 🛛 No	🗌 Yes (lfap	protest was filed, please attach a copy of the NOD.)		
☐ Assessor recommends denial for the following reason(s):					
			Assessor's or Deputy Assessor's Signature		
15-DPT-AR No	920-66/17				

Every petition for abatement or refund filed pursuant to § 39-10-114, C.R.S. shall be acted upon pursuant to the provisions of this section by the Board of County Commissioners or the Assessor, as appropriate, within six months of the date of filing such petition, § 39-1-113(1.7), C.R.S.

Section III:	Section III: Written Mutual Agreement of Assessor and Petitioner (Only for abatements up to \$10,000)					
abatement or re	ns for abaten fund in an an		o settle by v	authorize the Assessor by Resolution No ritten mutual agreement any such petition for ct, parcel, or lot of land or per schedule of personal		
The Assessor	and Petition	er mutually agree	to the value	s and tax abatement/refund of:		
		Tax Year				
	Actual	Assessed	Tax			
Original				_		
Corrected				_		
Abate/Refund						
		include accrued interes nty Treasurer for full pay		I fees associated with late and/or delinquent tax payments, if n.		
Petitioner's Signat	ture		Date			
Assessor's or Dep	outy Assessor's	Signature	Date			
Section IV:			e County	Commissioners		
(Must be complete	d if Section III o	loes not apply)				
WHEREAS, the	County Com	missioners of		County, State of Colorado, at a duly and lawfully		
called regular m	neeting held c	n// Month Day Yea		n meeting there were present the following members:		
		Monul Day re	a			
	-			t having been given to the Petitioner and the Assessor		
	anu Assessoi		Name	(being presentnot present) and		
Petitioner	N	ame	(being	presentnot present), and WHEREAS, the said		
	sioners have	carefully considered		petition, and are fully advised in relation thereto,		
NOW BE IT RESOLVED that the Board (agreesdoes not agree) with the recommendation of the Assessor, and that the petition be (approvedapproved in partdenied) with an abatement/refund as follows:						
and that the per		oved-approved in	n part-dem	eu with an abatementrefund as follows.		
Year Ass	sessed Value	Taxes Abate/Refu	 nd			
100. 7100			_			
			С	hairperson of the Board of County Commissioners' Signature		
I,				x-Officio Clerk of the Board of County Commissioners		
		d county, do hereby the Board of Count	•	the above and foregoing order is truly copied from the		
	0		,			
		ave hereunto set m	ny hand and	affixed the seal of said County		
this	day of	, Month	Year			
		Month	1 Gui	Ocurto Oladela de Danste Ocurto Oladela Oladela		
				County Clerk's or Deputy County Clerk's Signature		
Note: Abatements	greater than \$10	,000 per schedule, per y	/ear, must be s	ubmitted in duplicate to the Property Tax Administrator for review.		
<u>Section V</u> :				Tax Administrator ater than \$10,000)		
The action of th	e Board of Co	ounty Commissione	ers, relative t	o this petition, is hereby		
Approved	Approved in	n part \$		Denied for the following reason(s):		
Secret	arv's Signature		Property Ta	x Administrator's Signature Date		



BOARD OF COUNTY COMMISSIONERS

STIPULATION (As to Tax Year(s) 2020 Actual Value(s))

- 1.The property subject to this Stipulation is:
Schedule No. (S): R0176519Parcel N0.(S)0157129417005
- 2. The subject property is classified as a <u>Commercial</u> property.
- 3. The County Assessor originally assigned the following actual value to the subject property for tax year(s) <u>2020</u>:

Land	\$11,483,629
Improvements	\$6,120,240
Total	\$17,603,869

4. The Adams County Assessor has reviewed this file and agrees to make the following adjustment to the valuation for the subject property for tax year(s) ______:

Land	\$11,483,629
Improvements	\$3,971,620
Total	\$15,455,249

5. By entering into this agreement, the Petitioner understands that they are giving up rights to further appeal of the value of this property for tax year(s) **2020**.

DATED this: April 20, 2021

Petitioner's Representative Michelle Bush

Silverstein & Pomerantz LLP

Shannon C. Wheeler bN: cn=Shannon C. Wheeler, or=Adams Courty Government, or=Adams Cou

Assessor Representative Adams County Assessor's Office

	ccount No :			0157129417005			
	tition Year :						
	Owner Entity : WAL MART REAL ESTATE BUSINESS TRUST						
		: PO BOX 8050					
		Bentonville	State :	AR			
Property	<u>y Location</u> :	60 W Bromley Lane					
TYPE	OCC CODE	PETITIONER'S REQUE	STED VALUES	ASSESSOR'S ASSIG	ASSESSOR'S ASSIGNED VALUES		
11156	OCC CODE	Actual Value	Assessed Value	Actual Value	Assessed Value	ORIGINAL TAX WARRANT	
REAL	446	L:		L: \$11,483,629	\$3,330,250		
		1:		l: \$6,120,240	\$1,774,870		
	DTALS :	N/A	\$0	\$17,603,869	\$5,105,120	Original Tax \$462,126	
Petitione	er's Stateme	ent :					
Property	is overvalu	ed when appropriate consi	deration is made	to the three approache	s to value.		
Assessor	's Report						
Situat	ion :						
Walmart	netitioner l	pelieves values are erroned					
vvaimart	. petitioner i						
Action	:						
Reviewed income approaches for portfolio of Walmart properties. Believe that an amendment to value is warranted based on							
bringing consistency (equalization) across the portfolio.							
bringing	consistency	(equalization) across the p	ortfolio.				
Recom	nmendation	•					
				1			
Upo	n further re	view, a reduction in value a	appears warranted	J.			
		A	SSESSOR'S RECOMI	MENDED ADJUSTMENT			
	000 0005	ASSESSOR'S ASSIC	GNED VALUE	RECOMMENDE	D VALUE	REVISED TAX WARRANT	
TYPE	OCC CODE	Actual Value	Assessed Value	Actual Value	Assessed Value	Tax Refund	
		L: \$11,483,629	\$3,330,250		\$3,330,250	\$56,404.26	
REAL	446	l: \$6,120,240	\$1,774,870	l: \$3,971,620	\$1,151,770	Revised Tax	
T	DTALS :	\$17,603,869	\$5,105,120	\$15,455,249	\$4,482,020	\$405,721.41	
		<i>\\\\\\\\\\\\\</i>	+0/100/110	÷==;:==;===	+ ., .01,010	¢.00,/11.41	

Shannon Wheeler - Commercial Supervisor	April 20, 2021
Appraiser	Date

County: Adams		Date Received					
		(Use Assessor's or Commissioners' Date Stamp)					
Section I: Petitioner, please complet	te Section I only.						
_{Date:} February 26, 2021							
Month Day Year							
Petitioner's Name: Wal-Mart Real Estate Business Trust							
Petitioner's Mailing Address: c/o Prop	erty Tax Department, P	O Box 8050 MS 0555					
Bentonville	AR	72712-8050					
City or Town	State	Zip Code					
SCHEDULE OR PARCEL NUMBER(S) Sch. R0176519 / Parcel 0157129417005	PROPERTY ADDRESS C 7101 E. 128th Ave, Th	OR LEGAL DESCRIPTION OF PROPERTY ornton, CO 80602					

Petitioner requests an abatement or refund of the appropriate taxes and states that the taxes assessed against the above property for the property tax year 2020 are incorrect for the following reasons: (Briefly describe why the taxes have been levied erroneously or illegally, whether due to erroneous valuation, irregularity in levying, clerical error, or overvaluation. Attach additional sheets if necessary.)

The actual value established for tax year 2020 is above the value that would be established upon consideration

of comparable sales and properly calculated cost and income approaches.

Petitioner's estimate of value:

\$<u>15,455,249</u> (2020) Value (2020) Year

I declare, under penalty of perjury in the second degree, that this petition, together with any accompanying exhibits or statements, has been prepared or examined by me, and to the best of my knowledge, information, and belief, is true, correct, and complete.

	Daytime Phone Number ()
Petitioner's Signature	Email
ByAgent's Signature*	Daytime Phone Number (303) 991-3659
Printed Name: Michelle Bush	Email mbush@sptaxlaw.com

*Letter of agency must be attached when petition is submitted by an agent.

If the Board of County Commissioners, pursuant to § 39-10-114(1), C.R.S., or the Property Tax Administrator, pursuant to § 39-2-116, C.R.S., denies the petition for refund or abatement of taxes in whole or in part, the Petitioner may appeal to the Board of Assessment Appeals pursuant to the provisions of § 39-2-125, C.R.S., within thirty days of the entry of any such decision, § 39-10-114.5(1), C.R.S.

Section II:	Assessor's Recommendation (For Assessor's Use Only)				
	т	ax Year	_		
	Actual	Assessed	Tax		
Original					
Corrected					
Abate/Refund					
Assessor recommends approval as outlined above. If the request for abatement is based upon the grounds of overvaluation, no abatement or refund of taxes shall be made if an objection or protest to such valuation has been filed and a Notice of Determination has been mailed to the taxpayer, § 39-10-114(1)(a)(I)(D), C.R.S.					
Tax year:	Protest? 🗌 No	🗌 Yes (lf a p	protest was filed, please attach a copy of the NOD.)		
Assessor recommends denial for the following reason(s):					
15-DPT-AR No.	000 66/17		Assessor's or Deputy Assessor's Signature		

Every petition for abatement or refund filed pursuant to § 39-10-114, C.R.S. shall be acted upon pursuant to the provisions of this section by the Board of County Commissioners or the Assessor, as appropriate, within six months of the date of filing such petition, § 39-1-113(1.7), C.R.S.

Section III:	Section III: Written Mutual Agreement of Assessor and Petitioner (Only for abatements up to \$10,000)					
abatement or re	ns for abaten fund in an an		o settle by v	authorize the Assessor by Resolution No ritten mutual agreement any such petition for ct, parcel, or lot of land or per schedule of personal		
The Assessor	and Petition	er mutually agree	to the value	s and tax abatement/refund of:		
		Tax Year				
	Actual	Assessed	Tax			
Original				_		
Corrected				_		
Abate/Refund						
		include accrued interes nty Treasurer for full pay		I fees associated with late and/or delinquent tax payments, if n.		
Petitioner's Signat	ture		Date			
Assessor's or Dep	outy Assessor's	Signature	Date			
Section IV:			e County	Commissioners		
(Must be complete	d if Section III o	loes not apply)				
WHEREAS, the	County Com	missioners of		County, State of Colorado, at a duly and lawfully		
called regular m	neeting held c	n// Month Day Yea		n meeting there were present the following members:		
		Monul Day re	a			
	-			t having been given to the Petitioner and the Assessor		
	anu Assessoi		Name	(being presentnot present) and		
Petitioner	Na	ame	(being	presentnot present), and WHEREAS, the said		
	sioners have	carefully considered		petition, and are fully advised in relation thereto,		
NOW BE IT RESOLVED that the Board (agreesdoes not agree) with the recommendation of the Assessor, and that the petition be (approvedapproved in partdenied) with an abatement/refund as follows:						
and that the per		oved-approved in	n part-dem	eu with an abatementrefund as follows.		
Year Ass	sessed Value	Taxes Abate/Refu	 nd			
100. 7100			_			
			С	hairperson of the Board of County Commissioners' Signature		
I,				x-Officio Clerk of the Board of County Commissioners		
		d county, do hereby the Board of Count	•	the above and foregoing order is truly copied from the		
	0		,			
		ave hereunto set m	ny hand and	affixed the seal of said County		
this	day of	, Month	Year			
		Month	1 Gui	Ocurto Oladela de Danste Ocurto Oladela Oladela		
				County Clerk's or Deputy County Clerk's Signature		
Note: Abatements	greater than \$10	,000 per schedule, per y	/ear, must be s	ubmitted in duplicate to the Property Tax Administrator for review.		
<u>Section V</u> :				Tax Administrator ater than \$10,000)		
The action of th	e Board of Co	ounty Commissione	ers, relative t	o this petition, is hereby		
Approved	Approved in	n part \$		Denied for the following reason(s):		
Secret	arv's Signature		Property Ta	x Administrator's Signature Date		



BOARD OF COUNTY COMMISSIONERS

STIPULATION (As to Tax Year(s) <u>2020</u> Actual Value(s))

- 1.The property subject to this Stipulation is:
Schedule No. (S): R0153234Parcel N0.(S)0171915411009
- 2. The subject property is classified as a <u>Commercial</u> property.
- 3. The County Assessor originally assigned the following actual value to the subject property for tax year(s) <u>2020</u>:

Land	\$5,161,886
Improvements	\$5,967,128
Total	\$11,129,014

4. The Adams County Assessor has reviewed this file and agrees to make the following adjustment to the valuation for the subject property for tax year(s) ______:

Land	\$5,161,886
Improvements	\$4,018,614
Total	\$9,180,500

5. By entering into this agreement, the Petitioner understands that they are giving up rights to further appeal of the value of this property for tax year(s) **2020**.

DATED this: April 20, 2021

Petitioner's Representative Michelle Bush Silverstein & Pomerantz LLP



Assessor Representative Adams County Assessor's Office

A	ccount No :	R0153	234	Parcel No :	0171915411009			
	tition Year :			Petition Filed Date : February 26, 2021				
Ow	Owner Entity : WAL MART REAL ESTATE BUSINESS TRUST							
			X 8050 MS 0555					
0	wner City :	Bentor	nville	State :	AR			
Property	/ Location :	9601 G	irant Street Thornt	on				
TYPE	OCC CODE		PETITIONER'S REQUE	STED VALUES	ASSESSOR'S ASSIG	NED VALUES	ORIGINAL TAX	
TIFE	OCC CODE		Actual Value	Assessed Value	Actual Value	Assessed Value		
REAL	446	L:			L: \$5,161,886	\$1,496,950		29.00%
		l:			l: \$5,967,128	\$1,730,470		111.562
	DTALS :		N/A	\$0	\$11,129,014	\$3,227,420	Original Tax	\$360,057
Petitione	er's Stateme	ent :						
Property	is overvalue	ed whei	n appropriate consi	deration is made	to the three approache	s to value.		
. ,								
	's Report							
Situati	ion :							
Walmart	petitioner k	pelieves	values are erroned	ous.				
Action :								
Reviewed income approaches for portfolio of Walmart properties. Believe that an amendment to value is warranted based on								
bringing consistency (equalization) across the portfolio.								
Recom	mendation	:						
Upor	n further rev	view, a	reduction in value a	appears warranted				
ASSESSOR'S RECOMMENDED ADJUSTMENT								
ASSESSOR'S ASSIGNED VALUE RECOMMENDED VALUE REVISED TAX WARK								
			ASSESSOR'S ASSIC					WARRANT
TYPE	OCC CODE				Actual Value	Assessed Value	Tay Refund	WARRANT
TYPE	OCC CODE	1.	Actual Value	Assessed Value	Actual Value	Assessed Value	Tax Refund	
TYPE REAL	OCC CODE	L:	Actual Value \$5,161,886	Assessed Value \$1,496,950	L: \$5,161,886	\$1,496,950		\$63,040.34
REAL		L: 1:	Actual Value	Assessed Value			Revised Tax	

Shannon Wheeler - Commercial Supervisor	April 20, 2021
Appraiser	Date

= N / C

PETHONFOR	ABATEMENT UR	REFUND OF TAXES	
County: Adams		Date Received	
		(Use Assessor's or Commissioners' Date Stamp)	
Section I: Petitioner, please complete	te Section I only.		
Date: February 26, 2021			
Month Day Year			
Petitioner's Name: Sam's Real Estat	e Business Trust		
Petitioner's Mailing Address: c/o Prop	erty Tax Department, Po	O Box 8050 MS 0555	
Bentonville	AR	72712-8050	
City or Town	State	Zip Code	
SCHEDULE OR PARCEL NUMBER(S)	PROPERTY ADDRESS O	R LEGAL DESCRIPTION OF PROPERTY	
Sch. R0153234 / Parcel 0171915411009	9601 Grant Street, Thornton, CO 80229		

Petitioner requests an abatement or refund of the appropriate taxes and states that the taxes assessed against the above property for the property tax year $\frac{2020}{}$ are incorrect for the following reasons: (Briefly describe why the taxes have been levied erroneously or illegally, whether due to erroneous valuation, irregularity in levying, clerical error, or overvaluation. Attach additional sheets if necessary.)

The actual value established for tax year 2020 is above the value that would be established upon consideration of comparable sales and properly calculated cost and income approaches.

\$9,180,500 (2020 _) Value Year

I declare, under penalty of perjury in the second degree, that this petition, together with any accompanying exhibits or statements, has been prepared or examined by me, and to the best of my knowledge, information, and belief, is true, correct, and complete.

	Daytime Phone Number ()
Petitioner's Signature	Email
ByAgent's Signature*	Daytime Phone Number (303) 991-3659
Printed Name: Michelle Bush	Email mbush@sptaxlaw.com

*Letter of agency must be attached when petition is submitted by an agent.

If the Board of County Commissioners, pursuant to § 39-10-114(1), C.R.S., or the Property Tax Administrator, pursuant to § 39-2-116, C.R.S., denies the petition for refund or abatement of taxes in whole or in part, the Petitioner may appeal to the Board of Assessment Appeals pursuant to the provisions of § 39-2-125, C.R.S., within thirty days of the entry of any such decision, § 39-10-114.5(1), C.R.S.

Section II:	n II: Assessor's Recommendation (For Assessor's Use Only)				
	т	ax Year	_		
	Actual	Assessed	Tax		
Original					
Corrected					
Abate/Refund					
Assessor recommends approval as outlined above. If the request for abatement is based upon the grounds of overvaluation, no abatement or refund of taxes shall be made if an objection or protest to such valuation has been filed and a Notice of Determination has been mailed to the taxpayer, § 39-10-114(1)(a)(I)(D), C.R.S.					
Tax year:	Protest? 🗌 No	🗌 Yes (lf a pi	rotest was filed, please attach a copy of the NOD.)		
Assessor recommends denial for the following reason(s):					
15-DPT-AR No.			Assessor's or Deputy Assessor's Signature		

Every petition for abatement or refund filed pursuant to § 39-10-114, C.R.S. shall be acted upon pursuant to the provisions of this section by the Board of County Commissioners or the Assessor, as appropriate, within six months of the date of filing such petition, § 39-1-113(1.7), C.R.S.

Section III:	Written			sessor and Petitioner up to \$10,000)	
abatement or re	ns for abaten fund in an an		o settle by v	authorize the Assessor by Resolution No ritten mutual agreement any such petition for ct, parcel, or lot of land or per schedule of personal	
The Assessor	and Petition	er mutually agree	to the value	s and tax abatement/refund of:	
		Tax Year			
	Actual	Assessed	Tax		
Original				_	
Corrected				_	
Abate/Refund					
		include accrued interes nty Treasurer for full pay		I fees associated with late and/or delinquent tax payments, if n.	
Petitioner's Signat	ture		Date		
Assessor's or Dep	outy Assessor's	Signature	Date		
Section IV:			e County	Commissioners	
(Must be complete	d if Section III o	loes not apply)			
WHEREAS, the	County Com	missioners of		County, State of Colorado, at a duly and lawfully	
called regular m	neeting held o	n// Month Day Yea		n meeting there were present the following members:	
		Monul Day re	a		
	-			t having been given to the Petitioner and the Assessor	
	anu Assessoi		Name	(being presentnot present) and	
Petitioner	Na	ame	(being	presentnot present), and WHEREAS, the said	
	sioners have	carefully considered		petition, and are fully advised in relation thereto,	
				agree) with the recommendation of the Assessor, ed) with an abatement/refund as follows:	
and that the per		oved-approved in	n partuem	eu with an abatementrefund as follows.	
Year Ass	sessed Value	Taxes Abate/Refu	 nd		
100. 7100			_		
			С	hairperson of the Board of County Commissioners' Signature	
I,				x-Officio Clerk of the Board of County Commissioners	
		d county, do hereby the Board of Count	•	the above and foregoing order is truly copied from the	
	0		,		
		ave hereunto set m	ny hand and	affixed the seal of said County	
this	day of	, Month	Year		
		Month	1 Gui	Ocurto Oladela de Danste Ocurto Oladela Oladela	
				County Clerk's or Deputy County Clerk's Signature	
Note: Abatements	greater than \$10	,000 per schedule, per y	/ear, must be s	ubmitted in duplicate to the Property Tax Administrator for review.	
<u>Section V</u> :				Tax Administrator ater than \$10,000)	
The action of th	e Board of Co	ounty Commissione	ers, relative t	o this petition, is hereby	
Approved	Approved in	n part \$		Denied for the following reason(s):	
Secret	arv's Signature		Property Ta	x Administrator's Signature Date	



BOARD OF COUNTY COMMISSIONERS

STIPULATION (As to Tax Year(s) 2020 Actual Value(s))

- 1.The property subject to this Stipulation is:
Schedule No. (S): R0157622Parcel N0.(S)0171915411010
- 2. The subject property is classified as a <u>Commercial</u> property.
- 3. The County Assessor originally assigned the following actual value to the subject property for tax year(s) <u>2020</u>:

Land	\$9,280,638
Improvements	\$7,831,484
Total	\$17,112,122

4. The Adams County Assessor has reviewed this file and agrees to make the following adjustment to the valuation for the subject property for tax year(s) ______:

Land	\$9,280,638
Improvements	\$5,742,883
Total	\$15,023,521

5. By entering into this agreement, the Petitioner understands that they are giving up rights to further appeal of the value of this property for tax year(s) **2020**.

DATED this: April 20, 2021

Petitioner's Representative Michelle Bush

Silverstein & Pomerantz LLP

Shannon C. Wheeler DN: cn=Shannon C. Wheeler, ou=Assessor's Office, email=swheeler@adcogov.org, c=US Date: 2021.04.20 12.39.00-0600

Assessor Representative Adams County Assessor's Office

	ccount No :			0171915411010			
	tition Year :			February 26, 2021			
	,	WAL MART REAL ESTATE	BUSINESS TRUST				
		PO BOX 8050 MS 0555					
C	Wher City :	Bentonville	State :	AR			
Propert	<u>y Location :</u>	9901 Grant Street Thornt					
TYPE	OCC CODE	PETITIONER'S REQUE	STED VALUES	ASSESSOR'S ASSIG	NED VALUES	ORIGINAL TAX WARRANT	
TIPE	OCC CODE	Actual Value	Assessed Value	Actual Value	Assessed Value	ORIGINAL TAX WARRANT	
REAL	446	L:		L: \$9,280,638	\$2,691,390	A. Ratio 29.00%	
REAL	440	1:		l: \$7,831,484	\$2,271,130		
	DTALS :	N/A	\$0	\$17,112,122	\$4,962,520	Original Tax \$553,629	
Petitione	er's Stateme	ent:					
Property	is overvalue	ed when appropriate consi	deration is made t	to the three approache	s to value.		
Assessor	's Report						
Situat	ion :						
Walmart	petitioner k	oelieves values are erroned	ous.				
, anna i							
Action :							
Reviewed income approaches for portfolio of Walmart properties. Believe that an amendment to value is warranted based on							
bringing consistency (equalization) across the portfolio.							
אוווצוווצ נטוואגנבוונץ (בקעמווצמנוטוו) מנוטאג נווב אטו נוטווט.							
Recor	nmendation	:					
Lino	n furthor ro	view, a reduction in value a	nnoars warrantos	1			
000		new, a reduction in value a	ippears warranted				
		٨		MENDED ADJUSTMENT			
TYPE	OCC CODE	ASSESSOR'S ASSIC	SNED VALUE	RECOMMENDE	D VALUE	REVISED TAX WARRANT	
		Actual Value	Assessed Value	Actual Value	Assessed Value	Tax Refund	
REAL	110	L: \$9,280,638	\$2,691,390	L: \$9,280,638	\$2,691,390	\$67,571.99	
KEAL	446	l: \$7,831,484	\$2,271,130	l: \$5,742,883	\$1,665,440	Revised Tax	
TC	DTALS :	\$17,112,122	\$4,962,520	\$15,023,521	\$4,356,830	\$486,056.67	
				3			

Shannon Wheeler - Commercial Supervisor	April 20, 2021
Appraiser	Date

County: Adams		Date Received (Use Assessor's or Commissioners' Date Stamp)		
Section I: Petitioner, please comple	te Section I only.			
Date: February 26, 2021				
Petitioner's Name: Wal-Mart Real Estate Business Trust				
Petitioner's Mailing Address: c/o Property Tax Department, PO Box 8050 MS 0555				
Bentonville	AR	72712-8050		
City or Town	State	Zip Code		
SCHEDULE OR PARCEL NUMBER(S) Sch. R0157622 / Parcel 0171915411010	PROPERTY ADDRESS OF 9901 Grant Street, Thorr	R LEGAL DESCRIPTION OF PROPERTY hton, CO 80229		

Petitioner requests an abatement or refund of the appropriate taxes and states that the taxes assessed against the above property for the property tax year 2020 are incorrect for the following reasons: (Briefly describe why the taxes have been levied erroneously or illegally, whether due to erroneous valuation, irregularity in levying, clerical error, or overvaluation. Attach additional sheets if necessary.)

The actual value established for tax year 2020 is above the value that would be established upon consideration

of comparable sales and properly calculated cost and income approaches.

Petitioner's estimate of value:

\$<u>14,979,282</u> (2020) Value (2020) Year

I declare, under penalty of perjury in the second degree, that this petition, together with any accompanying exhibits or statements, has been prepared or examined by me, and to the best of my knowledge, information, and belief, is true, correct, and complete.

	Daytime Phone Number ()
Petitioner's Signature	Email
ByAgent's Signature*	Daytime Phone Number (303) 991-3659
Printed Name: Michelle Bush	Email mbush@sptaxlaw.com

*Letter of agency must be attached when petition is submitted by an agent.

If the Board of County Commissioners, pursuant to § 39-10-114(1), C.R.S., or the Property Tax Administrator, pursuant to § 39-2-116, C.R.S., denies the petition for refund or abatement of taxes in whole or in part, the Petitioner may appeal to the Board of Assessment Appeals pursuant to the provisions of § 39-2-125, C.R.S., within thirty days of the entry of any such decision, § 39-10-114.5(1), C.R.S.

on II: Assessor's Recommendation (For Assessor's Use Only)			
Tax Year			
Actual Assessed Tax			
Original			
Corrected			
Abate/Refund			
Assessor recommends approval as outlined above. If the request for abatement is based upon the grounds of overvaluation, no abatement or refund of taxes shall be made if an objection or protest to such valuation has been filed and a Notice of Determination has been mailed to the taxpayer, § 39-10-114(1)(a)(l)(D), C.R.S.			
Tax year: Protest? INO IYes (If a protest was filed, please attach a copy of the NOD.)			
Assessor recommends denial for the following reason(s):			
Assessor's or Deputy Assessor's Signature			

Every petition for abatement or refund filed pursuant to § 39-10-114, C.R.S. shall be acted upon pursuant to the provisions of this section by the Board of County Commissioners or the Assessor, as appropriate, within six months of the date of filing such petition, § 39-1-113(1.7), C.R.S.

Section III:	Written			sessor and Petitioner up to \$10,000)
abatement or re	ns for abaten		o settle by v	authorize the Assessor by Resolution No ritten mutual agreement any such petition for ct, parcel, or lot of land or per schedule of personal
The Assessor	and Petition	er mutually agree	to the value	s and tax abatement/refund of:
		Tax Year		
	Actual	Assessed	Tax	
Original				_
Corrected				_
Abate/Refund				
		include accrued interes nty Treasurer for full pay		I fees associated with late and/or delinquent tax payments, if n.
Petitioner's Signat	ture		Date	
Assessor's or Dep	outy Assessor's	Signature	Date	
Section IV:			e County	Commissioners
(Must be complete	d if Section III o	loes not apply)		
WHEREAS, the	County Com	missioners of		County, State of Colorado, at a duly and lawfully
called regular m	neeting held c	n// Month Day Yea		n meeting there were present the following members:
		Monul Day re	a	
	-			t having been given to the Petitioner and the Assessor
	anu Assessoi		Name	(being presentnot present) and
Petitioner	Na	ame	(being	presentnot present), and WHEREAS, the said
	sioners have	carefully considered		petition, and are fully advised in relation thereto,
				agree) with the recommendation of the Assessor, ed) with an abatement/refund as follows:
and that the per		oved-approved in	n part-dem	eu with an abatementrefund as follows.
Year Ass	sessed Value	Taxes Abate/Refu	 nd	
100. 7100			_	
			С	hairperson of the Board of County Commissioners' Signature
I,				x-Officio Clerk of the Board of County Commissioners
		d county, do hereby the Board of Count	•	the above and foregoing order is truly copied from the
	0		,	
		ave hereunto set m	ny hand and	affixed the seal of said County
this	day of	, Month	Year	
		Month	1 Gui	Ocurto Oladela de Danste Ocurto Oladela Oladela
				County Clerk's or Deputy County Clerk's Signature
Note: Abatements	greater than \$10	,000 per schedule, per y	/ear, must be s	ubmitted in duplicate to the Property Tax Administrator for review.
<u>Section V</u> :				Tax Administrator ater than \$10,000)
The action of th	e Board of Co	ounty Commissione	ers, relative t	o this petition, is hereby
Approved	Approved in	n part \$		Denied for the following reason(s):
Secret	arv's Signature		Property Ta	x Administrator's Signature Date



BOARD OF COUNTY COMMISSIONERS

STIPULATION (As to Tax Year(s) 2020 Actual Value(s))

- 1.The property subject to this Stipulation is:
Schedule No. (S): R0165630Parcel N0.(S)0157327201001
- 2. The subject property is classified as a <u>Commercial</u> property.
- 3. The County Assessor originally assigned the following actual value to the subject property for tax year(s) <u>2020</u>:

Land	\$8,858,681
Improvements	\$9,928,606
Total	\$18,787,287

4. The Adams County Assessor has reviewed this file and agrees to make the following adjustment to the valuation for the subject property for tax year(s) ______:

Land	\$8,858,681
Improvements	\$7,635,545
Total	\$16,494,226

5. By entering into this agreement, the Petitioner understands that they are giving up rights to further appeal of the value of this property for tax year(s) **2020**.

DATED this: April 20, 2021

Petitioner's Representative Michelle Bush

Silverstein & Pomerantz LLP

Shannon C. Wheeler DN: cn=Shannon C. Wheeler, our-Assessor's Office, email=swheeler@adcogov.org, c=US Date: 2021.04.20 12.39 00-0600

Assessor Representative Adams County Assessor's Office

	Account No :			0157327201001		
	etition Year :			February 26, 2021		
	,	WAL MART REAL ESTATE	BUSINESS TRUST			
		PO BOX 8050				
C	Owner City :	Bentonville	State :	AR		
Propert	y Location :	200 W 136th Ave Westm	inster			
TYPE	OCC CODE	PETITIONER'S REQUE	STED VALUES	ASSESSOR'S ASSIG	NED VALUES	ORIGINAL TAX WARRANT
TIPE	OCC CODE	Actual Value	Assessed Value	Actual Value	Assessed Value	ORIGINAL TAX WARRANT
	446	L:		L: \$8,858,681	\$2,569,020	A. Ratio 29.00%
REAL	446	1:		l: \$9,928,606	\$2,879,300	Mill Levy 117.332
T	OTALS :	N/A	\$0	\$18,787,287	\$5,448,320	Original Tax \$639,262
Petition	er's Stateme	nt:				
Property	, is overvalue	ed when appropriate consi	deration is made t	to the three approache	s to value.	
i i opere,						
Assesso	r's Report					
Situat						
W/almar	t notitionar k	pelieves values are erroned				
vvaiiiiai	i petitionei i	believes values are enotied	Jus.			
Actior	1:					
	Reviewed income approaches for portfolio of Walmart properties. Believe that an amendment to value is warranted based on					
bringing consistency (equalization) across the portfolio.						
bringing	consistency	(equalization) across the p	ortfolio.			
Bacan	nmendation					
Upo	n further rev	view, a reduction in value a	appears warranted	1.		
ASSESSOR'S RECOMMENDED ADJUSTMENT						
		ASSESSOR'S ASSI	GNED VALUE	RECOMMENDE	D VALUE	REVISED TAX WARRANT
TYPE	OCC CODE	Actual Value	Assessed Value	Actual Value	Assessed Value	Tax Refund
		L: \$8,858,681	\$2,569,020	L: \$8,858,681	\$2,569,020	\$78,024.60
REAL	446	l: \$9,928,606	\$2,879,300	l: \$7,635,545	\$2,214,310	Revised Tax
т	DTALS :	\$18,787,287	\$5,448,320	\$16,494,226	\$4,783,330	\$561,237.68
	017110.	¥10,707,207	γ 3, τ τ0,320	Ţ10,7J4,220	,,,,,,,,,,,,,,,,,,,,,,,,,,,,,,,,,,,,,,	,501,237.08

Shannon Wheeler - Commercial Supervisor	April 20, 2021
Appraiser	Date

County: Adams		Date Received		
		(Use Assessor's or Commissioners' Date Stamp)		
Section I: Petitioner, please complete	te Section I only.			
_{Date:} February 26, 2021				
Month Day Year				
Petitioner's Name: Wal-Mart Real Estate Business Trust				
Petitioner's Mailing Address: <u>c/o Property Tax Department</u> , PO Box 8050 MS 0555				
Bentonville	AR	72712-8050		
City or Town	State	Zip Code		
SCHEDULE OR PARCEL NUMBER(S) Sch. R0165630 / Parcel 0157327201001	PROPERTY ADDRESS OR LEGAL DESCRIPTION OF PROPERTY 200 W 136th Ave, Westminster, CO 80234			

Petitioner requests an abatement or refund of the appropriate taxes and states that the taxes assessed against the above property for the property tax year $\frac{2020}{}$ are incorrect for the following reasons: (Briefly describe why the taxes have been levied erroneously or illegally, whether due to erroneous valuation, irregularity in levying, clerical error, or overvaluation. Attach additional sheets if necessary.)

The actual value established for tax year 2020 is above the value that would be established upon consideration

of comparable sales and properly calculated cost and income approaches. Petitioner's estimate of value:

\$ 16,494,226 (2020) Value Year

I declare, under penalty of perjury in the second degree, that this petition, together with any accompanying exhibits or statements, has been prepared or examined by me, and to the best of my knowledge, information, and belief, is true, correct, and complete.

	Daytime Phone Number ()
Petitioner's Signature	Email
By Mholeut	Daytime Phone Number <u>(303)</u> 991-3659
Agent's Signature*	•
Printed Name [,] Michelle Bush	_{Email} mbush@sptaxlaw.com

*Letter of agency must be attached when petition is submitted by an agent.

If the Board of County Commissioners, pursuant to § 39-10-114(1), C.R.S., or the Property Tax Administrator, pursuant to § 39-2-116, C.R.S., denies the petition for refund or abatement of taxes in whole or in part, the Petitioner may appeal to the Board of Assessment Appeals pursuant to the provisions of § 39-2-125, C.R.S., within thirty days of the entry of any such decision, § 39-10-114.5(1), C.R.S.

Section II:	L: Assessor's Recommendation (For Assessor's Use Only)		
	Та	x Year	_
	Actual	Assessed	Tax
Original			
Corrected			
Abate/Refund			
Assessor recommends approval as outlined above. If the request for abatement is based upon the grounds of overvaluation, no abatement or refund of taxes shall be made if an objection or protest to such valuation has been filed and a Notice of Determination has been mailed to the taxpayer, § 39-10-114(1)(a)(l)(D), C.R.S.			
Tax year:	Protest? 🗌 No	🗌 Yes (lf a p	rotest was filed, please attach a copy of the NOD.)
Assessor recommends denial for the following reason(s):			
			Assessor's or Deputy Assessor's Signature
15-DPT-AR No.	920-66/17		

Every petition for abatement or refund filed pursuant to § 39-10-114, C.R.S. shall be acted upon pursuant to the provisions of this section by the Board of County Commissioners or the Assessor, as appropriate, within six months of the date of filing such petition, § 39-1-113(1.7), C.R.S.

Section III: Written Mutual Agreement of Assessor and Petitioner (Only for abatements up to \$10,000)				
The Commissioners of County authorize the Assessor by Resolution No to review petitions for abatement or refund and to settle by written mutual agreement any such petition for abatement or refund in an amount of \$10,000 or less per tract, parcel, or lot of land or per schedule of personal property, in accordance with § 39-1-113(1.5), C.R.S.				
The Assessor	and Petition	er mutually agree	to the value	s and tax abatement/refund of:
		Tax Year		
	Actual	Assessed	Tax	
Original				_
Corrected				_
Abate/Refund				
Note: The total tax amount does not include accrued interest, penalties, and fees associated with late and/or delinquent tax payments, if applicable. Please contact the County Treasurer for full payment information.				
Petitioner's Signat	ture		Date	
Assessor's or Dep	outy Assessor's	Signature	Date	
Section IV:			e County	Commissioners
(Must be complete	d if Section III o	loes not apply)		
WHEREAS, the	County Com	missioners of		County, State of Colorado, at a duly and lawfully
called regular m	neeting held c	n// Month Day Yea		n meeting there were present the following members:
		Monul Day re	a	
	-			t having been given to the Petitioner and the Assessor
	anu Assessoi		Name	(being presentnot present) and
Petitioner	Na	ame	(being	presentnot present), and WHEREAS, the said
	sioners have	carefully considered		petition, and are fully advised in relation thereto,
				agree) with the recommendation of the Assessor, ed) with an abatement/refund as follows:
and that the per		oved-approved in	n part-dem	eu with an abatementrefund as follows.
Year Ass	sessed Value	Taxes Abate/Refu	 nd	
100. 7100			_	
			С	hairperson of the Board of County Commissioners' Signature
I,				x-Officio Clerk of the Board of County Commissioners
		d county, do hereby the Board of Count	•	the above and foregoing order is truly copied from the
	0		,	
		ave hereunto set m	ny hand and	affixed the seal of said County
this	day of	, Month	Year	
		Month	1 Gui	Ocurto Oladela de Danste Ocurto Oladela Oladela
				County Clerk's or Deputy County Clerk's Signature
Note: Abatements	greater than \$10	,000 per schedule, per y	/ear, must be s	ubmitted in duplicate to the Property Tax Administrator for review.
<u>Section V</u> :				Tax Administrator ater than \$10,000)
The action of th	e Board of Co	ounty Commissione	ers, relative t	o this petition, is hereby
Approved	Approved in	n part \$		Denied for the following reason(s):
Secret	arv's Signature		Property Ta	x Administrator's Signature Date

Petition Year : 2020 Petition Filed Date : February 26, 2021 Owner Entity : WAL MART REAL ESTATE BUSINESS TRUST Owner Address : PO BOX 8050 MS 0555 Owner City : Bentonville State : AR Property Location : 3301 Tower Road Property Location : PETITIONER'S REQUESTED VALUES					
Owner Address : PO BOX 8050 MS 0555 Owner City : Bentonville State : AR Property Location : 3301 Tower Road					
Owner City : Bentonville State : AR Property Location : 3301 Tower Road PETITIONER'S REQUESTED VALUES ASSESSOR'S ASSIGNED VALUES					
Property Location : 3301 Tower Road					
PETITIONER'S REQUESTED VALUES ASSESSOR'S ASSIGNED VALUES					
	WARRANT				
Actual Value Assessed Value Actual Value Assessed Value					
REAL 446 L: \$3,939,618 \$1,142,490 A. Ratio	29.00%				
1: \$13,562,759 \$3,933,200 Milli Levy	141.757				
	\$719,515				
Petitioner's Statement :					
Property is overvalued when appropriate consideration is made to the three approaches to value.					
Assessor's Report					
Situation :					
Walmart petitioner believes values are erroneous.					
Action :					
Reviewed income approaches for portfolio of Walmart properties. Believe that an amendment to value is warranted bas	ed on				
Reviewed income approaches for portfolio of Walmart properties. Believe that an amendment to value is warranted bas	ed on				
	ed on				
Reviewed income approaches for portfolio of Walmart properties. Believe that an amendment to value is warranted bas	ed on				
Reviewed income approaches for portfolio of Walmart properties. Believe that an amendment to value is warranted bas	ed on				
Reviewed income approaches for portfolio of Walmart properties. Believe that an amendment to value is warranted bas	ed on				
Reviewed income approaches for portfolio of Walmart properties. Believe that an amendment to value is warranted bas	ed on				
Reviewed income approaches for portfolio of Walmart properties. Believe that an amendment to value is warranted bas bringing consistency (equalization) across the portfolio. Recommendation :	ed on				
Reviewed income approaches for portfolio of Walmart properties. Believe that an amendment to value is warranted bas bringing consistency (equalization) across the portfolio.	ed on				
Reviewed income approaches for portfolio of Walmart properties. Believe that an amendment to value is warranted bas bringing consistency (equalization) across the portfolio. Recommendation :	ed on				
Reviewed income approaches for portfolio of Walmart properties. Believe that an amendment to value is warranted bas bringing consistency (equalization) across the portfolio. Recommendation : Upon further review, a reduction in value appears warranted. ASSESSOR'S RECOMMENDED ADJUSTMENT					
Reviewed income approaches for portfolio of Walmart properties. Believe that an amendment to value is warranted bas bringing consistency (equalization) across the portfolio. Recommendation : Upon further review, a reduction in value appears warranted. ASSESSOR'S RECOMMENDED ADJUSTMENT TYPE OCC CODE ASSESSOR'S ASSIGNED VALUE REVISED TAX W					
Reviewed income approaches for portfolio of Walmart properties. Believe that an amendment to value is warranted bas bringing consistency (equalization) across the portfolio. Recommendation : Upon further review, a reduction in value appears warranted. ASSESSOR'S RECOMMENDED ADJUSTMENT TYPE OCC CODE ASSESSOR'S ASSIGNED VALUE RECOMMENDED VALUE REVISED TAX W TYPE Actual Value Assessed Value Actual Value Tax Refund	ARRANT				
Reviewed income approaches for portfolio of Walmart properties. Believe that an amendment to value is warranted bas bringing consistency (equalization) across the portfolio. Recommendation : Upon further review, a reduction in value appears warranted. Assessor's Recommende ADJUSTMENT TYPE OCC CODE Actual Value Assessed Value Actual Value Assessed Value Actual Value Assessed Value Tax Refund DEAL 446					
Reviewed income approaches for portfolio of Walmart properties. Believe that an amendment to value is warranted bas bringing consistency (equalization) across the portfolio. Recommendation : Upon further review, a reduction in value appears warranted. ASSESSOR'S RECOMMENDED ADJUSTMENT TYPE OCC CODE REVISED TAX W Actual Value Assessed Value Actual Value Assessed Value Tax Refund REAL 446 L: \$3,939,618 \$1,142,490 L: \$3,939,618 \$1,142,490 \$ REAL 446 L: \$13,562,759 \$3,933,200 L: \$11,426,007 \$3,313,540 Revised Tax	ARRANT				

Shannon Wheeler - Commercial SupervisorApril 20, 2021AppraiserDate



BOARD OF COUNTY COMMISSIONERS

STIPULATION (As to Tax Year(s) 2020 Actual Value(s))

- 1.The property subject to this Stipulation is:
Schedule No. (S): R0161201Parcel N0.(S)0182128101002
- 2. The subject property is classified as a <u>Commercial</u> property.
- 3. The County Assessor originally assigned the following actual value to the subject property for tax year(s) <u>2020</u>:

Land	\$3,939,618
Improvements	\$13,562,759
Total	\$17,502,377

4. The Adams County Assessor has reviewed this file and agrees to make the following adjustment to the valuation for the subject property for tax year(s) ______:

Land	\$3,939,618
Improvements	\$11,426,007
Total	\$15,365,625

5. By entering into this agreement, the Petitioner understands that they are giving up rights to further appeal of the value of this property for tax year(s) **2020**.

DATED this: April 20, 2021

Petitioner's Representative Michelle Bush Silverstein & Pomerantz LLP

Shannon C. Wheeler DN: cn=Shannon C. Wheeler, ou=Assessor's Office, email=Swheeler@adcogov.org, c=US call=Swheeler@adcogov.org, c=US call=Swheeler@adcogov.org

Assessor Representative Adams County Assessor's Office

County: Adams		Date Received(Use Assessor's or Commissioners' Date Stamp)		
Section I: Petitioner, please comple	te Section I only.			
Date: February 26, 2021				
Month Day Year				
Petitioner's Name: Wal-Mart Real Estate Business Trust				
Petitioner's Mailing Address: c/o Property Tax Department, PO Box 8050 MS 0555				
Bentonville	AR	72712-8050		
City or Town	State	Zip Code		
SCHEDULE OR PARCEL NUMBER(S) Sch. R0161201 / Parcel 0182128101002	PROPERTY ADDRESS O 3301 Tower Road, Auro	R LEGAL DESCRIPTION OF PROPERTY ora, CO 80011		

Petitioner requests an abatement or refund of the appropriate taxes and states that the taxes assessed against the above property for the property tax year 2020 are incorrect for the following reasons: (Briefly describe why the taxes have been levied erroneously or illegally, whether due to erroneous valuation, irregularity in levying, clerical error, or overvaluation. Attach additional sheets if necessary.)

The actual value established for tax year 2020 is above the value that would be established upon consideration of comparable sales and properly calculated cost and income approaches.

I declare, under penalty of perjury in the second degree, that this petition, together with any accompanying exhibits or statements, has been prepared or examined by me, and to the best of my knowledge, information, and belief, is true, correct, and complete.

	Daytime Phone Number ()
Petitioner's Signature	Email
ByAgent's Signature*	Daytime Phone Number (303) 991-3659
Printed Name: Michelle Bush	Email mbush@sptaxlaw.com

*Letter of agency must be attached when petition is submitted by an agent.

If the Board of County Commissioners, pursuant to § 39-10-114(1), C.R.S., or the Property Tax Administrator, pursuant to § 39-2-116, C.R.S., denies the petition for refund or abatement of taxes in whole or in part, the Petitioner may appeal to the Board of Assessment Appeals pursuant to the provisions of § 39-2-125, C.R.S., within thirty days of the entry of any such decision, § 39-10-114.5(1), C.R.S.

Section II: Assessor's Recommendation (For Assessor's Use Only)				
Tax Year				
Actual Assessed Tax				
Original				
Corrected				
Abate/Refund				
Assessor recommends approval as outlined above. If the request for abatement is based upon the grounds of overvaluation, no abatement or refund of taxes shall be made if an objection or protest to such valuation has been filed and a Notice of Determination has been mailed to the taxpayer, § 39-10-114(1)(a)(l)(D), C.R.S.				
Tax year: Protest? INO IYes (If a protest was filed, please attach a copy of the NOD.)				
Assessor recommends denial for the following reason(s):				
Assessor's or Deputy Assessor's Signature				

Every petition for abatement or refund filed pursuant to § 39-10-114, C.R.S. shall be acted upon pursuant to the provisions of this section by the Board of County Commissioners or the Assessor, as appropriate, within six months of the date of filing such petition, § 39-1-113(1.7), C.R.S.

Section III: Written Mutual Agreement of Assessor and Petitioner (Only for abatements up to \$10,000)				
The Commissioners of County authorize the Assessor by Resolution No to review petitions for abatement or refund and to settle by written mutual agreement any such petition for abatement or refund in an amount of \$10,000 or less per tract, parcel, or lot of land or per schedule of personal property, in accordance with § 39-1-113(1.5), C.R.S.				
The Assessor	and Petition	er mutually agree	to the value	s and tax abatement/refund of:
		Tax Year		
	Actual	Assessed	Tax	
Original				_
Corrected				_
Abate/Refund				
Note: The total tax amount does not include accrued interest, penalties, and fees associated with late and/or delinquent tax payments, if applicable. Please contact the County Treasurer for full payment information.				
Petitioner's Signat	ture		Date	
Assessor's or Dep	outy Assessor's	Signature	Date	
Section IV:			e County	Commissioners
(Must be complete	d if Section III o	loes not apply)		
WHEREAS, the	County Com	missioners of		County, State of Colorado, at a duly and lawfully
called regular m	neeting held c	n// Month Day Yea		n meeting there were present the following members:
		Monul Day re	a	
	-			t having been given to the Petitioner and the Assessor
	anu Assessoi		Name	(being presentnot present) and
Petitioner	Na	ame	(being	presentnot present), and WHEREAS, the said
	sioners have	carefully considered		petition, and are fully advised in relation thereto,
				agree) with the recommendation of the Assessor, ed) with an abatement/refund as follows:
		oved-approved in	n part-dem	eu with an abatementrefund as follows.
Year Ass	sessed Value	Taxes Abate/Refu	 nd	
100. 7100			_	
			С	hairperson of the Board of County Commissioners' Signature
I,				x-Officio Clerk of the Board of County Commissioners
		d county, do hereby the Board of Count	•	the above and foregoing order is truly copied from the
	0		,	
		ave hereunto set m	ny hand and	affixed the seal of said County
this	day of	, Month	Year	
		Month	1 Gui	Ocurto Oladela an Danuto Ocurto Oladela Olanetura
				County Clerk's or Deputy County Clerk's Signature
Note: Abatements	greater than \$10	,000 per schedule, per y	/ear, must be s	ubmitted in duplicate to the Property Tax Administrator for review.
<u>Section V</u> :				Tax Administrator ater than \$10,000)
The action of th	e Board of Co	ounty Commissione	ers, relative t	o this petition, is hereby
Approved	Approved in	n part \$		Denied for the following reason(s):
Secret	arv's Signature		Property Ta	x Administrator's Signature Date



Assessor's Office 4430 South Adams County Parkway 2nd Floor, Suite C2100 Brighton, CO 80601-8201 Phone 720-523-6038 Fax 720-523-6037 www.adcogov.org

COUNTY BOARD OF EQUALIZATION

STIPULATION (As to Tax Year(s) 2020 Actual Value(s))

- 1.The property subject to this Stipulation is:
Schedule No. (S): R0198657Parcel N0.(S)0172103401304
- 2. The subject property is classified as a <u>Residential</u> property.
- 3. The County Assessor originally assigned the following actual value to the subject property for tax year(s) 2020 :

Land	\$25,000
Improvements	\$403,370
Total	\$428,370

4. The Adams County Assessor has reviewed this file and agrees to make the following adjustment to the valuation for the subject property for tax year(s) **2020**

Land	\$25,000
Improvements	\$260,000
Total	\$285,000

5. By entering into this agreement, the Petitioner understands that they are giving up rights to further appeal of the value of this property for tax year(s) **2020**.

DATED this: April 14, 2021

	Katie Digitally signed by Katie Cordova DV: cn=Katie Cordova, o=Adams Condova County, ou-Office of The Assessor, email=kcordova@adcogov.org, c=US Date: 2020.02.19 09:56:10 -07'00'
Petitioner's Representative	11250 FLORENCE ST UNIT 29C
MICHELE M. GALLEGOS	COMMERCE CITY CO 80640

GALLEGOS MICHELE M

				ASSESSOR'S F BOARD OF COU					
Acco	ount No :	R019865	57	Parcel No :	01722	103401304			
	on Year :			Date Filed :	Marcl	h 1, 2021			
			OS MICHELE M						
			LORENCE ST UNI						
	,		RCE CITY	State :					IT 200
erty Lo	ocation :			UNIT 29C, THE				1S BLDG 29 UN	IT 29C
ТҮРЕ	OCC	PE	TITIONER'S REQUE		/	ASSESSOR'S ASSIC		ORIGINAL TAX	K WARRANT
	CODE		Actual Value	Assessed Value		Actual Value	Assessed Value		7 4 5 9 (
REAL	114	L:				\$25,000 \$403,370	\$1,790		7.15% 163.186
TO	TALS :	1:	\$285,000	\$20,380	1.	\$403,370 \$428,370	\$28,840	Original Tax	\$4,998
		ement :	\$265,000	\$20,380		3420,370	330,030		24,336
	r's Repo) see attached. <i>A</i>	Also my building i	s next	to state highwa	y 85, need to hav	e a traffic adju	stment.
Assesso Situa Looked	r's Repo tion :	rt		e period July 1, 2		_		-	
Assesso Situa Looked 2019 \$2 Actio	<i>r's Repo</i> tion : at comp 81,200. n :	rt barable sa	les from the bas			_		-	
Assesso Situa Looked 2019 \$2 Actio	<i>r's Repo</i> tion : at comp 81,200. n :	rt	les from the bas			_		-	
Assesso Situar Looked 2019 \$2 Action	<i>r's Repo</i> tion : at comp 81,200. n :	rt barable sa ner's app	les from the bas			_	-	-	
Assesso Situan Looked 2019 \$2 Action Adjust t	r's Repo tion : at comp 281,200. n : o petitio mmenda	rt barable sa ner's app tion :	les from the bas raisal		016- Ju	_	-	-	
Assesso Situan Looked 2019 \$2 Action Adjust t	r's Repo tion : at comp 281,200. n : o petitio mmenda	rt barable sa ner's app tion :	les from the bas raisal	e period July 1, 2	016- Ju	une 30, 2018, an	id considered pet	-	
Situan Ooked 019 \$2 Action Adjust t	r's Repo tion : at comp 281,200. n : o petitio mmenda on furthe	rt barable sa ner's app tion :	les from the bas raisal	e period July 1, 2 pears warranted ASSESSOR'S RECO	016- Ju	une 30, 2018, an	nd considered pet	-	ecember
Situan Ooked 019 \$2 Action Adjust t	r's Repo tion : at comp 281,200. n : o petitio mmenda on furthe	rt barable sa ner's app tion :	les from the bas raisal a adjustment ap	e period July 1, 2 pears warranted ASSESSOR'S RECO	016- Ju	ine 30, 2018, an	nd considered pet	itioners sale D	ecember
Assesso Situan Looked 2019 \$2 Action Adjust t Adjust t Upo	r's Repo tion : at comp 281,200. n : o petitio mmenda on furthe	rt barable sa ner's app tion :	les from the bas raisal a adjustment ap ASSESSOR'S ASSI Actual Value \$25,000	e period July 1, 2 pears warranted ASSESSOR'S RECO GNED VALUE Assessed Value \$1,790	016- Ju	IDED ADJUSTMEI RECOMMENDI Actual Value \$25,000	nd considered pet	itioners sale D REVISED TAX Tax Refund	ecember
Situat Ooked O19 \$2 Action Adjust t Recor Upo	r's Repo tion : at comp 281,200. n : o petitio mmenda on furthe	ner's app	les from the bas raisal a adjustment ap <u>ASSESSOR'S ASSI</u> Actual Value	e period July 1, 2 pears warranted ASSESSOR'S RECO GNED VALUE Assessed Value \$1,790 \$28,840	016- Ju	IDED ADJUSTMEI RECOMMENDI Actual Value	nd considered pet	itioners sale D REVISED TAX	ecember

Tax Exempt Portion 0%

Certified Residential Appraiser

county: adams	Date Received
Section I: Petitioner, please complete	
Date: <u>3</u> 01 2-021 Month Day Year	
Petitioner's Name: Michele	Gallygos
Petitioner's Mailing Address: 1125	2 Florence St. Unit 29C
<u>City or Town</u>	<u>CO 80640</u>
SCHEDULE OR PARCEL NUMBER(S)	State Zip Code PROPERTY ADDRESS OR LEGAL DESCRIPTION OF PROPERTY
Petitioner requests an abatement or refu above property for the property tax year the taxes have been levied erroneously of clerical error, or overvaluation. Attach ac INF/atta value of a appraised at # 38,500 M the building next te also the last building	nd of the appropriate taxes and states that the taxes assessed against the 3-0-20 are incorrect for the following reasons: (Briefly describe why or illegally, whether due to erroneous valuation, irregularity in levying, iditional sheets if necessary.) 438,370. I bought could in December 2019 0. I did research online and similitue units or wine the values and Lowell - See attached built the unit stimilar to mine sold for \$305,900- See attached
Petitioner's estimate of value:	s <u>295,000</u> (2020) Value <u>Year</u>
I declare, under penalty of perjury in the s or statements, has been prepared or exa true, correct, and complete. Millioner's Signature	Second degree, that this petition, together with any accompanying exhibits mined by me, and to the best of my knowledge, information, and belief, is Daytime Phone Number $(730) = 330 - 8832$ Email <u>MANICSOS TAMERIA the corre</u>
Bv	Daytime Phone Number ()
Agent's Signature*	Email
*Letter of agency must be attached when petitio	
denies the petition for refund or abatement of laxes	§ 39-10-114(1), C.R.S., or the Property Tax Administrator, pursuant to § 39-2-116, C.R.S., in whole or in part, the Pelitioner may appeal to the Board of Assessment Appeals pursuant days of the entry of any such decision, § 39-10-114.5(1), C.R.S.
Section II: Asse	ssor's Recommendation
Tax Year	(For Assessor's Use Only)
Actual Assess	ed Tax
Original	
Corrected	
Abate/Refund	
Assessor recommends approval as	
	outrined above. nds of overvaluation, no abalement or refund of laxes shall be made if an objection or
protest to such valuation has been filed and a Notice	e of Determination has been mailed to the taxpayer, § 39-10-114(1)(a)(I)(D), C.R.S.
Tax year: Protest? 🔲 No 🛛 🗋 Yes	(If a protest was filed, please attach a copy of the NOD.)
Assessor recommends denial for the	e following reason(s):
15-DPT-AR No. 920-66/15	Assessor's or Deputy Assessor's Signature

FOR ASSESSORS AND COUNTY COMMISSIONERS USE ONLY (Section III or Section IV must be completed) Every petition for abatement or refund filed pursuant to § 39-10-114, C.R.S. shall be acted upon pursuant to the provisions of this section by the Board of County Commissioners or the Assessor, as appropriate, within six months of the date of filing such petition, § 39-1-113(1.7), C.R.S.

		eement of Assessor and Petitioner Only for abatements up to \$10,000)	
abatement or refund i property, in accordance	abatement or refund an in an amount of \$10,000 ce with § 39-1-113(1.5),		đ
The Assessor and P	etitioner mutually agre	ree to the values and tax abatement/refund of:	
	Tax Year		
A	ctual Assessed	Tax	
Original			
Corrected			
Abate/Refund			
	t does not include accrued inte t the County Treasurer for full	iterest, penalties, and fees associated with late and/or delinquent tax payments, if ill payment information.	
Petitioner's Signature		Date	
Assessor's or Deputy As	sessor's Signature	Date	
	ction III does not apply) aty Commissioners of	f the County Commissioners County, State of Colorado, at a duly and lawfu	
	Month Day		
with notice of such me	eting and an opportunit	ity to be present having been given to the Petitloner and the Asses	sor
of said County and As	isessor	(being presentnot present) a	nd
		(being presentnot present), and WHEREAS, the said	
NOW BE IT RESOLV	rs have carefully conside ED that the Board (agree	dered the within petition, and are fully advised in relation thereto, reesdoes not agree) with the recommendation of the Assessor, ad in partdenied) with an abatement/refund as follows:	
Year Assessed	Value Taxes Abate/R	Refund	
		Chairperson of the Board of County Commissioners' Signal	
			ure
		anty Clerk and Ex-Officio Clerk of the Board of County Commission by certify that the above and foregoing order is truly copied from ounty Commissioners.	iers
record of the proceedi	entioned county, do here ings of the Board of Cou	eby certify that the above and foregoing order is truly copied from	iers
ecord of the proceedi	entioned county, do here ings of the Board of Cou COF, I have hereunto set v of	eby certify that the above and foregoing order is truly copied from bunty Commissioners. et my hand and affixed the seal of said County	iers
record of the proceedi	entioned county, do here ings of the Board of Cou COF, I have hereunto set	eby certify that the above and foregoing order is truly copied from ounty Commissioners. at my hand and affixed the seal of said County 	the
record of the proceedi IN WITNESS WHERE this day	entioned county, do here ings of the Board of Cou COF, I have hereunto set of Month	eby certify that the above and foregoing order is truly copied from bunty Commissioners. et my hand and affixed the seal of said County	the
record of the proceedi IN WITNESS WHERE this day Note: Abatements greater	entioned county, do here ings of the Board of Cou COF, I have hereunto sel of Month than \$10,000 per schedule, p	eby certify that the above and foregoing order is truly copied from ounty Commissioners. et my hand and affixed the seal of said County Year Year County Clerk's or Deputy County Clerk's Signatu per year, must be submitted in duplicate to the Property Tax Administrator for revi	the
record of the proceedi IN WITNESS WHERE this day Note: Abatements greater	entioned county, do here ings of the Board of Cou OF, I have hereunto sel of	eby certify that the above and foregoing order is truly copied from ounty Commissioners. et my hand and affixed the seal of said County YYear Year County Clerk's or Deputy County Clerk's Signate	the
record of the proceedi IN WITNESS WHERE this day Note: Abatements greater Section V: The action of the Boar	entioned county, do here ings of the Board of Cou COF, I have hereunto set of	eby certify that the above and foregoing order is truly copied from bunty Commissioners. et my hand and affixed the seal of said County 	the
record of the proceedi IN WITNESS WHERE this day Note: Abatements greater Section V: The action of the Boar	entioned county, do here ings of the Board of Cou COF, I have hereunto set of	eby certify that the above and foregoing order is truly copied from bunty Commissioners. et my hand and affixed the seal of said County 	the

15-DPT-AR No. 920-66/15

.

1 1

aliso my building is next to state Highway &S, ned to have a traffic adjustment. The number of bathwoome listed is incorrect. -4 bothwooms. There is actually officil baths and I half baths.

ACCOUNT# R0198657 PARCEL # ' 0172103401304 TAX DISTRICT # 378	REAL ESTATE PROPERTY 2020 TAXES DUE IN 2		LISA L. CULPEPPER, JD ADAMS COUNTY TREASU 4430 S. ADAMS COUNTY P BRIGHTON, COLORADO 8	ARKWAY	
AX AUTHORITY	TAX LEVY TEMP/TAX CREDIT	GENERAL TAX	VALUATION	ACTUAL	ASSESSE
RANGEVIEW LIBRARY DISTRIC CITY OF COMMERCE CITY CENTRAL COLO WATER CONSER FIRE DISTRICT 4 - SOUTH A ADAMS COUNTY RTD	3.67000 0.00000 3.20000 0.08000 1.15600 0.00000 14.75000 0.00000 26.89700 0.00000 0.00000 0.00000	112.41 98.02 35.41 451.79 823.86 0.00	LAND IMPROVEMENTS NET TOTAL	25,000 403,370 428,370	1,790 28,840 30,630
SD 27 SOUTH ADAMS WATER & SANIT URBAN DRAINAGE SOUTH PLAT URBAN DRAINAGE & FLOOD CO RIVERDALE DUNES 1 COMMERCE CITY NORTH INFRA	48.74500 0.73800 2.49000 0.61200 0.10000 0.00000 0.90000 0.00000 41.27800 0.00000 20.00000 0.00000	1,493.05 76.27 3.06 27.57 1,264.34 612.60		MESSAGES In Poperiose InticesOnline HORIZATION CODE) n
TOTAL	NET LEVY> 163.1860	4,998.38	Al Al	СТ-49КQС3V6	
	GRAND TOTAL	4,998.38	See insert for Ser exemptions and E	nior/Disabled Ve E-Statement instr	ructions.
SB 25 - In absence of State Legislative Fu	GRAND TOTAL nding, your school mill levy would have	4,998.38	See insert for Sei	nior/Disabled Ve E-Statement instr	ructions.
SB 25 - In absence of State Legislative Fu	GRAND TOTAL	4,998.38	See insert for Ser exemptions and E Email Verification	nior/Disabled Ve E-Statement instr	ructions.
SB 25 - In absence of State Legislative Fu	GRAND TOTAL nding, your school mill levy would have CRIPTION OF PROPERTY	4,998.38	See insert for Ser exemptions and E Email Verification	nior/Disabled Vel E-Statement instr code: MH3HJXI	ructions.
SB 25 - In absence of State Legislative Fu	GRAND TOTAL nding, your school mill levy would have CRIPTION OF PROPERTY	4,998.38	See insert for Ser exemptions and E Email Verification	nior/Disabled Vet E-Statement instr I code: MH3HJXI Id prior year taxee; No	ructions.
SB 25 - In absence of State Legislative Fu	GRAND TOTAL nding, your school mill levy would have CRIPTION OF PROPERTY	4,998.38	See insert for Sei exemptions and E Email Verification Unpa PAYMENT FIRST HALF	nior/Disabled Vet E-Statement instr code: MH3HJXI Id prior year taxes: No DUE DATE FEB 28, 2021	AMOUNT 2,499.19
SB 25 - In absence of State Legislative Fu	GRAND TOTAL nding, your school mill levy would have CRIPTION OF PROPERTY	4,998.38	See insert for Ser exemptions and E Email Verification Unpa PAYMENT FIRST HALF SECOND HALF	nior/Disabled Vet E-Statement instr I code: MH3HJXI Id prior year taxes: No DUE DATE FEB 28, 2021 JUN 15, 2021	AMOUNT 2,499.19 2,499.19
SB 25 - In absence of State Legislative Fu	GRAND TOTAL nding, your school mill levy would have CRIPTION OF PROPERTY INIUMS BLDG 29 UNIT 29C	4,998.38	See insert for Sei exemptions and E Email Verification Unpa PAYMENT FIRST HALF SECOND HALF FULL PAYMENT	nior/Disabled Vet E-Statement instr code: MH3HJXI Id prior year taxes: No DUE DATE FEB 28, 2021	AMOUNT 2,499.19 2,499.38 4,998.38

R0198657 GALLEGOS MICHELE M 11250 FLORENCE ST UNIT 29C COMMERCE CITY, CO 80640-9384



RETAIN TOP PORTION FOR YOUR RECORDS

Make Checks Payable To: Adams County Treasurer POST DATED CHECKS ARE NOT ACCEPTED

If you have sold this property, please forward this statement to the new owner or return to this office marked "property sold."

IF YOUR TAXES ARE PAID BY A MORTGAGE COMPANY, KEEP THIS NOTICE FOR YOUR RECORDS.


Please see reverse side of this form for additional information.

Lakes at Dunes Park - Active Listings

3 Results

Price





Adams County Residential Property Profile

Parcel Number: 0172103401302

Owners Name and Address:	Property Address:	
VALENZUELA CLAUDIA B		
	11250 FLORENCE ST #29A	
11250 FLORENCE ST UNIT 29A	COMMERCE CITY CO	
COMMERCE CITY CO 80640-9384		

Account Summary

Legal Description

THE LAKES AT DUNES PARK CONDOMINIUMS BLDG 29 UNIT 29A

Subdivision Plat

THE LAKES AT DUNES PARK CONDOMINIUMS

Account Summary

Account Numbers	Date Added	Tax District	Mill Levy
R0198655	07/03/2019	378	163.186

Permits

Permit Cases

N/A

Sales Summary

Sale Date	Sale Price	Deed Type	Reception Number	Book	Page	Grantor	Grantee	Doc. Fee	Doc. Date
03/05/2020	\$290,000.00	SWD	2020000024372			LAKES AT DUNES LLLP	BURGESS BRENDA	\$29	03/23/2020
10/15/2020	\$329,000.00	WD	2020000105538		· · · · ·	BURGESS BRENDA	VALENZUELA CLAUDIA B	\$32.9	10/16/2020

Click here to go to Clerk / Recorder search page

Valuation Summary

Land Valuation Summary

Account Number	Land Type	Unit of Measure	Number of Units	Fire District	School District	Vacant/Improved	Actual Value	Assessed Value
R0198655	Residential	Units	1.0000	SOUTH ADAMS COUNTY FIRE PROTECTION DISTRICT	School District 27- Brighton	I	\$25,000.00	\$1,790.00
Land Subtotal:					· · · · · · · · · · · · · · · · · · ·		\$25,000.00	\$1,790.00

Improvements Valuation Summary

Account Number	Actual Value	Assessed Value
R0198655	\$265,000.00	\$18,950.00
Improvements Subtotal:	\$265,000.00	\$18,950.00
Total Property Value	\$290,000.00	\$20.740.00

Building Summary

Building Number: 1

Individual Built As Detail

https://gisapp.adcogov.org/quicksearch/doreport.aspx?pid=0172103401302

Built As:	Condo LT 3 Stories		
Year Built:	2018		
Building Type:	Condo		
Construction Type:	Frame Masonry Veneer		
Built As SQ Ft:	1640		
Number of Rooms:	6		
Number of Baths:	4.00		
Number of Bedrooms:	2		
Attached Garage SQ Ft:	454		
Detached Garage Square Ft:	0		
Basement SQ Ft:	223		
Finished Basement SQ Ft:	223		

Tax Summary

Click here to go to Treasurer's search page

Enterprise Zone Summary

Property within Enterprise Zone

False

Precincts and Legislative Representatives Summary

Precinct

140

Commissioner Representative

Commissioner District	Link to Representative	
2	Click Here	

Adams County Residential Property Profile

Parcel Number: 0172103401292

Owners Name and Address:	Property Address:	
MURRAY GAGE MICHAEL ANDMURRAY ELISHA	11250 FLORENCE ST #31B	
11250 FLORENCE ST UNIT 31B	COMMERCE CITY CO	
COMMERCE CITY CO 80640-9384		

Account Summary

Legal Description

THE LAKES AT DUNES PARK CONDOMINIUMS BLDG: 31 UNIT: 31B

Subdivision Plat

THE LAKES AT DUNES PARK CONDOMINIUMS

Account Summary

Account Numbers	Date Added	Tax District	Mill Levy
R0195671	11/06/2018	378	163.186

Permits

Permit Cases

N/A

Sales Summary

Sale Date	Sale Price	Deed Type	Reception Number	Book	Page	Grantor	Grantee	Doc. Fee	Doc. Date
09/17/2018	\$299,250.00	SWD	2018000077594			LAKES AT DUNES LLLP	GAGE MICHAEL MURRAY, ELISHA SANTAULARIA	\$29.92	09/25/2018
08/12/2019	\$0	QC	2019000068551			GAGE MICHAEL MURRAY, ELISHA SANTAULARIA	MURRAY GAGE MICHAEL AND, MURRAY ELISHA	\$0	08/22/2019

Click here to go to Clerk / Recorder search page

Valuation Summary

Land Valuation Summary

Account Number	Land Type	Unit of Measure	Number of Units	Fire District	School District	Vacant/Improved	Actual Value	Assessed Value
R0195671	Residential	Units	1,0000	SOUTH ADAMS COUNTY FIRE PROTECTION DISTRICT	School District 27- Brighton	I	\$25,000.00	\$1,790.00
Land Subtotal:							\$25,000.00	\$1,790.00

Improvements Valuation Summary

Account Number	Actual Value	Assessed Value
R0195671	\$276,794.00	\$19,790.00
Improvements Subtotal:	\$276,794.00	\$19,790.00

Total Property Value	\$301,794.00	\$21,580.00
ingeneration of the second		y

Building Summary

Building Number: 1

Individual Built As Detail

https://gisapp.adcogov.org/quicksearch/doreport.aspx?pid=0172103401292

Built As:	Condo LT 3 Stories		
Year Built:	2018		
Building Type:	Condo		
Construction Type:	Frame Masonry Veneer		
Built As SQ Ft:	1547		
Number of Rooms:	6		
Number of Baths:	4.00		
Number of Bedrooms:	2		
Attached Garage SQ Ft:	458		
Detached Garage Square Ft:	0		
Basement SQ Ft:	215		
Finished Basement SQ Ft:	215		

Tax Summary

Click here to go to Treasurer's search page

Enterprise Zone Summary

Property within Enterprise Zone

False

Precincts and Legislative Representatives Summary

Precinct

140

Commissioner Representative

Commissioner District	Link to Representative		
2	Click Here		

Adams County Residential Property Profile

Parcel Number: 0172103401298

Owners Name and Address:	Property Address:
FARRIS HEIDI	
	11250 FLORENCE ST #28C
11250 FLORENCE ST UNIT 28C	COMMERCE CITY CO
COMMERCE CITY CO 80640-9382	

Account Summary

Legal Description

THE LAKES AT DUNES PARK CONDOMINIUMS BLDG 28 UNIT 28C

Subdivision Plat

THE LAKES AT DUNES PARK CONDOMINIUMS

Account Summary

Account Numbers	Date Added	Tax District	Mill Levy
R0198651	07/01/2019	378	163.186

Permits

Permit Cases

N/A

Sales Summary

Sale Date	Sale Price	Deed Type	Reception Number	Book	Page	Grantor	Grantee	Doc. Fee	Doc. Date
07/26/2019	\$300,400.00	SWD	2019000065700			LAKES AT DUNES	FARRIS HEIDI	\$30.04	08/14/2019

Click here to go to Clerk / Recorder search page

Valuation Summary

Land Valuation Summary

Account Number	Land Type	Unit of Measure	Number of Units	Fire District	School District	Vacant/Improved	Actual Value	Assessed Value
R0198651	Residential	Units	1,0000	SOUTH ADAMS COUNTY FIRE PROTECTION DISTRICT	School District 27- Brighton	I	\$25,000.00	\$1,790.00
Land Subtotal:							\$25,000.00	\$1,790.00

Improvements Valuation Summary

Account Number	Actual Value	Assessed Value
R0198651	\$268,366.00	\$19,190.00
Improvements Subtotal:	\$268,366.00	\$19,190.00

Total Property Value	ſ	\$293,366.00	\$20,980.00
			/

Building Summary

Building Number: 1

Individual Built As Detail

https://gisapp.adcogov.org/quicksearch/doreport.aspx?pid=0172103401298

Built As:	Condo LT 3 Stories
Year Built:	2018
Building Type:	Condo
Construction Type:	Frame Masonry Veneer
Built As SQ Ft:	1588
Number of Rooms:	6
Number of Baths:	4.00
Number of Bedrooms:	2
Attached Garage SQ Ft:	458
Detached Garage Square Ft:	0
Basement SQ Ft:	215
Finished Basement SQ Ft:	215

Tax Summary

Click here to go to Treasurer's search page

Enterprise Zone Summary

Property within Enterprise Zone

False

Precincts and Legislative Representatives Summary

Precinct

140

Commissioner Representative

Commissioner District	Link to Representative
2	Click Here

https://gisapp.adcogov.org/quicksearch/doreport.aspx?pid=0172103401298

Adams County Residential Property Profile

Parcel Number: 0172103401301

Owners Name and Address:	Property Address:
REYES ELIEZER	
112EA FLODENCE CT UNIT 205	11250 FLORENCE ST #28F
11250 FLORENCE ST UNIT 28F COMMERCE CITY CO 80640-9382	COMMERCE CITY CO

Account Summary

Legal Description

THE LAKES AT DUNES PARK CONDOMINIUMS BUDG 28 UNIT 28F

Subdivision Plat

THE LAKES AT DUNES PARK CONDOMINIUMS

Account Summary

Account Numbers	Date Added	Tax District	Mill Levy
R0198654	07/01/2019	378	163.186

Permits

Permit Cases

N/A

Sales Summary

Sale Date	Sale Price	Deed Type	Reception Number	Book	Page	Grantor	Grantee	Doc. Fee	Doc. Date
10/29/2019	\$306,500.00	SWD	2019000097259			LAKES AT DUNES LLLP	REYES ELIEZER	\$30.65	11/08/2019

Click here to go to Clerk / Recorder search page

Valuation Summary

Land Valuation Summary

Account Number	Land Type	Unit of Measure	Number of Units	Fire District	School District	Vacant/Improved	Actual Value	Assessed Value
R0198654	Residential	Units	1.0000	SOUTH ADAMS COUNTY FIRE PROTECTION DISTRICT	School District 27- Brighton	I	\$25,000.00	\$1,790.00
Land Subtotal:		-			uine or sign , i , , , , , ,		\$25,000.00	\$1,790.00

Improvements Valuation Summary

Account Number	Actual Value	Assessed Value
R0198654	\$274,230.00	\$19,610.00
Improvements Subtotal:	\$274,230.00	\$19,610.00
)
Total Property Value	\$299,230.00	\$21,400.00

Building Summary

Building Number: 1

Individual Built As Detail

https://gisapp.adcogov.org/quicksearch/doreport.aspx?pid=0172103401301

Built As:	Condo LT 3 Stories
Year Built:	2018
Building Type:	Condo
Construction Type:	Frame Masonry Veneer
Built As SQ Ft:	1640
Number of Rooms:	6
Number of Baths:	4.00
Number of Bedrooms:	2
Attached Garage SQ Ft:	454
Detached Garage Square Ft:	0
Basement SQ Ft:	223
Finished Basement SQ Ft:	223

Tax Summary

Click here to go to Treasurer's search page

Enterprise Zone Summary

Property within Enterprise Zone

False

Precincts and Legislative Representatives Summary

Precinct

140

Commissioner Representative

Commissioner District	Link to Representative
2	Click Here

https://gisapp.adcogov.org/quicksearch/doreport.aspx?pid=0172103401301

Adams County Residential Property Profile

Parcel Number: 0172103401288

Owners Name and Address:	Property Address:
MEMMER MICHAEL J P ANDMEMMER KAITLIN M	11250 FLORENCE ST #30C
11250 FLORENCE ST UNIT 30C	COMMERCE CITY CO
COMMERCE CITY CO 80640-9384	

Account Summary

Legal Description

THE LAKES AT DUNES PARK CONDOMIMIUNS BLDG: 30 UNIT: 30C

Subdivision Plat

THE LAKES AT DUNES PARK CONDOMINIUMS

Account Summary

Account Numbers	Date Added	Tax District	Mill Levy
R0195667	11/06/2018	378	163.186

Permits

Permit Cases

N/A

Sales Summary

Sale Date	Sale Price	Deed Type	Reception Number	Book	Page	Grantor	Grantee	Doc. Fee	Doc. Date
10/26/2018	\$305,900.00	SWD	2018000089111		it and the second	LAKES AT DUNES LLLP	MEMMER MICHAEL J P AND, CHAGNON KAITLIN M	\$30,59	11/02/2018
11/01/2019	\$0	WD	2019000097261			MEMMER MICHAEL) P AND, CHAGNON KAITLIN M	MEMMER MICHAEL J P AND, MEMMER KAITLIN M	\$0	11/08/2019

Click here to go to Clerk / Recorder search page

Valuation Summary

Land Valuation Summary

Account Number	Land Type	Unit of Measure	Number of Units	Fire District	School District	Vacant/Improved	Actual Value	Assessed Value
R0195667	Residential	Units	1.0000	SOUTH ADAMS COUNTY FIRE PROTECTION DISTRICT	School District 27- Brighton	1	\$25,000.00	\$1,790.00
Land Subtotal:							\$25,000.00	\$1,790.00

Improvements Valuation Summary

Account Number	Actual Value	ual Value Assessed Value	
R0195667	\$278,762.00	\$19,930.00	
Improvements Subtotal:	\$278,762.00	\$19,930.00	

		1.1.1 miles m		
Total Property Value	0		\$303,762.00	\$21,720.00

Building Summary

Building Number: 1

Individual Built As Detail

Built As:	Condo LT 3 Stories
Year Built:	2018
Building Type:	Condo
Construction Type:	Frame Masonry Veneer
Built As SQ Ft:	1588
Number of Rooms:	6
Number of Baths:	4.00
Number of Bedrooms:	2
Attached Garage SQ Ft:	458
Detached Garage Square Ft:	0
Basement SQ Ft:	215
Finished Basement SQ Ft:	215

Tax Summary

Click here to go to Treasurer's search page

Enterprise Zone Summary

Property within Enterprise Zone

False

Precincts and Legislative Representatives Summary

Precinct

140

Commissioner Representative

Commissioner District	Link to Representative
2	<u>Click Here</u>

Ken Musso Assessor



Assessor's Office 4430 South Adams County Parkway 2nd Floor, Suite C2100 Brighton, CO 80601-8201 Phone 720-523-6038 Fax 720-523-6037 www.adcogov.org

COUNTY BOARD OF EQUALIZATION

STIPULATION (As to Tax Year(s) <u>2020</u> Actual Value(s))

- I.The property subject to this Stipulation is:
Schedule No. (S): R0134551Parcel N0.(S)01823-08-4-15-032
- 2. The subject property is classified as a <u>Residential</u> property.
- 3. The County Assessor originally assigned the following actual value to the subject property for tax year(s) <u>2020</u>:

Land	\$70,000
Improvements	\$606,786
Total	\$676,786

4. The Adams County Assessor has reviewed this file and agrees to make the following adjustment to the valuation for the subject property for tax year(s) ______:

Land	\$70,000
Improvements	\$303,393
Total	\$373.393

5. By entering into this agreement, the Petitioner understands that they are giving up rights to further appeal of the value of this property for tax year(s) 2020.

DATED this: 4-16-21

Assessor Reputsentative Adams County Assessor's Office

ASSESSOR'S RECOMMENDATION BOARD OF COUNTY COMMISSIONERS

			D 1.11	04000 00 4 45 000			
		lo: R0134551		01823-08-4-15-032			
		ar: 2020	Date Filed :	02.19.2021			
		ty : Mario Godoy					
		ss : 5640-5644 Bowen Cou					
		ty : Commerce City		CO, 80022			
Propert		n: SUB:BOWEN SUBD AMENDED				H S 65 FT TH E 200 F	T TO BEG
TYPE	000	PETITIONER'S REQUES		ASSESSOR'S ASSIC		ORIGINAL TAX	WARRANT
	CODE	Actual Value	Assessed Value	Actual Value	Assessed Value		
REAL	100	L: \$70,000	\$5,005			A. Ratio	7.15%
		l: \$200,000	\$14,300			Mill Levy	90.095
	TALS :	\$270,000	\$19,305	\$676,786	\$48,390	Original Tax	\$4,359.71
Petition	er's Stat	ement :					
	ject prop	perty is a two unit (duplex) pived from partial complete			frooms and 7 tot	al bathrooms. ٦	ſhe
Actio							
The inte	erior and	exterior of the subject was	s inspected on Fe	ebruary 11, 2021 at ab	out 9am with th	e owner. The h	ome is
about 5	0% comp	lete. The exterior is not co	mplete missing g	gutters, porches, patio	os, decks, concre	te work, final gr	ade,
landsca	ping and	needs new paint. The inte	rior has studs, sc	me electrical, no plun	nbing and no hea	at. The property	has been
	-	nany years therefore some		•	-		
•		tos have been uploaded to	•	•			
	nor prio nmenda	•					
Upon fur	ther revie	ew, a reduction in value appe	ears warranted.				
				MMENDED ADJUSTME			
TYPE	OCC	ASSESSOR'S ASSIG	NED VALUE	RECOMMEND	ED VALUE	REVISED TAX	WARRANT
	CODE	Actual Value	Assessed Value	Actual Value	Assessed Value	Tax Refund	
		L	ĆE 00E	L. ĆZO 000	¢E 010		C1 0F4 17

\$70,000 \$5,005 L: \$70,000 \$5,010 \$1,954.17 L: REAL 100 \$606,786 \$43,385 I: \$303,393 \$21,690 **Revised Tax** 1: TOTALS : \$676,786 \$48,390 \$373,393 \$26,700 \$2,405.54

Eric 7 Norberg

Eric | Norberg Residential Appraiser III, Adams County Assessor's Office Colorado Licensed Appraiser AL01323002

April 16, 2021 Date

PETITION FOR ABATEMENT OR REFUND OF TAXES

County: ADAMS			Date F (Use Ar	Received 2/19/2	2021 ners' Date Stamp)
Section I: Petitioner, pl	ease complete Sec	tion I only.		·	
Date:					
Month Day	Year				
Petitioner's Name: MAI	RIO GODOY				-
Petitioner's Mailing Addre		CE CITY CO 80)022		
O !!					
City or Tow		State		Zip Code	
R0134551		5640 BO	WAN COURT	L DESCRIPTION O	F PROPERTY
		· · · · · ·	· · · · · · · · · · · · · · · · · · ·	-	
Petitioner requests an aba above property for propert describe why the taxes ha levying, clerical error or ov	tement or refund of y tax year(s) <u>1</u> ve been levied erro ervaluation. Attach	the appropriate to and <u>12020</u> neously or illegally additional sheets	axes and states the are incorrect for , whether due to if necessary.)	nat the taxes asses or the following rea erroneous valuation	sed against the sons: (Briefly n, irregularity in
)		100		
		070 201	2-20		
Petitioner's estimate of v	/alue: \$ <u>-</u>	270,00	20-) and \$_	Value	. ()
		Value /	Year	Value	Year .
declare, under penalty of or statements, has been p rue, correct, and complete	repared or examine	id by me, and to th	ie best of my know	wledge, informatio	and belief, is
Maro		Davtin	ne Phone Numbe	and da	5-626
Petitioner's	Signature	Email			
3y Agent's Si	gnature*	Daytin	he Phone Number	· ()	
rinted Name:					
Letter of agency must be atta					
the Board of County Commissi lenies the petition for refund or a o the provisions of § 39-2-125. (oners, pursuant to § 39- abatement of taxes in wh	10-114(1), C.R.S., or i	the Property Tax Adm tioner may appeal to I	he Board of Assessme	39-2-116, C.R.S., nt Appeals pursuant
Section II:		SOR'S Recomi (For Assessor's Use			
-	Tax Year	_	Та	x Year	
Actual	Assessed	Tax	Actual	Assessed	<u>Tax</u>
Original					
On marked					
Corrected	······	<u> </u>			•
bate/Refund				<u> </u>	
Assessor recommand	is approval as out	lined above.			
the request for abatement is ba rotest to such valuation has be	ased upon the grounds o en filed and a Notice of f	of overvaluation, no ab Determination has bee	atement or refund of t n mailed to the taxpay	axes shall be made if a rer, § 39-10-114(1)(a)(f	n objection or (D), C.R.S.
ax year: Protest?	No No	🗌 Yes (if a prot	est was filed, please	attach a copy of the l	40D.)
ax year: Protest?	No No	🗋 Yes (if a prot	est was filed, please	attach a copy of the i	NOD.)
Assessor recommend	Is denial for the fo	llowing reason(s):		
			Asses	sor's or Deputy Asses	sor's Signature

÷

ŧ

15-DPT-AR No. 920-66/16

Ł

FOR ASSESSORS AND COUNTY COMMISSIONERS USE ONLY (Section III of Section IV must be completed)

÷.

e 20

	Written M		ent of Assess or abatements up to	sor and Petitioner
abatement or r	ons for abatemer refund in an amou	nt or refund and to	County authors settle by written less per tract, pa	orize the Assessor by Resolution No. mutual agreement any such petition for rcel, or lot of land or per schedule of personal
				d tax abatement/refund of:
		x Year		
	Actual	Assessed	Tax	
Original _				
Corrected _				
Abate/Refund		· · · · · · · ·		
		lude accrued interest, Freasurer for full paym		issociated with late and/or delinquent lax payments, if
Petitioner's Signa	iturə		Date	
Assessor's or Dep	puty Assessor's Sig	nature	Date	1000-000
				The particular of the Addition
WHEREAS, the	ed if Section III does a County Commis	ssioners of	c	imussioners County, State of Colorado, at a duly and lawfully ling there were present the following members:
with notice of s	uch meeting and	an opportunity to	be present havir	ng been given to the Petitioner and the Assesso
	and the second se			(being presentnot present) and
				entnot present), and WHEREAS, the said
County Commis	ssioners have ca SOLVED that the	refully considered e Board (agrees	the within petitic does not agree,	on, and are fully advised in relation thereto,) with the recommendation of the Assessor, th an abatement/refund as follows:
Year As	sessed Value	Taxes Abate/Refund	-	
			Chairper	son of the Board of County Commissioners' Signature
	forementioned cc	County C	lerk and Ex-Offic	cio Clerk of the Board of County Commissioners
	oceedings of the	ounty, do hereby o Board of County	ertify that the ab	ove and foregoing order is truly copied from the
ecord of the pr		Board of County	ertify that the ab Commissioners.	ove and foregoing order is truly copied from the d the seal of said County
ecord of the pr		Board of County	ertify that the ab Commissioners. hand and affixed	
ecord of the pr	HEREOF, I have	Board of County	ertify that the ab Commissioners.	d the seal of said County
ecord of the pr N WITNESS W	/HEREOF, I have	Board of County -	ertify that the ab Commissioners. • hand and affixed Year	County Clerk's or Deputy County Clerk's Signature
ecord of the pr N WITNESS W	/HEREOF, I have	Board of County -	ertify that the ab Commissioners. • hand and affixed Year	d the seal of said County
record of the pr N WITNESS W his Note: Abatements	/HEREOF, I have day of greater than \$10.000	Board of County e hereunto set my Month per schedule, per yea	ertify that the ab Commissioners, hand and affixed Year ar, must be submitted	d the seal of said County County Clerk's or Deputy County Clerk's Signature fin duplicate to the Property Tax Administrator for review. Administrator
record of the pr IN WITNESS W this Note: Abatements Section V: The action of th	/HEREOF, I have day of greater than \$10.000	Board of County e hereunto set my Month per schedule, per yes Action of the F (For all aba ty Commissioners	ertify that the ab Commissioners. hand and affixed Year ar, must be submitted Property Tax tements greater the s, relative to this (d the seal of said County County Clerk's or Deputy County Clerk's Signature d in duplicate to the Property Tax Administrator for review. Administrator an \$10,000)
record of the pr IN WITNESS W this Note: Abatements Section V: The action of th	/HEREOF, I have day of greater than \$10.000	Board of County e hereunto set my Month per schedule, per yes Action of the F (For all aba ty Commissioners	ertify that the ab Commissioners. hand and affixed Year ar, must be submitted Property Tax tements greater the s, relative to this (d the seal of said County County Clerk's or Deputy County Clerk's Signature in duplicate to the Property Tax Administrator for review. Administrator an \$10,000) petition, is hereby

15-DPT-AR No. 920-68/17

Ken Musso Assessor



Assessor's Office 4430 South Adams County Parkway 2nd Floor, Suite C2100 Brighton, CO 80601-8201 Phone 720-523-6038 Fax 720-523-6037 www.adcogov.org

COUNTY BOARD OF EQUALIZATION	
------------------------------	--

STIPULATION (As to Tax Year(s) ______ Actual Value(s))

- The property subject to this Stipulation is: Schedule No. (S): R0114765 Parcel N0.(S) 1573-16-2-01034
- 2. The subject property is classified as a Agricultural property.
- The County Assessor originally assigned the following actual value to the subject property for tax year(s) <u>2018</u>:

Land	\$420,000
Improvements	\$365,183
Total	\$785,183

4. The Adams County Assessor has reviewed this file and agrees to make the following adjustment to the valuation for the subject property for tax year(s) 2018 :

Land	\$11,690
Improvements	\$365,183
Total	\$376,873

 By entering into this agreement, the Petitioner understands that they are giving up rights to further appeal of the value of this property for tax year(s) 2018.

DATED this: April 21, 2021



Jeremy DN: cnm.le Maldonado c=US Date: 2021.04.21 09:23:57 -06:00 Assessor Representative

Assessor Representative Adams County Assessor's Office

ASSESSOR'S RECOMMENDATION FOR ABATEMENT

Parcel #	1573-16-2-01-034		<u>Account #</u>	R0114765	
Owner's name:			<u>Representative</u>	/Agent:	
Gerbrandt, Gordon E. and					
Gerbrandt, Karen R.					
15055 Tejon St.					
Broomfield, CO 80023					
Residential					
YEAR		<u>2018</u>			
		<u>ACTUAL</u>	ASSESSED		
		VALUE	VALUE		
IMPROVEMENT VALUE		\$364,003.00	\$28,974.64	ļ	
OUTBUILDINGS VALUE		\$1,180.00	\$84.37	,	
LAND VALUE		\$420,000.00	\$30,030.00)	
TOTAL VALUE		\$785,183.00	\$59,089.01		
MILL LEVY			119.58		
TAX LIABILITY			\$7,065.86	i	
<u>Agricultural</u>					
AFTER ADJUSTMENTS					
YEAR		<u>2019</u>			
		ACTUAL	ASSESSED		
		VALUE	VALUE		
IMPROVEMENT VALUE		\$364,003.00	\$28,974.64	Ļ	
OUTBUILDINGS VALUE		\$1,180.00	\$342.20)	
LAND VALUE		\$11,690.00	\$3,390.10)	
TOTAL VALUE		\$376,873.00	\$32,706.94	ļ	
MILL LEVY			119.58	6	
TAX LIABILITY			\$3,911.10)	
REFUND			\$3,154.77		
SITUATION:					
Owner claiming land should	be classified as Agric	ultural.			
ACTION					
ACTION:				11	
Changed land classfication fr	om Residential to Ag	ricultural. Docum	ientation provid	ded.	
Supervisor Approval:			Appraiser: ler	emy Maldonado	
Sapervisor Approval					
Date:			Date: <u>4/20/20</u>	<u>)21</u>	
			<u> </u>		

Adams County Assessor

sessor recommends denial T-AR No. 920-08/11	AbstanRefund	Section II: Assessor's Recommendation For Assessor's Use Owy) Tax Year Tax Year Original Hassessed	"Letter of Agency must be attached when petition is submitted by an agent. If the Board of County Commissionen, pursuant to § 39-10-114(1), C.R.S., or the Property Tax Administentor, pursuant to § 39-2-116, C.R.S., denies the publics for relation or abstement of terms in whole or in pert, the Pottioner may appeal to the Board of Agenetiment Appeals pursuant to the provisions of § 39-2-125, C.R.S., within they days of the entry of any such decision, § 39-10-114.5(1), C.R.S.	vin the second degree	Petitioner requests an abstement or refund of the appropriats taxes and states that the taxes assessed against the above property for the property tax year 2006 are incorrect for the following reasons: (Briefly describe why the taxes have been levied erroreously or litegally, whether due to erroneous valuation, irregularity in levying, derical error, or overvaluation. Attach additional sheets if necessary.) Petitioner's estimate of value: $425322(2016)$	OLS 7-3/620/034 5055 TU	22	Section I: Petitioner, please complete Section I only. Date: <u>1000000000000000000000000000000000000</u>	County:
); Anseessor's or Dapudy Asiassor's Bigmakire	Memori or refund of taxes shall be made if an objection or protest to the texpeyer, § 35-10-114(1)(a)(0)), C.R.S.	ndition	e he Property Tax Administrator, pursuant to § 39-2-116, C.R.S., fond may appeal to the Board of Anternanti Appeals pursuant in decision, § 39-10-114.5(1), C.R.S.	s, that this petition, together with any scoompanying achibits and to the best of my knowledge, information, and belief, is alloytime Phone Number (203), 9/3-69/2 Daytime Phone Number (220), 9/3-25-23/4	unce and states that the taxes assessed against the med for the following reasons: (Briefly deacribe why a to enoneous valuation, irregularity in levying, eaary.) deary.)	15055 TI Jan St. Richard Control of Property 100	Stan St. Ball Bar Bar 3	randt	Dete Received (Lee Assessor's or Commissioners' Date Stamp)

÷. 11

-

FOR ASSESSORS AND COUNTY COMMISSIONERS USE ONLY (Section III or Section IV must be completed) Every petition for abatement or refund field pursuent to § 38-10-114, C.R.S. shall be acted upon pursuant to the provisione of this section by the Board of County Commissioners or the Assessor, as appropriate, within aix months of the date of filing such petition, § 39-1-113(1.7), C.R.S.

Section III: Written	Mutual Assessment of Assessmu and Butlifonau	
SCHOOL STREET	Mutual Agreement of Assessor and Petitioner (Only for abatements up to \$10,000)	
The Commissioners of to review petitions for abatem abatement or refund in an an property, in accordance with	County suthorize the Assessor by Resp nent or refund and to settle by written mutual agreement any suc nount of \$10,000 or less per tract, percet, or lot of land or per set \$20.4 July 4.5 or less	h petition for
	y 39-1-113(1.5), C.R.S. er mutually agree to the values and tax abatement/refund of	
	er mutually agree to the values and tax abatement/refund on Tax Yeer	
Actual	Ananani In	
Original		
Abeta/Refund		
Note: The total tax amount does not applicable. Planes contact the Coun	Include accrued interest, penalties, and fees associated with late and/or delinger by Treasurer for full payment information,	ent tax paymente, V
Petitioner's Signature	Date	
Assessor's or Deputy Assessor's I	Signuture Date	
Section IV: Nuet be completed if Section III de	Decision of the County Commissioners	
WHEREAS, the County Com	missioners of County, State of Colorado,	it a duly and lewfully
called regular meeting held of	n / / /	following members:
ی ویلی منبط است میشوندین (میشو ماندهای و از مشقلات با میشود.		
with notice of such meeting a	nd an opportunity to be organit having been given to the Patitic	ner and the Assesso
	nd an opportunity to be present having been given to the Petitio (being present)	
of said County and Assessor	(being prese	il-not present) and
of said County and Assessor, Petitioner	Name (being present-not present), and WH	i s-not present) and EREAS, the said
of said County and Assessor Petitioner	(being prese	Il-not present) and EREAS, the said relation thereto, of the Assessor,
of said County and Assessor Petitioner County Commissioners have NOW BE IT RESOLVED that and that the petition be (appro-	(being present-not present), and WH carefully considered the within petition, and are fully advised in the Board (agrees-does not agree) with the recommendation roved-approved in part-denied) with an abetement/refund as	Il-not present) and EREAS, the said relation thereto, of the Assessor,
of said County and Assessor Petitioner County Commissioners have NOW BE IT RESOLVED that and that the petition be (appro-	(being present-not present), and WH carefully considered the within petition, and are fully advised in the Board (agrees-does not agree) with the recommendation roved-approved in part-denied) with an abatement/refund as Taxes AbateRetard	il—not present) and EREAS, the said relation thereto, of the Assessor, follows:
of said County and Assessor PetitionerNa County Commissioners have NOW BE IT RESOLVED that and that the petition be (appro-	(being present-not present), and WH carefully considered the within petition, and ere fully advised in the Board (agrees-dose not agree) with the recommendation roved-approved in part-denied) with an abetement/refund as Tunes AbeteRefund Chairperson of the Board of County Con	If-not present) and EREAS, the said relation thereto, of the Assessor, follows: unlesioners' Eigneture
of said County and Assessor Petitioner	(being present-not present), and WH carefully considered the within petition, and are fully advised in the Board (agrees-does not agree) with the recommendation roved-approved in part-denied) with an abatement/refund as Taxes AbateRetard	EREAS, the said relation thereto, of the Assessor, follows: unlesioners' Eignature punty Commissioner
of said County and Assessor Petitioner County Commissioners have NOW BE IT RESOLVED that and that the petition be (apport Year Assessed Value , in and for the aforementioned record of the proceedings of the IN WITNESS WHEREOF, I have	(being present-not present), and WH carefully considered the within petition, and are fully advised in the Board (agrees-does not agree) with the recommendation roved-approved in part-denied) with an abatement/refund as Taxes AbateRetund Charperson of the Board of County Con County Clerk and Ex-Officio Clerk of the Board of Co I county, do hereby certify that the above and foregoing order is	EREAS, the said relation thereto, of the Assessor, follows: unlesioners' Eignature punty Commissioner
of said County and Assessor Petitioner	(being present-not present), and WH carefully considered the within petition, and are fully advised in it the Board (agrees-does not agree) with the recommendation roved-approved in part-denied) with an abelement/refund as Texes Abelefield Charperson of the Board of County Con County Clerk and Ex-Officio Clerk of the Board of Co I county, do hereby certify that the above and foregoing order is the Board of County Commissioners.	EREAS, the said relation thereto, of the Assessor, follows: unlesioners' Eignature punty Commissioner
of said County and Assessor Petitioner	(being present-not present), and White Carefully considered the within petition, and are fully advised in it the Board (agrees-does not agree) with the recommendation roved-approved in part-denied) with an abatement/refund as Taxes Abatement/refund Chatrperson of the Board of County ConCounty Clerk and Ex-Officio Clerk of the Board of County ConCounty Clerk and Ex-Officio Clerk of the Board of County con the Board of County Conty Clerk and Ex-Officio Clerk of the Board of County that the above and foregoing order is the Board of County Commissioners. ave hereunto set my hand and affixed the seal of said County	II-not present) and EREAS, the said relation thereto, of the Assessor, follows: missioners' Stansture punty Commissioner truly copied from the
of said County and Assessor Petitioner	Name (being present-not present), and WH carefully considered the within petition, and are fully advised in the Board (agrees-does not agree) with the recommendation roved-approved in part-denied) with an abatement/refund as Taxes Abate/Refund Chatrperson of the Board of County Con County Clerk and Ex-Officio Clerk of the Board of Co county, do hereby certify that the above and foregoing order is the Board of County Commissioners. ave hereunto set my hand and affixed the seal of said County Month Year	IS-not present) and EREAS, the said relation thereto, of the Assessor, follows: unissioners' Signature punty Commissioner truly copied from the
of said County and Assessor Petitioner	(being present-not present), and WH carefully considered the within petition, and are fully advised in the Board (agrees-does not agree) with the recommendation roved-approved in part-denied) with an abatement/refund as Taxes Abate/Refund Chaliperson of the Board of County Con County Clerk and Ex-Officio Clerk of the Board of Co County, do hereby certify that the above and foregoing order is the Board of County Commissioners. ave hereunto set my hand and affixed the seal of said County Month Year County Clerk's or Deputy Co	IS-not present) and EREAS, the said relation thereto, of the Assessor, follows: unissioners' Signature punty Commissioner truly copied from the
of said County and Assessor Petitioner	(being present-not present), and WH carefully considered the within petition, and are fully advised in it the Board (agrees-does not agree) with the recommendation roved-approved in part-denied) with an abatement/refund as Taxes Abate/Refund Taxes Abate/Refund Charperson of the Board of County Con County Clerk and Ex-Officio Clerk of the Board of Co County Clerk and Ex-Officio Clerk of the Board of Co County Clerk and Ex-Officio Clerk of the Board of Co County Clerk and Ex-Officio Clerk of the Board of Co County Clerk and Ex-Officio Clerk of the Board of Co County Clerk and and affixed the seal of said County Month Year County Clerk's or Deputy Co 000 per schedule, per year, must be subritted in duplicate to the Property Tax A Action of the Property Tax Administrator (For nil abatements greater than \$16,000)	IS-not present) and EREAS, the said relation thereto, of the Assessor, follows: unissioners' Signature punty Commissioner truly copied from the
of said County and Assessor Petitioner	(being present-not present), and WH carefully considered the within petition, and are fully advised in it the Board (agrees-does not agree) with the recommendation roved-approved in part-denied) with an abatement/refund as Taxes Abate/Refund Taxes Abate/Refund Charperson of the Board of County Con County Clerk and Ex-Officio Clerk of the Board of Co County Clerk and Ex-Officio Clerk of the Board of Co County Clerk and Ex-Officio Clerk of the Board of Co I county, do hereby certify that the above and foregoing order is the Board of County Commissioners. ave hereunto set my hand and affixed the seal of said County 	IS-not present) and EREAS, the said relation thereto, of the Assessor, follows: unlesioners' Signature bunty Commissioner truly copied from the anty Clerk's Signature dministrator for review.
of said County and Assessor Petitioner	(being present-not present), and WH carefully considered the within petition, and are fully advised in it the Board (agrees-does not agree) with the recommendation roved-approved in part-denied) with an abatement/refund as Taxes Abate/Refund Taxes Abate/Refund Charperson of the Board of County Con County Clerk and Ex-Officio Clerk of the Board of Co County Clerk and Ex-Officio Clerk of the Board of Co County Clerk and Ex-Officio Clerk of the Board of Co County Clerk and Ex-Officio Clerk of the Board of Co County Clerk and Ex-Officio Clerk of the Board of Co County Clerk and and affixed the seal of said County Month Year County Clerk's or Deputy Co 000 per schedule, per year, must be subritted in duplicate to the Property Tax A Action of the Property Tax Administrator (For nil abatements greater than \$16,000)	IS-not present) and EREAS, the said relation thereto, of the Assessor, follows: unlesioners' Signature bunty Commissioner truly copied from the anty Clerk's Signature dministrator for review.
of said County and Assessor Petitioner	(being present-not present), and WH carefully considered the within petition, and are fully advised in it the Board (agrees-does not agree) with the recommendation roved-approved in part-denied) with an abatement/refund as Taxes Abate/Refund Taxes Abate/Refund Charperson of the Board of County Con County Clerk and Ex-Officio Clerk of the Board of Co County Clerk and Ex-Officio Clerk of the Board of Co County Clerk and Ex-Officio Clerk of the Board of Co I county, do hereby certify that the above and foregoing order is the Board of County Commissioners. ave hereunto set my hand and affixed the seal of said County 	IS-not present) and EREAS, the said relation thereto, of the Assessor, follows: unlesioners' Signature bunty Commissioner truly copied from the anty Clerk's Signature dministrator for review.

PETITION FOR ABATEMENT OR REFUND OF TAXES

County: ADAMS

Date Received (Use Assessor's or Commissioners' Date Stamp)

Section I: Petitioner, please complete Section I only.

Date: 5/3/2021 Month Day Year

Petitioner's Name: ADAMS COUNTY ON BEHALF OF THE PROPERTY OWNER Petitioner's Mailing Address: AURORA URBAN RENEWAL AUTHORITY

City or Town	State	Zip Code	
SCHEDULE OR PARCEL NUMBER(S)	PROPERTY ADDRESS OR LEG	SAL DESCRIPTION OF PROPERTY A PKWY STE 2300	

Petitioner requests an abatement or refund of the appropriate taxes and states that the taxes assessed against the above property for the property tax year 2020 are incorrect for the following reasons: (Briefly describe why the taxes have been levied erroneously or illegally, whether due to erroneous valuation, irregularity in levying, clerical error, or overvaluation. Attach additional sheets if necessary.)

Petitioner's estimate of value:

_____0____ (_____) Value Year

I declare, under penalty of perjury in the second degree, that this petition, together with any accompanying exhibits or statements, has been prepared or examined by me, and to the best of my knowledge, information, and belief, is true, correct, and complete.

	Daytime Phone Number (720) 523-6038
Petitioner's Signature	Email
By	Davtime Phone Number ()
Agent's Signature*	Email

*Letter of agency must be attached when petition is submitted by an agent.

If the Board of County Commissioners, pursuant to § 39-10-114(1), C.R.S., or the Property Tax Administrator, pursuant to § 39-2-116, C.R.S., denies the petition for refund or abatement of taxes in whole or in part, the Petitioner may appeal to the Board of Assessment Appeals pursuant to the provisions of § 39-2-125, C.R.S., within thirty days of the entry of any such decision, § 39-10-114.5(1), C.R.S.

Section II:			Recommendation sessor's Use Only)	
		x Year		
	Actual	Assessed	Tax	
Original _				
Corrected _				
Abate/Refund				
Assessor r	ecommends app	roval as outline	d above.	
			ervaluation, no abatement or refund of taxes shall be made if an o mination has been mailed to the taxpayer, § 39-10-114(1)(a)(I)(D)	
Tax year:	_ Protest? 🔲 No	🖾 Yes (If a pro	otest was filed, please attach a copy of the NOD.)	
Assessor r	ecommends den	lal for the follow	ving reason(s):	

FOR ASSESSORS AND COUNTY COMMISSIONERS USE ONLY (Section III or Section IV must be completed) or refund filed pursuant to \$ 39-10-114. C.B.S. shall be acted upon oursulate to the pro-

¥

÷.

		(Only for	r abatements up	to \$10,000)
abatement or m	ons for abateme efund in an amo	ent or refund and to punt of \$10,000 or k 39-1-113(1.5), C.R	settle by writte ess per tract, p	horize the Assessor by Resolution No. on mutual agreement any such petition for arcel, or lot of land or per schedule of personal
The Assessor	and Petitioner	mutually agree to	the values a	nd tax abatement/refund of:
	T	ax Year		
	Actual	Assessed	Tax	
Original				
Corrected				
Abate/Refund				
		clude accrued interest, p Treasurer for full paymi		s associated with late and/or delinquent lax payments, if
Petitioner's Signa	ture		Date	
Assessor's or Dep	outy Assessor's S	gnalure	Date	
	neeting held on		_, at which me	County, State of Colorado, at a duly and lawfully eting there were present the following members:
		Monan Day real		
	the second se		Name	ing been given to the Petitioner and the Assessor (being presentnot present) and
Petilioner	Nam	•	(being pre	sentnot present), and WHEREAS, the said
NOW BE IT RE	ssioners have c SOLVED that the	arefully considered ne Board (agrees	does not agre	tion, and are fully advised in relation thereto, e) with the recommendation of the Assessor, with an abatement/refund as follows:
Year As	sessed Value	Taxes Abate/Refund	7	
			Chairp	erson of the Board of County Commissioners' Signature
			ertify that the a	fficio Clerk of the Board of County Commissioners above and foregoing order is truly copied from the s.
N WITNESS W	HEREOF, I hav	ve hereunto set my	hand and affix	ed the seal of said County
his	day of	Month	Year	
	7			County Clerk's or Deputy County Clerk's Signature
lote: Abatements	greater than \$10.00	10 per schedule, per yea	r. must be submit	ted in duplicate to the Property Tax Administrator for review.
	84.non			
Section V:		Action of the F (For all abai	tements greater	x Administrator han \$10,000)
	e Board of Cou	nty Commissioners	, relative to thi	s petition, is hereby
and a second	Approved in p	part \$	🛛	Denied for the following reason(s):

15-DPT-AR No. 920-66/17

			BOARD OF COU				
		R0095605	0.000.000.000	0182334425004			
	on Year :			: May 3, 2021			
		AURORA URBAN RENEWA					
		15151 A ALAMEDA PKWY		60			
		AURORA 15151 A ALAMEDA PKWY	State :				
	OCC	PETITIONER'S REQUES		ASSESSOR'S ASSI	SNED VALUES	1	
TYPE	CODE	Actual Value	Assessed Value	Actual Value	Assessed Value	ORIGINAL TA	X WARRANT
-		L: 1. And Anna States	Sector States	L: \$105,311		A. Ratio	29.009
REAL		l: 1		1: \$0	\$0	Mill Levy	118.00
	TALS :	\$0	\$0	\$105,311	\$30,540	Original Tax	\$3,604
etition	er's Stat	ement :	The second second		14. 100 COL 1996	Marchine States	1. A
Situa	tion :	nt 00067270 ACCOUNT STATU					49 ⁴ - 1997 - 1
Situa	<i>tion :</i> C#20190						
<i>Situa</i> PER RE	<i>tion :</i> C#20190						2 ⁻² -2-2-1-2
<i>Situa</i> PER RE	<i>tion :</i> C#20190						7 1
<i>Situa</i> PER RE	<i>tion :</i> C#20190						
<i>Situa</i> PER RE	<i>tion :</i> C#20190						
<i>Situa</i> PER RE	<i>tion :</i> C#20190						
Situa PER RE Actio	<i>tion :</i> C#20190	00067270 ACCOUNT STATU					
Situa PER RE Actio Recor	tion : C#20190 n : mmenda	00067270 ACCOUNT STATU	IS CHANGED FR	OM TAXABLE TO EXEM			
Situa PER RE Actio Recor	tion : C#20190 n : mmenda	00067270 ACCOUNT STATU	IS CHANGED FR	OM TAXABLE TO EXEM			
Situa PER RE Actio Recor	tion : C#20190 n : mmenda	00067270 ACCOUNT STATU tion : her review, a reduction in v	IS CHANGED FRO alue appears wa	OM TAXABLE TO EXEM	PT AS OF 8/16/1		
Situa PER RE Actio Recon	tion : C#20190 n : mmenda	00067270 ACCOUNT STATU tion : her review, a reduction in v	IS CHANGED FRO alue appears wa	DM TAXABLE TO EXEM	РТ AS OF 8/16/1		
Situa PER RE Actio Recor	tion : C#20190 n : mmenda pon furt	00067270 ACCOUNT STATU tion : her review, a reduction in v	IS CHANGED FRO alue appears wa	OM TAXABLE TO EXEM	РТ AS OF 8/16/1	9.	
Situa PER RE Actio Recor U	tion : C#20190 n : mmenda pon furt	00067270 ACCOUNT STATU tion : her review, a reduction in v ASSESSOR'S ASSIG Actual Value L: \$105;311	IS CHANGED FR alue appears wa ASSESSOR'S RECO NED VALUE	DM TAXABLE TO EXEM arranted. MMENDED ADJUSTMEN RECOMMENDE Actual Value L: \$0	PT AS OF 8/16/1 IT ID VALUE	9. REVISED TAX	
Situa PER RE Actio Recon U TYPE REAL	tion : C#20190 n : mmenda pon furt	00067270 ACCOUNT STATU tion : her review, a reduction in v ASSESSOR'S ASSIG Actual Value	IS CHANGED FRO alue appears wa ASSESSOR'S RECO NED VALUE Assessed Value	DM TAXABLE TO EXEM arranted. MMENDED ADJUSTMEN RECOMMENDE Actual Value L: \$0	PT AS OF 8/16/1	9. REVISED TAX	WARRANT

May 3, 2021 Date

.

Certified General Appraiser

Appraiser

Tax Exempt Portion

Ken Musso Assessor



Assessor's Office 4430 South Adams County Parkway 2nd Floor, Suite C2100 Brighton, CO 80601-8201 Phone 720-523-6038 Fax 720-523-6037 www.adcogov.org

BOARD OF COUNTY COMMISSIONERS

STIPULATION (As to Tax Year(s) <u>2019/2020</u> Actual Value(s))

- 1.The property subject to this Stipulation is:
Schedule No. (S): R0189787Parcel N0.(S)01823-35-2-38-041
- 2. The subject property is classified as a Residential property.
- 3. The County Assessor originally assigned the following actual value to the subject property for tax year(s) <u>2019/2020</u>:

Land	\$141,000
Improvements	\$430,204
Total	\$571,204

4. The Adams County Assessor has reviewed this file and agrees to make the following adjustment to the valuation for the subject property for tax year(s) <u>2019/2020</u>:

Land	\$141,000
Improvements	\$334,000
Total	\$475,000

5. By entering into this agreement, the Petitioner understands that they are giving up rights to further appeal of the value of this property for tax year(s) 2019/2020.

DATED this: April 16, 2021

Petitioner's Representati

Jennifer Palermo Digitally signed by Jennifer Palermo DN: cn=Jennifer Palermo, o. ou, email=palermo@adcogov.org, c=US ______ Date: 2021.04.16 11:58:37 -06'00'

Assessor Representative Adams County Assessor's Office

							MMENDATION OMMISSIONERS			
		R018978	7				23-35-2-38-041			
	on Year :				Date Filed	Apri	12, 2021			
			J BONNEFOI							
		11258 E AURORA	-		Ctata					
			25TH DR AUR	DRA CO	State	0				
	OCC		ITIONER'S REQ			1	ASSESSOR'S ASSI	GNED VALUES		
TYPE	CODE		Actual Value		essed Value		Actual Value	Assessed Valu	ORIGINAL T	AX WARRANT
DEAL	100	L:				L:	\$141,000	\$10,08) A. Ratio	7.15%
REAL	100	1:				1:	\$430,204		Mill Levy	177.605
	TALS :		\$475,0	00	\$33,960		\$571,204	\$40,84) Original Tax	\$7,253.39
	ner's Stat		une 2018 for \$							
Situa Actio			information							
Situa Actio Review	n : ed June 2	2018 sale	information							
Situa Actio Review Reco	n : ed June 2 mmenda	2018 sale tion :		value	Innears Wa	rrante				
Situa Actio Review Reco	n : ed June 2 mmenda	2018 sale tion :	information a reduction in	value a	appears wa	rrante				
Situa Actio Review Reco	n : ed June 2 mmenda	2018 sale tion :					ed.			
Situa Actio Review Review	n : ed June 2 mmenda on furthe	2018 sale tion : r review,		ASSE	SOR'S RECC				REVISED TAX	WARRANT
Situa Actio Review Reco	n : ed June 2 mmenda on furthe	2018 sale tion : r review,	a reduction in ASSESSOR'S AS	ASSES SIGNED	SOR'S RECC	MME	NDED ADJUSTME RECOMMEND	ED VALUE	-	
Situa Actio Review Reco Up	n : ed June 2 mmenda on furthe OCC CODE	2018 sale tion : r review,	a reduction in ASSESSOR'S AS Actual Value	ASSES SIGNED Ass	SOR'S RECC	MME	NDED ADJUSTME RECOMMEND Actual Value	ED VALUE Assessed Valu	e Tax Refund	ł
Situa Actio Review Review Up	n : ed June 2 mmenda on furthe	2018 sale tion : r review,	a reduction in ASSESSOR'S AS	ASSES SIGNED Ass	SOR'S RECC	MME L:	NDED ADJUSTME RECOMMEND	ED VALUE	e Tax Refund	\$1,221.92

Jennifer Palermo

April 23, 2021

Appraiser

Date

				ASSESSOR'S R BOARD OF COUI					
Acco	unt No :	R0189787				3-35-2-38-041			
	on Year :			Date Filed :	April	12, 2021			
			BONNEFOI						
		11258 E 2	5TH DR	_					
		AURORA		State :	CO				
operty Lo			5TH DR AUROR					1	
TYPE	000		IONER'S REQUES		<u> </u>	ASSESSOR'S ASSIG		ORIGINAL TA	X WARRANT
	CODE		ctual Value	Assessed Value		Actual Value	Assessed Value		7 1 5 0/
REAL	100	L: :			L:	\$141,000 \$430,204	\$10,080	A. Ratio Mill Levy	7.15% 177.760
TO	TALS :	1.	\$475,000	\$33,960	1:	\$571,204		Original Tax	\$7,259.72
-	er's Stat	ement ·	Ş473,000	<i>Ş</i> 33,300		<i>,,,,,</i> ,,,,,,,,,,,,,,,,,,,,,,,,,,,,,,,	Ş40,040	Oliginariax	<i>\$1,235.12</i>
			e 2018 for \$47	5.000					
Assesso Situat	r's Repo tion :	rt							
Situat Action	tion :	r <u>t</u> 018 sale ir	formation						
Situat Action Reviewe	tion :	018 sale ir	formation						
Situat Action Reviewe Recor	tion : n : ed June 2 mmenda	:018 sale ir tion :		lue appears war	rante				
Situat Action Reviewe Recor	tion : n : ed June 2 mmenda	:018 sale ir tion :		lue appears war	rante	d.			
Situat Action Reviewe Recor	tion : n : ed June 2 mmenda	:018 sale ir tion :	reduction in va			d. NDED ADJUSTMER			
Situat Action Reviewe Recor	tion : n : ed June 2 mmenda	:018 sale ir tion : r review, a	reduction in va	ASSESSOR'S RECO				REVISED TAX	C WARRANT
Situat Action Reviewe Recor	tion : n : ed June 2 mmenda	018 sale ir tion : r review, a	reduction in va F SSESSOR'S ASSIG	ASSESSOR'S RECO		NDED ADJUSTMEI RECOMMENDE	D VALUE		
Situat Action Reviewe Upc	tion : n : ed June 2 mmenda on furthe OCC CODE	018 sale ir tion : r review, a A	reduction in va F SSESSOR'S ASSIG	ASSESSOR'S RECO NED VALUE Assessed Value	MMEI	NDED ADJUSTMEI RECOMMENDE Actual Value	D VALUE Assessed Value	REVISED TAX Tax Refunc	1
Situat Action Reviewe Recor	tion : n : ed June 2 mmenda on furthe OCC	018 sale ir tion : r review, a	reduction in va F SSESSOR'S ASSIG	ASSESSOR'S RECO	MMEI	NDED ADJUSTMEI RECOMMENDE	D VALUE		\$1,222.99

Jennifer Palermo

April 23, 2021

Appraiser

Date

County:	Ada	MS		Date Rec	eived	A DIS	
			a i ana	(Use Asses	eived sor's or Commissio		
Section I: Pe	titioner, please	complete Section	on ronny.		ADA	OFFICE	OF THE
Date:4	th / Day /	Year		0	AUA	MS COUN	e of the Ity assessor
Petitioner's Na	ame: Ca	they	J. B	onneto.	<i>i</i>		
Petitioner's Ma	ailing Address: _	11258	E	25th I	or,	10	<u>-</u>
H	City or Town	L	State		Zip Code	10_	-
CHEDULE OF	PARCEL NUME	BER(S) 8041		TON AU	DESCRIPTION O		G
ROIRC	7787		-FLG	Noac	DER I		
Va bas My Petitioner's e	lue s ed hou. stimate of valu	should off se is 16: <u>\$4</u>	have a Sa 5 2 E 75,000 (a	Year	n 19 4 n 20 Baith	75,00 018,	10
r statements, rue, correct, a Cattha 3y Letter of agency i the Board of Co	has been prep. and complete.	ared or examined nature ture* d when petition is su rs, pursuant to § 39-11	by me, and to the Daytime Email _ Daytime Email _ bmitted by an agent 0-114(1), C.R.S., or th	e Phone Number (Phone Number (e Phone Number (203) 35 04 Z ()	8 - 011 0 MSN § 39-2-116, C.R.	<u>/</u> .com s.
br statements, rue, correct, a Catthey Sy	has been prep and complete.	ared or examined mature ture* d when petition is su rs, pursuant to § 39-11 ement of taxes in who S., within thirty days o Assest	by me, and to the Daytime Email Daytime Email bmitted by an agent 0-114(1), C.R.S., or the le or in part, the Petilis f the entry of any such sor's Recomm	e Phone Number (Concession) e Phone Number (e Phone Number (he Property Tax Adminis oner may appeal to the he decision, § 39-10-114 hendation	strator, pursuant to Board of Assessm	8 - 011 0 MSN § 39-2-116, C.R.	<u>/</u> .com s.
br statements, rue, correct, a Catthey By By f the Board of Co tenies the petition o the provisions of	Agent's Signal Agent's Signal y must be attached ounty Commissionen of § 39-2-125, C.R.3	ared or examined mature ture* d when petition is su rs, pursuant to § 39-11 ement of taxes in who S., within thirty days o Assess (F	by me, and to the Daytime Email _ Daytime Email _ bmitted by an agent 0-114(1), C.R.S., or the le or in part, the Petilis f the entry of any suck	e Phone Number (Phone Number (Phone Number (e Phone Number (he Property Tax Administ oner may appeal to the n decision, § 39-10-114 Dendation Dafy)	strator, pursuant to Board of Assessm .5(1), C.R.S.	8 - 011 0 MSN § 39-2-116, C.R.	<u>/</u> .com s.
A statements, a	Agent's Signal Agent's Signal y must be attached ounty Commissionen of § 39-2-125, C.R.3	ared or examined mature ture* d when petition is su rs, pursuant to § 39-11 ement of taxes in who S., within thirty days o Assest	by me, and to the Daytime Email Daytime Email bmitted by an agent 0-114(1), C.R.S., or the le or in part, the Petilis f the entry of any such sor's Recomm	e Phone Number (Phone Number (Phone Number (e Phone Number (he Property Tax Administ oner may appeal to the n decision, § 39-10-114 Dendation Dafy)	strator, pursuant to Board of Assessm	8 - 011 0 MSN § 39-2-116, C.R.	<u>/</u> .com s.
In statements, rue, correct, a Catthan Sy Letter of agency the Board of Co enies the petition of the provisions of	has been prep and complete. Agent's Signal y must be attached on the commissioner n for refund or abation of § 39-2-125, C.R.S T <u>Actual</u>	ared or examined nature ture* d when petition is su rs, pursuant to § 39-11 ement of taxes in who S., within thirty days o Assess (F rax Year 2019	by me, and to the Daytime Email Daytime Email bmitted by an agent 0-114(1), C.R.S., or the le or in part, the Petitis f the entry of any such sor's Recomm for Assessor's Use C <u>Tax</u>	e Phone Number (Dreb e Phone Number (e Phone Number (e Property Tax Administ oner may appeal to the n decision, § 39-10-114 hendation Dnly) Tax N	adge, informatic 303, 35 01 Z () strator, pursuant to Board of Assessm .5(1), C.R.S. rear 2020	8 -011 3 -011 3 -011 5 39-2-116, C.R. ent Appeals pure	<u>/</u> .com s.
Ar statements, rue, correct, a Catthou V	has been prep and complete. Agent's Signal y must be attached on the commissioner n for refund or abation of § 39-2-125, C.R.S T <u>Actual</u>	ared or examined mature ture* d when petition is su rs, pursuant to § 39-11 ement of taxes in who S., within thirty days o Assess (F ax Year 2019 Assessed	by me, and to the Daytime Email Daytime Email bmitted by an agent 0-114(1), C.R.S., or the le or in part, the Petilis f the entry of any such Sor's Recomm for Assessor's Use C <u>Tax</u>	e Phone Number (Dreb e Phone Number (e Phone Number (e Property Tax Administ oner may appeal to the n decision, § 39-10-114 hendation Dnly) Tax N	adge, informatic 303, 35 01 Z () strator, pursuant to Board of Assessm .5(1), C.R.S. rear 2020	8 -011 3 -011 3 -011 5 39-2-116, C.R. ent Appeals pure	<u>/</u> .com s.
Corrected	has been prep and complete. Agent's Signal y must be attached on the commissioner n for refund or abation of § 39-2-125, C.R.S T <u>Actual</u>	ared or examined mature ture* d when petition is su rs, pursuant to § 39-11 ement of taxes in who S., within thirty days o Assess (F ax Year 2019 Assessed	by me, and to the Daytime Email Daytime Email bmitted by an agent 0-114(1), C.R.S., or the le or in part, the Petilis f the entry of any such Sor's Recomm for Assessor's Use C <u>Tax</u>	e Phone Number (Dreb e Phone Number (e Phone Number (e Property Tax Administ oner may appeal to the n decision, § 39-10-114 hendation Dnly) Tax N	adge, informatic 303, 35 01 Z () strator, pursuant to Board of Assessm .5(1), C.R.S. rear 2020	8 -011 3 -011 3 -011 5 39-2-116, C.R. ent Appeals pure	<u>/</u> .com s.
Corrected a Correct of Contract of Contrac	Agent's Signal Agent's Signal y must be attached ounty Commissionen n for refund or abate of § 39-2-125, C.R.s. <u>Actual</u> see attac	ared or examined mature for examined mature for examined ture* d when petition is su rs, pursuant to § 39-11 ement of taxes in who S., within thirty days o Assess (F Tax Year 2019 Assessed Ched workshe	by me, and to the Daytime Email _ Daytime Email _ Daytime Email _ bmitted by an agent bmitted by an agent b-114(1), C.R.S., or th le or in part, the Petilis f the entry of any such sor's Recomment for Assessor's Use C Tax ets	e Phone Number (Dreb e Phone Number (e Phone Number (e Property Tax Administ oner may appeal to the n decision, § 39-10-114 hendation Dnly) Tax N	adge, informatic 303, 35 01 Z () strator, pursuant to Board of Assessm .5(1), C.R.S. rear 2020	8 -011 3 -011 3 -011 5 39-2-116, C.R. ent Appeals pure	<u>/</u> .com s.
Corrected	has been prep and complete. Agent's Signal y must be attached on the commissione n for refund or abati of § 39-2-125, C.R.S T <u>Actual</u> See attac	ared or examined mature ture* d when petition is su rs, pursuant to § 39-11 ement of taxes in who S., within thirty days o Assessed ched workshe approval as outli	by me, and to the Daytime Email _ Daytime Email _ Daytime Email _ Daytime Email _ britted by an agent 0-114(1), C.R.S., or th le or in part, the Petils 1 the entry of any such sor's Recomm for Assessor's Use C <u>Tax</u> ets ned above.	e Phone Number (Concession of the second s	eage, informatic 303, 35 04 Z C) strator, pursuant to brad of Assessm .5(1), C.R.S. /ear 2020 Assessed	8 011 0 M SIA § 39-2-116, C.R. ent Appeals purs Tax	<u>/</u> .com s.
Assessor i	has been prep and complete. Agent's Signal y must be attached ounty Commissionen n for refund or abate of § 39-2-125, C.R.s. <u>Actual</u> <u>see attac</u>	ared or examined mature for examined mature for examined ture* d when petition is su rs, pursuant to § 39-11 ement of taxes in who S., within thirty days o Assess (F Tax Year 2019 Assessed Ched workshe approval as outling turon the grounds of	by me, and to the Daytime Email _ Daytime Email _ Daytime Email _ bmitted by an agent bmitted by an agent bmitted by an agent britted by an agent cor in part, the Petilis f the entry of any such sor's Recomment for Assessor's Use C Tax ets ets ned above.	e Phone Number (Dreb e Phone Number (e Phone Number (e Property Tax Administ oner may appeal to the n decision, § 39-10-114 hendation Dnly) Tax N	agge, informatic 303, 35 01 Z () strator, pursuant to Board of Assessm .5(1), C.R.S. /ear 2020 Assessed 	an objection or	<u>/</u> .com s.
Corrected abate/Refund	has been prep and complete. Agent's Signal y must be attached ounty Commissionen n for refund or abate of § 39-2-125, C.R.s. <u>Actual</u> <u>see attac</u>	ared or examined mature for examined mature for examined ture* d when petition is su rs, pursuant to § 39-11 ement of taxes in who S., within thirty days o Assess (F Tax Year 2019 Assessed Ched workshe approval as outling turon the grounds of	by me, and to the Daytime Email Daytime Email bmitted by an agent 0-114(1), C.R.S., or the le or in part, the Petilik f the entry of any such cor's Recomm for Assessor's Use C <u>Tax</u> ets ned above.	e Phone Number (Phone Number (Phone Number (e Phone Number (e Property Tax Adminisoner may appeal to the n decision, § 39-10-114 nendation Drily) Tax N <u>Actual</u>	eage, informatic 303, 35 01 Z C) brator, pursuant to brato of Assessm .5(1), C.R.S. fear 2020 Assessed es shall be made if § 39-10-114(1)(a)	s 39-2-116, C.R. s 39-2-116, C.R. ent Appeals purce Tax an objection or (I)(D), C.R.S.	<u>/</u> .com s.
Corrected abste/Refund filte request for such as year:	has been prep and complete. Agent's Signal y must be attached of § 39-2-125, C.R.3 T <u>Actual</u> see attac recommends a abatement is based aluation has been fill	ared or examined mature ture* d when petition is su rs, pursuant to § 39-11 ement of taxes in who S., within thirty days o Assessed Ched workshe ched workshe approval as outli d upon the grounds of ted and a Notice of De	by me, and to the Daytime Email _ Daytime Email _ Daytime Email _ Daytime Email _ bmitted by an agent 0-114(1), C.R.S., or th le or in part, the Petilis f the entry of any such sor's Recomment for Assessor's Use C <u>Tax</u> ets ets ned above. Quervaluation, no aba termination has been	e Phone Number (Concerne Source) e Phone Number (e Phone Number (b concerne) e Property Tax Adminis oner may appeal to the n decision, § 39-10-114 nendation Drivy) Tax N <u>Actual</u> tement or refund of tax mailed to the taxpayer	eage, informatic 303, 35 01 Z () strator, pursuant to Board of Assessm .5(1), C.R.S. fear 2020 Assessed eas shall be made if § 39-10-114(1)(a) tach a copy of the	an objection or (I)(D), C.R.S.	<u>/</u> .com s.
Corrected	has been prep and complete. Agent's Signal y must be attached ounty Commissionen n for refund or abate of § 39-2-125, C.R.3 <u>Actual</u> <u>see attac</u> recommends a abatement is based auation has been fit Protest? Protest?	ared or examined mature for examined mature for examined ture* d when petition is su rs, pursuant to § 39-11 ement of taxes in who S., within thirty days o Assess (F Tax Year 2019 Assessed ched workshe ched workshe approval as outling tupon the grounds of ted and a Notice of De No No	by me, and to the Daytime Email _ Daytime Email _ Daytime Email _ Daytime Email _ bmitted by an agent 0-114(1), C.R.S., or th le or in part, the Petilis f the entry of any such sor's Recomment for Assessor's Use C <u>Tax</u> ets ets ned above. Quervaluation, no aba termination has been	e Phone Number (e Phone Number (e Phone Number (e Phone Number (e Property Tax Adminis oner may appeal to the n decision, § 39-10-114 nendation Daily) Tax N Actual tement or refund of tax mailed to the taxpayer st was filed, please at st was filed, please at	eage, informatic 303, 35 01 Z () strator, pursuant to Board of Assessm .5(1), C.R.S. fear 2020 Assessed eas shall be made if § 39-10-114(1)(a) tach a copy of the	an objection or (I)(D), C.R.S.	<u>/</u> .com s.
Abate/Refund Abate/Refund Tax year:	has been prep and complete. Agent's Signal y must be attached ounty Commissionen n for refund or abate of § 39-2-125, C.R.3 <u>Actual</u> <u>see attac</u> recommends a abatement is based auation has been fit Protest? Protest?	ared or examined mature for examined mature for examined ture* d when petition is su rs, pursuant to § 39-11 ement of taxes in who S., within thirty days o Assess (F Tax Year 2019 Assessed ched workshe ched workshe approval as outling tupon the grounds of ted and a Notice of De No No	by me, and to the Daytime Email _ Daytime Email _ Daytime Email _ bmitted by an agent 0-114(1), C.R.S., or th le or in part, the Petilis f the entry of any such sor's Recomment for Assessor's Use C Tax ets ned above. overvaluation, no aba termination has been Yes (If a prote Yes (If a prote	e Phone Number (e Phone Number (e Phone Number (e Phone Number (e Property Tax Adminis oner may appeal to the n decision, § 39-10-114 nendation Daily) Tax N Actual tement or refund of tax mailed to the taxpayer st was filed, please at st was filed, please at	adge, informatic 303, 35 OH Z C) strator, pursuant to Board of Assessed) (ear 2020 Assessed ess shall be made if \$ 39-10-114(1)(a) tach a copy of the tach a copy of the tach a copy of the	an objection or (I)(D), C.R.S.	<u>/</u> .com s.
Abate/Refund Abate/Refund Tax year:	has been prep and complete. Agent's Signal y must be attached ounty Commissionen n for refund or abate of § 39-2-125, C.R.3 <u>Actual</u> <u>see attac</u> recommends a abatement is based auation has been fit Protest? Protest?	ared or examined mature for examined mature for examined ture* d when petition is su rs, pursuant to § 39-11 ement of taxes in who S., within thirty days o Assess (F Tax Year 2019 Assessed ched workshe ched workshe approval as outling tupon the grounds of ted and a Notice of De No No	by me, and to the Daytime Email _ Daytime Email _ Daytime Email _ bmitted by an agent 0-114(1), C.R.S., or th le or in part, the Petilis f the entry of any such sor's Recomment for Assessor's Use C Tax ets ned above. overvaluation, no aba termination has been Yes (If a prote Yes (If a prote	e Phone Number (Phone Number (Phone Number (e Phone Number (e Phone Number (ne Property Tax Adminis oner may appeal to the ne decision, § 39-10-114 rendation Day Tax N Actual tement or refund of tax mailed to the taxpayer st was filed, please at st was filed, please at st was filed, please at st was filed, please at	adge, informatic 303, 35 OH Z C) strator, pursuant to Board of Assessed) (ear 2020 Assessed ess shall be made if \$ 39-10-114(1)(a) tach a copy of the tach a copy of the tach a copy of the	A and bellet, 8 OII D M SIA \$ 39-2-116, C.R. \$ 39-2-116, C.R. an objection or (I)(D), C.R.S. NOD.) NOD.) NOD.) HOD.) HOD.)	<u>/</u> <u>.</u> S., suant

FOR ASSESSORS AND COUNTY COMMISSIONERS USE ONLY (Section III or Section IV must be completed) Every petition for abatement or refund filed pursuant to § 39-10-114, C.R.S. shall be acted upon pursuant to the provisions of this section by the Board of County Commissioners or the Assessor, as appropriate, within six months of the date of filing such petition, § 39-1-113(1.7), C.R.S.

Section III:	Written Mutual	Agreeme	ent of As	ssessor and	Petitioner	
The Commissioners of _ to review petitions for ab- abatement or refund in a property, in accordance v	n amount of \$10,000	I to settle by or less per	y written m	utual agreeme	r by Resolution nt any such pet or per schedul	ition for
The Assessor and Petit	ioner mutually agree	e to the val	ues and t	ax abatement/	refund of:	
	Tax Year	-			x Year	
Actual	Assessed	Tax		Actual	Assessed	Tax
Original						
Corrected					-	-
Abate/Refund						
Note: The total tax amount doe applicable. Please contact the				sociated with late a	and/or delinquent te	ax payments, if
Petitioner's Signature			Da	te		
Assessor's or Deputy Assess	or's Signature		Da	te		
and the second s						- date
VHEREAS, the County C alled regular meeting he	Commissioners of		Co			
Petitioner County Commissioners h NOW BE IT RESOLVED and the petition be <i>(appn</i>	, that the Board (agree	red the with esdoes n	in petition, ot agree)	and are fully a with the recom	dvised in relation mendation of th	on thereto,
Year Assessed Valu	e Taxes Abate/Re	fund	Year	Assessed Va	ilue Taxe	es Abate/Refund
		ī	Chairperson	of the Board of C	ounty Commissio	mers' Signature
n and for the aforemention	Count oned county, do hereb of the Board of Count	y Clerk and y certify tha ity Commis	Ex-officio at the abov sioners.	Clerk of the Bo e and foregoin	pard of County og order is truly og	Commissioners copied from the
WITNESS WHEREOF						
his day of						
	Month	Year		County Clerk's	or Deputy County	Clerk's Signature
ote: Abatements greater than	\$10,000 per schedule, per	r year, must b	e submitted i	n duplicate to the F	Property Tax Admir	histrator for review.
Section V:	Action of th	e Proper abatements (r	
he action of the Board o	f County Commission	ers, relative	to this ab	atement petitio	n, is hereby	
Approved Approve	Contraction of the contraction of the second				wing reason(s):	1
Secretary's Signal	ure	-	Property Ta	x Administrator's S	lignature	Date



PUBLIC HEARING AGENDA ITEM

DATE OF PUBLIC HEARING: May 25, 2021

SUBJECT: Resolution approving right-of-way agreement between Adams County and Cool Sunshine Land, LLC, for property necessary for the York Street Roadway and Drainage Improvements Project from East 78th Avenue to East 88th Avenue

FROM: Brian Staley, P.E., PTOE, RSP, Director of Public Works

AGENCY/DEPARTMENT: Public Works

HEARD AT STUDY SESSION ON: N/A

AUTHORIZATION TO MOVE FORWARD: VES NO

RECOMMENDED ACTION: That the Board of County Commissioners approves the right-of-way agreement for acquisition of property interests needed for the York Street Improvements Project.

BACKGROUND:

Adams County is in the process of acquiring property interests along the York Street corridor from East 78th Avenue to East 88th Avenue for the York Street Roadway Improvement Project. The intention of this Project is to identify and improve the overall roadway and drainage of York Street. Attached is a copy of the right-of-way agreement between Adams County and Cool Sunshine Land, LLC, for acquisition of property interests in the amount of \$915,000.00. The attached resolution allows the County to acquire ownership of the property interests needed for the use of the public and provide the necessary documents to close on the property.

AGENCIES, DEPARTMENTS OR OTHER OFFICES INVOLVED:

Adams County Public Works, Office of the County Attorney and Adams County Board of County Commissioners.

ATTACHED DOCUMENTS:

Draft resolution Right-of-way agreement

FISCAL IMPACT:

Please check if there is no fiscal impact . If there is fiscal impact, please fully complete the section below.

Fund: 13

Cost Center: 3056

	Object Account	Subledger	Amount
Current Budgeted Revenue:			
Additional Revenue not included in Current Budget:			
Total Revenues:			

	Object Account	Subledger	Amount
Current Budgeted Operating Expenditure:			
Add'l Operating Expenditure not included in Current Budget:			
Current Budgeted Capital Expenditure:	9135	30562101	\$15,000,000
Add'l Capital Expenditure not included in Current Budget:			
Total Expenditures:			\$15,000,000

New FTEs requested:	YES	🛛 NO

Future Amendment Needed:	YES	🛛 NO
--------------------------	------------	------

Additional Note:

BOARD OF COUNTY COMMISSIONERS FOR ADAMS COUNTY, STATE OF COLORADO

RESOLUTION APPROVING RIGHT-OF-WAY AGREEMENT BETWEEN ADAMS COUNTY AND COOL SUNSHINE LAND, LLC, FOR PROPERTY NECESSARY FOR THE YORK STREET ROADWAY AND DRAINAGE IMPROVEMENTS PROJECT FROM EAST 78TH AVENUE TO EAST 88TH AVENUE

WHEREAS, Adams County is in the process of acquiring right-of-way and easements along York Street corridor from East 78th Avenue to East 88th Avenue for the York Street Roadway and Drainage Improvements Project ("Project"); and,

WHEREAS, the intention of this Project is to identify and improve the overall roadway and drainage ("Improvements"); and,

WHEREAS, this right-of-way acquisition is for properties with addresses of 8380 Welby Road and 8390 Welby Road located in the Southwest Quarter of Section 25, Township 2 South, Range 68 West of the 6th Principal Meridian, County of Adams, State of Colorado, and owned by Cool Sunshine Land, LLC ("Parcel RW-239 & RW-241"); and,

WHEREAS, Adams County requires ownership of Parcel RW-239 & RW-241 for construction of the Improvements; and,

WHEREAS, Cool Sunshine Land, LLC, is willing to sell Parcel RW-239 & RW-241 to Adams County under the terms and conditions of the attached Right-of-Way Agreement.

NOW, THEREFORE, BE IT RESOLVED by the Board of County Commissioners, County of Adams, State of Colorado, that the attached Right-of-Way Agreement between Adams County and Cool Sunshine Land, LLC, a copy of which is attached hereto and incorporated herein by this reference, be and hereby is approved.

BE IT FURTHER RESOLVED that the Chair of the Board of County Commissioners is hereby authorized to execute said Right-of-Way Agreement on behalf of Adams County.

Right-of-Way Agreement

This Agreement is made and entered into by and between **Cool Sunshine Land, LLC, a Colorado limited liability company** whose address is **8380 Welby Road, Denver, CO 80229** ("Owner"), and the County of Adams, State of Colorado, a body politic, who address is 4430 South Adams County Parkway, Brighton, Colorado, 80601 ("County") for the conveyance of property located at address of property being conveyed hereinafter (the "Property") for the York Street Improvements Project (the "Project"). The legal description and conveyance documents for the interests on said Property are set forth in Exhibit A attached hereto and incorporated herein by this reference.

The compensation agreed to by the Owner and the County for the acquisition of the Property interests described herein is **NINE HUNDRED FIFTEEN THOUSAND AND NO/100 DOLLARS (\$915,000.00),** including the performance of the terms of this Agreement, the sufficiency of which is hereby acknowledged. This consideration has been agreed upon and between the parties as the total just compensation due to the Owner and the consideration shall be given and accepted in full satisfaction of this Agreement.

In consideration of the above premises and the mutual promise and covenants below, the Owner and the County agree to the following:

- 1. The Owner hereby warrants that the Owner is the sole Owner of the Property, that the Owner owns the Property in fee simple subject only to matters of record and that the Owner has the power to enter into this Agreement.
- 2. The Owner agrees to execute and deliver to the County the attached conveyance documents on the property upon tender by the County of a warrant (check) for the compensation agreed upon as soon as possible following the execution of this agreement.
- 3. The Owner hereby irrevocably grants to the County possession and use of the property interests on the Property upon execution of this Agreement by the Owner and the County. This grant of possession shall remain in effect with respect to the Property until such time as the County obtains from the Owner the attached conveyance documents. However, the parties understand and agree that the Owner is currently using the property and shall be allowed to continued use of the Property until the closing. The Owner must vacate the Property no later than closing.

4. The Owner agrees to pay all 2020 taxes due in 2021 prior to tender by the County.

The Owner has entered into this Agreement acknowledging that the County has the power of eminent domain and required the Property for a public purpose.

0.1

- 6. If the Owner fails to consummate this agreement for any reason, except the County's default, the County may at its option, enforce this agreement by bringing an action against the Owner for specific performance.
- 7. This Agreement contains all agreements, understandings and promises between the Owner and the County, relating to the Project and shall be deemed a contact binding upon the Owner and County and extending to the successors, heirs and assigns.
- 8. The Owner shall be responsible for reporting proceeds of the sale to taxing authorities, including the submittal of Form 1099-S with the Internal Revenue Service, if applicable.
- 9. This Agreement has been entered into in the State of Colorado and shall be governed according to the laws thereof.

Owner: Cool Sunshine Land, LLC, a Colorado limited liability company

By: MANAGING Member	
Name: Joy Valentine & der)
Date: 5621	

Approved:

BOARD OF COUNTY COMMISSIONERS-COUNTY OF ADAMS, STATE OF COLORADO

Chair

Date

Approved as to Form:

County Attorney

EXHIBIT "A"

DEED FROM COOL SUNSHINE LAND, LLC, TO THE COUNTY OF ADAMS, STATE OF COLORADO

Legal Description

Being those parcels of land described in the Quitclaim Deeds recorded on January 25, 2002 at Reception No. C0918510 and C0918511 in the Office of the Clerk and Recorder of Adams County, Colorado, located in the Southwest Quarter of Section 25, Township 2 South, Range 68 West of the 6th Principal Meridian, being more particularly described as follows:

<u>Commencing</u> at the West Quarter Corner of Section 25, whence the West Line of the Southwest Quarter of said Section 25 bears South 00°04'09" West, a distance of 2628.81 feet; thence South 76°01'47" East, a distance of 1108.94 feet to the Southwest Corner of the parcel of land described in said Reception No. C0918510 and the <u>Point of Beginning</u>:

Thence North 16°00'33" East, along the Westerly line of the parcel of land described in said Reception No. C0918510, a distance 101.04 feet to the Northwest Corner thereof, said corner being coincident with the Southwest Corner of the parcel of land described in said Reception No. C0918511;

Thence along the Westerly line of the parcel of land described in said Reception No. C0918511 the following two courses and distances:

Thence continuing North 16°00'33" East, a distance of 21.58 feet;

Thence Northerly, a distance of 158.01 feet along a non-tangent curve to the left, said arc having a radius of 1212.48 feet and a central angle of 7°28'01", and being subtended by a chord with a bearing of North 11°45'32" East, a distance of 157.90 feet to the Northerly line of the parcel of land described in said Reception No. C0918511;

Thence North 89°45'45" East, along the Northerly line of the parcel of land described in said Reception No. C0918511, a distance of 99.93 feet to the Northeasterly Corner thereof;

Thence South 08°42'08" West, along the Easterly line of said parcel, a distance of 177.39 feet to the Southeast Corner of said parcel, said Corner also being on the Northerly line of the parcel of land described in said Reception No. C0918510;

Thence along the Northerly, Easterly, and Southerly lines of the parcel of land described in said Reception No. C0918510 the following three courses and distances:

Thence North 89°45'45" East, a distance of 13.00 feet;

Thence South 15°40'57" West, a distance of 134.88 feet;

Thence North 74°24'10" West, a distance of 120.06 feet to the Point of Beginning.

Containing: 32,223 square feet or 0.74 acres, more or less.

Legal description prepared by:

Ian Cortez, PLS Colorado Professional Land Surveyor No. 32822 For and on behalf of: Adams County, Colorado





PUBLIC HEARING AGENDA ITEM

DATE OF PUBLIC HEARING: May 25, 2021

SUBJECT: Resolution Regarding Defense and Indemnification of Ryan Nalty as a Defendant Pursuant to C.R.S. § 24-10-101, et seq., 21-cv-01232-WJM

FROM: Heidi Miller, County Attorney, County Attorney and Kerri Booth, Assistant County Attorney

AGENCY/DEPARTMENT: County Attorney's Office

HEARD AT STUDY SESSION ON N/A

AUTHORIZATION TO MOVE FORWARD: YES NO

RECOMMENDED ACTION: That the Board of County Commissioners Adopt the Resolution Regarding Defense and Indemnification of Ryan Nalty as a Defendant Pursuant to C.R.S.§ 24-10-101, et *seq*.

BACKGROUND:

The Board of County Commissioners formally indemnifies employees and elected officials who are named in civil lawsuits. This lawsuit is brought by StreetMediaGroup, LLC and Turnpike Media, LLC who claim their First and Fourteenth Amendments to the U.S. Constitution have allegedly been violated by the County through the County's application of the Sign Code.

The County Attorney's Office has reviewed the facts of this lawsuit and it has been determined that Ryan Nalty was acting within the course and scope of his employment at all relevant times relevant to this lawsuit. Therefore, the County Attorney's Office is recommending that Ryan Nalty be indemnified for any potential damages that might arise out of this litigation.

AGENCIES, DEPARTMENTS OR OTHER OFFICES INVOLVED:

ATTACHED DOCUMENTS:

RESOLUTION REGARDING DEFENSE AND INDEMNIFICATION OF RYAN NALTY AS A DEFENDANT PURSUANT TO C.R.S. § 24-10-101, ET SEQ.

FISCAL IMPACT:

Please check if there is no fiscal impact. If there is fiscal impact, please fully complete the section below.

Fund: 19

Cost Center: 8611

	Object Account	Subledger	Amount
Current Budgeted Revenue:			
Additional Revenue not included in Current Budget:			
Total Revenues:			

Object Account	Subledger	Amount
8160		\$1,600,000
		\$1,600,000
1		
	Account	Account

New FTEs requested:	YES	NO NO
Future Amendment Needed:	YES	

Additional Note:

Potential fiscal impact is unknown. If litigation results in settlement or judgment against the County or its employees/elected officials, there would be a fiscal impact. The potential amount of that impact is impossible to estimate at this time.

RESOLUTION REGARDING DEFENSE AND INDEMNIFICATION OF RYAN NALTY AS A DEFENDANT PURSUANT TO C.R.S. § 24-10-101, ET SEQ.

WHEREAS, Adams County is a public entity pursuant to the Colorado Governmental Immunity Act; and,

WHEREAS, Adams County is obligated to bear the cost of the defense of its elected officials and employees and pay all judgments entered against its elected officials and employees pursuant to the Colorado Governmental Immunity Act so long as they acted within the course and scope of their employment and their acts were not willful and wanton; and,

WHEREAS, Ryan Nalty has been sued in the matter of *StreetMediaGroup, LLC, and Turnpike Media, LLC v. Board of County Commissioners of the County of Adams, State of Colorado, et al.* filed in the U.S. District Court, Case Number 21-cv-01232-WJM, with said Defendant being an employee of Adams County at the time of the incident described in the Complaint; and,

WHEREAS, initial investigation has revealed to the satisfaction of the Board of County Commissioners and the determination has been made that the Defendant appears to have acted within the course and scope of his employment and his actions do not appear to be willful and wanton; and,

WHEREAS, pursuant to C.R.S. §§ 24-10-110, 24-10-113 and 24-10-118(5) Adams County hereby determines that it is in the public interest to bear the cost of defense for the Defendant against all asserted claims for compensatory and punitive damages which may be pled and to pay or settle any such compensatory and punitive damage claims against said Defendant; and,

WHEREAS, in exchange for such defense, the Defendant is required to cooperate fully in the defense of this matter, including but not limited to, assisting in the discovery process, participating in mediation, facilitation, or other measures deemed appropriate by the Board of County Commissioners, and Defendant acknowledges that Adams County may settle on behalf of the Defendant any or all asserted claims, including those for personal liability and punitive damages.

NOW, THEREFORE, BE IT RESOLVED, by the Board of County Commissioners of the County of Adams, State of Colorado, that Adams County shall bear the cost of defense for Ryan Nalty against all asserted claims for compensatory and punitive damages which may be pled and to pay or settle any such compensatory and punitive damage claims against said Defendant in the matter of *StreetMediaGroup*, *LLC*, *and Turnpike Media*, *LLC v. Board of County Commissioners of the County of Adams*, *State of Colorado*, *et al.*

BE IT FURTHER RESOLVED that the Adams County Attorney is directed to enter her appearance as counsel for Defendant and to defend this matter.



PUBLIC HEARING AGENDA ITEM

DATE OF PUBLIC HEARING: May 25, 2021

SUBJECT: Resolution Regarding Defense and Indemnification of James Graham and Jai Rogers as Defendants Pursuant to C.R.S. § 24-10-101, et seq., 21-cv-00025-STV

FROM: Heidi Miller, County Attorney, County Attorney and Kerri Booth, Assistant County Attorney

AGENCY/DEPARTMENT: County Attorney's Office

HEARD AT STUDY SESSION ON N/A

AUTHORIZATION TO MOVE FORWARD: YES NO

RECOMMENDED ACTION: That the Board of County Commissioners Adopt the Resolution Regarding Defense and Indemnification of James Graham and Jai Rogers as Defendants Pursuant to C.R.S.§ 24-10-101, et seq.

BACKGROUND:

The Board of County Commissioners formally indemnifies employees and elected officials who are named in civil lawsuits. This lawsuit is brought by Daniel Olguin who claims his Fourth Amendment Right to the U.S. Constitution was allegedly violated on January 6, 2019 by Jai Rogers and James Graham, when Mr. Graham allegedly searched Mr. Olguin's home without a warrant or without his consent.

The County Attorney's Office has reviewed the facts of this lawsuit and it has been determined that James Graham and Jai Rogers were acting within the course and scope of their employment at all relevant times relevant to this lawsuit. Therefore, the County Attorney's Office is recommending that James Graham and Jai Rogers be indemnified for any potential damages that might arise out of this litigation.

AGENCIES, DEPARTMENTS OR OTHER OFFICES INVOLVED:

ATTACHED DOCUMENTS:

RESOLUTION REGARDING DEFENSE AND INDEMNIFICATION OF JAMES GRAHAM AND JAI ROGERS AS DEFENDANTS PURSUANT TO C.R.S. § 24-10-101, ET SEQ.

FISCAL IMPACT:

Please check if there is no fiscal impact. If there is fiscal impact, please fully complete the section below.

Fund:

Cost Center:

	Object Account	Subledger	Amount
Current Budgeted Revenue:			
Additional Revenue not included in Current Budget:			
Total Revenues:			

	Object	Subledger	Amount
	Account		
Current Budgeted Operating Expenditure:			
Add'l Operating Expenditure not included in Current Budget:			
Current Budgeted Capital Expenditure:			
Add'l Capital Expenditure not included in Current Budget:			
Total Expenditures:			

New FTEs requested:	YES	
Future Amendment Needed:	YES	

Additional Note:

Potential fiscal impact is unknown. If litigation results in settlement or judgment against the County or its employees/elected officials, there would be a fiscal impact. The potential amount of that impact is impossible to estimate at this time.

RESOLUTION REGARDING DEFENSE AND INDEMNIFICATION OF JAMES GRAHAM AND JAI ROGERS AS DEFENDANTS PURSUANT TO C.R.S. § 24-10-101, ET SEQ.

WHEREAS, Adams County is a public entity pursuant to the Colorado Governmental Immunity Act; and,

WHEREAS, Adams County is obligated to bear the cost of the defense of its elected officials and employees and pay all judgments entered against its elected officials and employees pursuant to the Colorado Governmental Immunity Act so long as they acted within the course and scope of their employment and their acts were not willful and wanton; and,

WHEREAS, James Graham and Jai Rogers have been sued in the matter of *Daniel B*. *Olguin v. Adams County, et al.* in the U.S. District Court, Case Number 21-cv-00025-STV; said Defendants, being employees of Adams County at the time of the incident described in the Complaint; and,

WHEREAS, initial investigation has revealed to the satisfaction of the Board of County Commissioners and the determination has been made that the Defendants appear to have acted within the course and scope of their employment and their actions do not appear to be willful and wanton; and,

WHEREAS, pursuant to C.R.S. §§ 24-10-110, 24-10-113 and 24-10-118(5) Adams County hereby determines that it is in the public interest to bear the cost of defense for the Defendants against all asserted claims for compensatory and punitive damages which may be pled and to pay or settle any such compensatory and punitive damage claims against said Defendants; and,

WHEREAS, in exchange for such defense, the Defendants are required to cooperate fully in the defense of this matter, including but not limited to, assisting in the discovery process, participating in mediation, facilitation, or other measures deemed appropriate by the Board of County Commissioners, and Defendants acknowledge that Adams County may settle on behalf of the Defendants any or all asserted claims, including those for personal liability and punitive damages.

NOW, THEREFORE, BE IT RESOLVED, by the Board of County Commissioners of the County of Adams, State of Colorado, that Adams County shall bear the cost of defense for James Graham and Jai Rogers against all asserted claims for compensatory and punitive damages which may be pled and to pay or settle any such compensatory and punitive damage claims against said Defendants in the matter of *Daniel B. Olguin v. Adams County, et al.*

BE IT FURTHER RESOLVED that the Adams County Attorney is directed to enter her appearance as counsel for Defendants and to defend this matter.



PUBLIC HEARING AGENDA ITEM

DATE OF PUBLIC HEARING: May 25, 2021

SUBJECT: PERMANENT DRAINAGE FACILITIES EASEMENT AGREEMENT

FROM: Nicci Beauprez, Facilities & Fleet Management - Project Manager of Land & Assets

HEARD AT STUDY SESSION ON: N/A

AUTHORIZATION TO MOVE FORWARD: YES NO

RECOMMENDED ACTION: That the Board of County Commissioners approves a resolution granting a permanent drainage facilities easement from Adams County to P8 D-C Industrial Last Mile, LLC.

BACKGROUND:

Adams County (County & Grantor) owns a parcel of land near West 64th Avenue & Huron Street (depicted as number 1 below). P8 D-C Industrial Last Mile, LLC's (P8 & Grantee) owns a parcel south of County parcel (depicted as number 2 below). County is granting a permanent drainage facilities easement to P8 according to the terms and conditions of the attached agreement.



<u>AGENCIES, DEPARTMENTS OR OTHER OFFICES INVOLVED</u>: Community & Economic Development, Public Works, Facilities & Fleet Management, County Manager's Office and the County Attorney's office.

ATTACHED DOCUMENTS:

Resolution Permanent Drainage Facilities Easement Agreement

FISCAL IMPACT:

Please check if there is no fiscal impact . If there is fiscal impact, please fully complete the section below.

Fund: 1

Cost Center: 1

	Object Account	Subledger	Amount
Current Budgeted Revenue:			
Additional Revenue not included in Current Budget:	6865		1,000
Total Revenues:			1,000

	Object Account	Subledger	Amount
Current Budgeted Operating Expenditure:			
Add'l Operating Expenditure not included in Current Budget:			
Current Budgeted Capital Expenditure:			
Add'l Capital Expenditure not included in Current Budget:			
Total Expenditures:			0

New FTEs requested:	YES	🖂 NO

Future Amendment Needed:	YES	🖂 NO
--------------------------	------------	------

Additional Note:

BOARD OF COUNTY COMMISSIONERS FOR ADAMS COUNTY, STATE OF COLORADO

Resolution 2021-

RESOLUTION GRANTING A PERMANENT DRAINGE FACILITIES EASEMENT AGREEMENT FROM ADAMS COUNTY TO P8 D-C INDUSTRIAL LAST MILE, LLC FOR STORM WATER DRAINAGE PURPOSES

WHEREAS, Adams County (County) owns a parcel of land near West 64th Avenue & Huron Street; and,

WHEREAS, P8 D-C Industrial Last Mile, LLC (P8) owns a parcel of land south of County's parcel; and,

WHEREAS, the Permanent Drainage Facilities Easement Agreement (Agreement) is in conjunction with a development agreement and engineering review; and,

WHEREAS, P8 desires an easement and County is willing to grant such according to the terms and conditions of the attached Agreement, which include \$1,000 and other consideration to the County.

NOW, THEREFORE, BE IT RESOLVED by the Board of County Commissioners, County of Adams, State of Colorado, that the Permanent Drainage Facilities Easement Agreement from Adams County to P8 D-C Industrial Last Mile, LLC for storm water drainage purposes, a copy of which is attached hereto and incorporated herein by this reference, is hereby approved.

BE IT FURTHER RESOLVED, that the Chair of the Board of County Commissioners is authorized to execute said Permanent Drainage Facilities Easement Agreement on behalf of Adams County. Recording requested by and when recorded return to:

Williams Weese Pepple & Ferguson 1801 California Street, Suite 3400 Denver, Colorado 80202 Attention: Noelle Riccardella

PERMANENT DRAINAGE FACILITIES EASEMENT AGREEMENT

THIS PERMANENT DRAINAGE FACILITIES EASEMENT (this "<u>Agreement</u>") is made and entered into effective this ______ day of ______, 2021 (the "<u>Effective</u> <u>Date</u>"), by and between COUNTY OF ADAMS, STATE OF COLORADO, a body politic ("<u>Grantor</u>"), whose address is 4430 South Adams County Parkway, Brighton, Colorado 80601, for good and valuable consideration, the receipt and sufficiency of which is hereby acknowledged, does hereby grant, bargain, and convey to P8 D-C INDUSTRIAL LAST MILE, LLC, a Delaware limited liability company ("<u>Grantee</u>"), whose legal address is c/o Karis Capital, 9128 Strada Place, Suite 10115, Naples, Florida 34108, Attention: Jacob Finley.

WITNESSETH:

WHEREAS, Grantor is the owner of a parcel of property located in the County of Adams, State of Colorado, more particularly described and depicted on <u>Exhibit A</u>, attached hereto and incorporated herein by this reference (the "<u>Easement Area</u>");

WHEREAS, Grantee is the owner of a parcel of property located adjacent to the Easement Area, which property is more particularly described on <u>Exhibit B</u>, attached hereto and incorporated herein by this reference (the "<u>Grantee Property</u>");

WHEREAS, Grantee is constructing certain drainage improvements upon the Grantee Property, and desires to construct a portion of such drainage improvements, including a riprap tailwater basin, on the Easement Area (the "Improvements");

WHEREAS, Grantor is willing to provide Grantee an easement for the Improvements, together with such access, ingress and egress rights upon the Easement Area as are reasonably necessary for purpose of the construction, operation, and maintenance of the Improvements, in accordance with the terms and conditions set forth below.

NOW THEREFORE, in consideration of the covenants exchanged herein, and other good and valuable consideration, paid by Grantee to Grantor, the receipt and sufficiency of which is hereby acknowledged by Grantor, it is mutually covenanted and agreed by and between the parties hereto as follows: 1. <u>Grant of Easement</u>. Subject to the terms, covenants and conditions herein set forth, Grantor hereby grants to Grantee, its successors and assigns, a perpetual, non-exclusive easement over and across the Easement Area for the right and benefit of Grantee and Grantee's agents, servants, employees and contractors (the "<u>Grantee Parties</u>") for the purposes of construction, installation, operation and maintenance of the Improvements, together with the right to ingress and egress over and across the Easement Area as necessary for the exercise of the rights and obligations set forth herein (the "<u>Easement</u>").

2. <u>Grantor Reserved Rights</u>. Grantor reserves all rights to use and occupy the Easement Area so long as such use and occupancy does not materially impair Grantee's rights under this Agreement. Specifically, Grantor reserves the right to grant easements in the Easement Area to third parties for drainage and other purposes (but Grantor shall not have the right to grant third parties the use of the Improvements without Grantee's consent), provided that such third-party easements do not materially impair Grantor's use of the Easement Area and the Improvements.

3. <u>Third Party Use of Improvements</u>. Grantee shall not unreasonably withhold its consent to a request by a third party to utilize Grantee's Improvements in the Easement Area for storm water drainage by such third party, provided that such third-party use will not materially and adversely affect Grantee's use of the Improvements or the Easement Area. Any such third-party use shall be conditioned upon the third party entering into an acceptable agreement with Grantee to address access, use and maintenance, sharing of maintenance and repair costs, insurance, indemnification and such other matters as are appropriate to govern such third-party use.

4. <u>Future Area Drainage Projects</u>. If Grantor, or another governmental authority, elects to construct a regional or area-wide drainage project that would encompass and serve Grantee's property (an "<u>Area Drainage Project</u>"), Grantee agrees to cooperate with Grantor (or such governmental authority) to modify or terminate this Easement as reasonably necessary to accommodate such Area Drainage Project, without payment by Grantor to Grantee, provided that (i) during construction of the Area Drainage Project, drainage from Grantee's Property will not be materially impaired or interrupted, and (ii) following construction of the Area Drainage Project, Grantee's Property shall be adequately served by the Area Drainage Project to a level no less than the drainage provided by the Improvements in the Easement Area.

5. <u>Consideration</u>. In consideration of the grants contained herein, Grantee shall pay Grantor \$1,000.00 upon the mutual execution of this Agreement.

6. <u>Maintenance of Improvements</u>. Grantee shall maintain the Improvements in good condition and repair. All work performed by Grantee on the Easement Area shall be done with care and in accordance with all applicable laws, rules and regulations, and following any such work the surface of Grantor's property shall be restored to its original condition, or as close thereto as possible, except as necessarily modified to accommodate the facilities and appurtenances installed. If Grantee fails to keep the Improvements in good condition and repair, and such failure continues for thirty (30) days after receipt of written notice to Grantee by Grantor (or, if such repairs reasonably require longer than thirty (30) days to complete, if

Grantee has not commenced the repairs within thirty (30) days and thereafter does not diligently pursue such repairs to completion), Grantor shall have the right to conduct such maintenance, and Grantee shall reimburse Grantor within thirty (30) days of receiving the invoice from Grantor, including any collection costs and attorney fees.

7. <u>Indemnity</u>. Grantee agrees to protect, defend, indemnify, and hold harmless Grantor from and against any and all claims, demands, causes of action, liabilities and expenses (including cost of defense), related to loss of life, bodily injury, or from loss of or damage to the extent arising out of: (a) the activities of Grantee or the Grantee Parties on the Easement Area, or (b) any violation of law by Grantee or the Grantee Parties.

8. <u>Insurance</u>. Grantee shall keep and maintain and cause its contractors and subcontractors to keep and maintain, at Grantee's sole cost and expense, commercial general liability insurance with liability limits and other terms in an amount of no less than \$1,000,000 per incident and \$2,000,000 in the aggregate, naming Grantor as an additional insured. Such commercial general liability policy shall be written as a primary policy, not contributing with and not in excess of coverage that Grantor may carry. In addition, Grantee shall keep and maintain, at Grantee's sole cost and expense, pollution liability insurance with liability limits in an amount of no less than \$25,000,000 per incident and \$50,000,000 in the aggregate. Prior to entering upon the Grantor's Property, Grantee shall deliver to Grantor certificates of insurance evidencing the coverage set forth herein.

9. <u>Abandonment</u>. In the event Grantee abandons the use of the Easement or all of the Improvements within the Easement Area for a period of twelve (12) consecutive months (the "<u>Abandonment Period</u>"), this Agreement, and all rights granted hereunder, shall terminate and revert back to Grantor. For the purposes of this Section 7, "abandon" shall mean non-use of the Easement or Improvements.

10. <u>Runs with the Land</u>. Each and every one of the benefits and burdens of the Easement and this Agreement shall inure to the benefit of and be binding upon the respective legal representatives, heirs, executors, administrators, successors and assigns of the parties hereto, and shall run with the land herein described.

11. <u>Entire Agreement</u>. The above and foregoing constitutes the whole agreement between the parties and no additional or different oral representation, promise or agreement shall be binding on any of the parties hereto with respect to the subject matter of this instrument. This Agreement may be amended or modified only by an instrument in writing signed by the parties hereto, or by their successors and assigns, and recorded in the real property records of Adams County, Colorado.

12. <u>Counterparts</u>. This Agreement may be executed in counterparts, each of which will be deemed an original, and all of which together will constitute one and the same instrument and agreement. Counterparts may be delivered via e-mail and will be effective for purposes of executing this Agreement and any amendment thereto, provided that original counterparts shall promptly be delivered for recording.

IN WITNESS WHEREOF, Grantor and Grantee have hereto set their hands on this _____ day of _____, 20____.

GRANTOR:

BOARD OF COUNTY COMMISSIONERS ADAMS COUNTY, COLORADO

Chair

ATTEST:

Clerk of the Board

GRANTEE:

P8 D-C INDUSTRIAL LAST MILE, LLC,

a Delaware limited hability company,

By:

Print Name: Jacob Finley Print Title: Authorized Signatory

STATE OF FLORIDA COUNTY OF Collier) ss

The foregoing instrument was acknowledged before me by means of \square physical presence \square online notarization, this 5 day of \underline{Maq} , 2021, by Jacob Finley, as the authorized signatory of P8 D-C Industrial Last Mile, LLC, a Delaware limited liability company. He/she is personally known to me or has produced ______ (Type of Identification) as identification.

Signature of Notary Public

ancy M. Robiehaud

Print, Type or Stamp Name of Notary

ary Public Title or Rank

Comm # GG 297065 Serial Number, if any

Nancy Martin Robichaud NOTARY PUBLIC STATE OF FLORIDA Comm# GG297065 Expires 5/27/2023

(Seal)

Exhibit A (Legal Description of Easement Area)

A PARCEL OF LAND SITUATED IN THE NORTHEAST QUARTER OF THE SOUTHEAST QUARTER OF SECTION 4, TOWNSHIP 3 SOUTH, RANGE 68 WEST OF THE SIXTH PRINCIPAL MERIDIAN, IN THE COUNTY OF ADAMS, STATE OF COLORADO, MORE PARTICULARLY DESCRIBED AS FOLLOWS:

BEGINNING AT THE SOUTHEAST CORNER OF SAID NORTHEAST QUARTER OF THE SOUTHEAST QUARTER OF SECTION 4, WHENCE THE SOUTH LINE OF SAID NORTHEAST QUARTER OF THE SOUTHEAST QUARTER OF SECTION 4 BEARS NORTH 89°58'58" WEST, A DISTANCE OF 1,324.59 FEET, AND ALL BEARINGS ARE MADE AS A REFERENCE HEREON;

THENCE ALONG THE SOUTH LINE OF SAID NORTHEAST QUARTER OF THE SOUTHEAST QUARTER OF SECTION 4, NORTH 89°58'58" WEST, A DISTANCE OF 113.35 FEET;

THENCE DEPARTING SAID SOUTH LINE, NORTH 00°00'39" WEST, A DISTANCE OF 7.17 FEET;

THENCE NORTH 72°02'17" EAST, A DISTANCE OF 20.53 FEET;

THENCE NORTH 58°30'52" EAST, A DISTANCE OF 41.34 FEET;

THENCE NORTH 86°07'14" EAST, A DISTANCE OF 2.46 FEET;

THENCE SOUTH 39°20'00" EAST, A DISTANCE OF 22.40 FEET;

THENCE SOUTH 04°12'56" EAST, A DISTANCE OF 5.97 FEET;

THENCE SOUTH 89°58'58" EAST, A DISTANCE OF 41.48 FEET TO THE EAST LINE OF SAID NORTHEAST QUARTER OF THE SOUTHEAST QUARTER OF SECTION 4;

THENCE ALONG SAID EAST LINE, SOUTH 00°01'02" WEST, A DISTANCE OF 12.00 FEET TO THE POINT OF BEGINNING.

CONTAINING AN AREA OF 0.047 ACRES, (2,027 SQUARE FEET), MORE OR LESS.

EXHIBIT ATTACHED AND MADE A PART HEREOF.

DANIEL E. DAVIS, PLS 38256 COLORADO LICENSED PROFESSIONAL LAND SURVEYOR FOR AND ON BEHALF OF AZTEC CONSULTANTS, INC. 300 E. MINERAL AVENUE, SUITE 1 LITTLETON, CO 80122



Q:\133120-07 - 64TH & Huron Street/Legals\DRAINAGE #2.docx Page 1 of 2

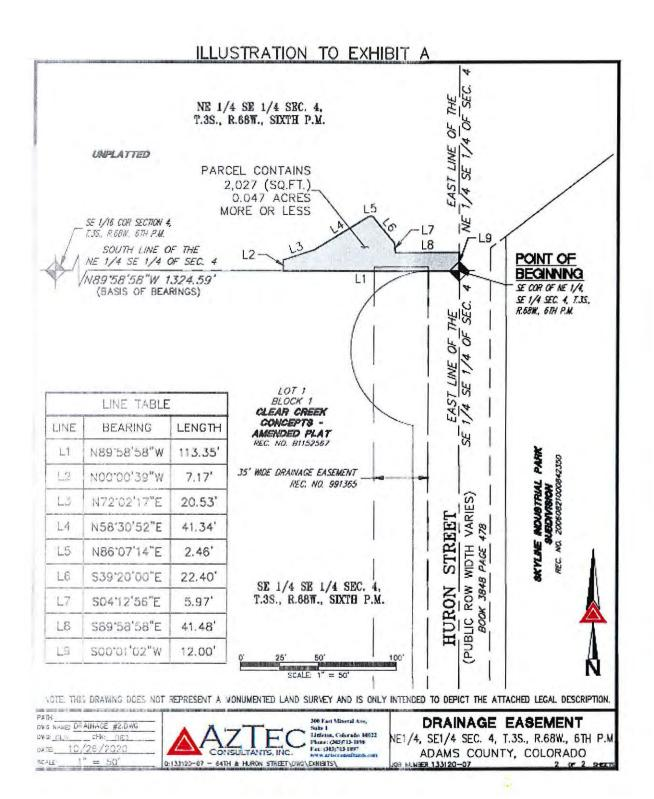


Exhibit B (Legal Description of Grantee Property)

LOT 1, BLOCK 1,

CLEAR CREEK CONCEPTS AMENDED PLAT,

COUNTY OF ADAMS,

STATE OF COLORADO



PUBLIC HEARING AGENDA ITEM

DATE OF PUBLIC HEARING: May 25, 2021

SUBJECT: Resolution approving right-of-way agreement between Adams County and Thomas A. Duensing Trust for property necessary for the York Street Roadway and Drainage Improvements Project from East 78th Avenue to East 88th Avenue

FROM: Brian Staley, P.E., PTOE, Director of Public Works

AGENCY/DEPARTMENT: Public Works

HEARD AT STUDY SESSION ON: N/A

AUTHORIZATION TO MOVE FORWARD: VES NO

RECOMMENDED ACTION: That the Board of County Commissioners approves the right-of-way agreement for acquisition of property interests needed for the York Street Improvements Project.

BACKGROUND:

Adams County is in the process of acquiring property interests along the York Street corridor from East 78th Avenue to East 88th Avenue for the York Street Roadway Improvement Project. The intention of this Project is to identify and improve the overall roadway and drainage of York Street. Attached is a copy of the right-of-way agreement between Adams County and Thomas A. Duensing Trust, for acquisition of property interests in the amount of \$11,820.00. The attached resolution allows the County to acquire ownership of the property interests needed for the use of the public and provide the necessary documents to close on the property.

AGENCIES, DEPARTMENTS OR OTHER OFFICES INVOLVED:

Adams County Public Works, Office of the County Attorney and Adams County Board of County Commissioners.

ATTACHED DOCUMENTS:

Draft resolution Right-of-way agreement

FISCAL IMPACT:

Please check if there is no fiscal impact . If there is fiscal impact, please fully complete the section below.

Fund: 13

Cost Center: 3056

	Object Account	Subledger	Amount
Current Budgeted Revenue:			
Additional Revenue not included in Current Budget:			
Total Revenues:			

	Object Account	Subledger	Amount
Current Budgeted Operating Expenditure:			
Add'l Operating Expenditure not included in Current Budget:			
Current Budgeted Capital Expenditure:	9135	30562101	\$15,000,000
Add'l Capital Expenditure not included in Current Budget:			
Total Expenditures:			\$15,000,000

New FTEs requested:	YES	🛛 NO

Future Amendment Needed:	YES	🛛 NO
--------------------------	------------	------

Additional Note:

BOARD OF COUNTY COMMISSIONERS FOR ADAMS COUNTY, STATE OF COLORADO

RESOLUTION APPROVING RIGHT-OF-WAY AGREEMENT BETWEEN ADAMS COUNTY AND THOMAS A. DUENSING TRUST FOR PROPERTY NECESSARY FOR THE YORK STREET ROADWAY AND DRAINAGE IMPROVEMENTS PROJECT FROM EAST 78TH AVENUE TO EAST 88TH AVENUE

WHEREAS, Adams County is in the process of acquiring right-of-way and easements along York Street corridor from East 78th Avenue to East 88th Avenue for the York Street Roadway and Drainage Improvements Project ("Project"); and,

WHEREAS, the intention of this Project is to identify and improve the overall roadway and drainage ("Improvements"); and,

WHEREAS, this right-of-way acquisition is a portion of 8161 Welby Road located in the Southwest Quarter of Section 25, Township 2 South, Range 68 West of the 6th Principal Meridian, County of Adams, State of Colorado, and owned by Ramiro R. Dorado Rosales ("Parcel RW-216"); and,

WHEREAS, Adams County requires ownership of Parcel RW-216 for construction of the Improvements; and,

WHEREAS, Thomas A. Duensing Trust is willing to sell Parcel RW-216 to Adams County under the terms and conditions of the attached Right-of-Way Agreement.

NOW, THEREFORE, BE IT RESOLVED by the Board of County Commissioners, County of Adams, State of Colorado, that the attached Right-of-Way Agreement between Adams County and Thomas A. Duensing Trust, a copy of which is attached hereto and incorporated herein by this reference, be and hereby is approved.

BE IT FURTHER RESOLVED that the Chair of the Board of County Commissioners is hereby authorized to execute said Right-of-Way Agreement on behalf of Adams County.

Right-of-Way Agreement

This Agreement is made and entered into by and between **Thomas A. Duensing Trust** whose address is **8161 Welby Road, Denver, Colorado 80229** ("Owner"), and the County of Adams, State of Colorado, a body politic, who address is 4430 South Adams County Parkway, Brighton, Colorado, 80601 ("County") for the conveyance of rights-of-way on property located at address of property being conveyed hereinafter (the "Property") for the York Street Improvements Project – East 78th Avenue to East 88th Avenue (the "Project"). The legal description and conveyance documents for the interests on said Property are set forth in Exhibit A attached hereto and incorporated herein by this reference.

The compensation agreed to by the Owner and the County for the acquisition of the Property interests described herein is **ELEVEN THOUSAND EIGHT HUNDRED TWENTY AND NO/100 DOLLARS (\$11,820.00)**, including the performance of the terms of this Agreement, the sufficiency of which is hereby acknowledged. The parties further agree that the consideration shall consist of \$9,550.00 for the conveyance of road right-of-way and \$2,270.00 for 180 square feet of gravel driveway, 1 deciduous bush, 1 evergreen bush, 1 large deciduous tree, 2 rose bushes, and 19 square feet of concrete sidewalk. This consideration has been agreed upon and between the parties as the total just compensation due to the Owner and the consideration shall be given and accepted in full satisfaction of this Agreement.

In consideration of the above premises and the mutual promise and covenants below, the Owner and the County agree to the following:

- The Owner has an access permit for his northernmost access but would prefer to keep his southernmost access open which does not have an access permit. The Owner agrees to have the northernmost access closed so the southernmost access can remain open.
- The Owner hereby warrants that the Owner is the sole Owner of the Property, that the Owner owns the Property in fee simple subject only to matters of record and that the Owner has the power to enter into this Agreement.
- The Owner agrees to execute and deliver to the County the attached conveyance documents on the property upon tender by the County of a warrant (check) for the compensation agreed upon as soon as possible following the execution of this agreement.
- 4. The Owner hereby irrevocably grants to the County possession and use of the property interests on the Property upon execution of this Agreement by the Owner and the County. This grant of possession shall remain in effect with respect to the Property until such time as the County obtains from the Owner the attached conveyance documents.
- 5. The Owner agrees to pay all 2020 taxes due in 2021 prior to tender by the County.

- 6. The County through its contractor shall assure that reasonable access shall be maintained to the Owner's property at all times for ingress and egress. If necessary, any full closure of access shall be coordinated between the contractor and the Owner and/or its agent.
- 7. The County will remove approximately 180 square feet of gravel driveway, 1 deciduous bush, 1 evergreen bush, 1 large deciduous tree, 2 rose bushes, and 19 square feet of concrete sidewalk. But the County has agreed to reimburse the owner the expense of the lost gravel driveway, small deciduous bush, medium deciduous bush, medium evergreen bush, large deciduous tree, and concrete sidewalk and made a part of this Agreement.
- The Owner has entered into this Agreement acknowledging that the County has the power of eminent domain and required the Property for a public purpose.
- If the Owner fails to consummate this agreement for any reason, except the County's default, the County may at its option, enforce this agreement by bringing an action against the Owner for specific performance.
- 10. This Agreement contains all agreements, understandings and promises between the Owner and the County, relating to the Project and shall be deemed a contact binding upon the Owner and County and extending to the successors, heirs and assigns.
- The Owner shall be responsible for reporting proceeds of the sale to taxing authorities, including the submittal of Form 1099-S with the Internal Revenue Service, if applicable.
- This Agreement has been entered into in the State of Colorado and shall be governed according to the laws thereof.

Right of Way Agreement Page 3 of 3

Owner: Thomas A. Duensing Trust

By: Thomas A. Duensing, Trustee

5-11-21 Date:

Approved:

BOARD OF COUNTY COMMISSIONERS-COUNTY OF ADAMS, STATE OF COLORADO

Chair

Date

Approved as to Form:

County Attorney

EXHIBIT "A" RIGHT-OF-WAY NUMBER: RW-216 PROJECT NUMBER: IMP-3056-1603 SECTION 25, TOWNSHIP 2 SOUTH, RANGE 68 WEST SIXTH PRINCIPAL MERIDIAN ADAMS COUNTY

DESCRIPTION

A tract or parcel of land No. RW-216 of Adams County Project Number IMP-3056-1603, containing 1,059 square feet, more or less, being a portion of that parcel of land described in a Warranty Deed Recorded on June 16, 2017, at Reception No. 2017000051801, of the records of the Adams County Clerk and Recorders Office, situated in the Southwest Quarter of Section 25 Township 2 South, Range 68 West of the 6th Principal Meridian, County of Adams, State of Colorado, being more particularly described as follows:

COMMENCING at the Southwest corner of Section 25 whence the West Line of the Southwest quarter of Section 25 bears N00°04'09"E a distance of 2628.81 feet;

Thence N19°16'55"E a distance of 968.45 feet to the Southeast corner of said parcel and the POINT OF BEGINNING PARCEL RW-216;

Thence N56°15'30"W along the southerly boundary of said parcel, a distance of 8.97 feet; Thence N33°47'02"E, a distance of 120.92 feet to a point on the northerly boundary of said parcel; Thence S56°25'40"E along the northerly boundary of said parcel, a distance of 8.54 feet to a point on the easterly boundary of said parcel;

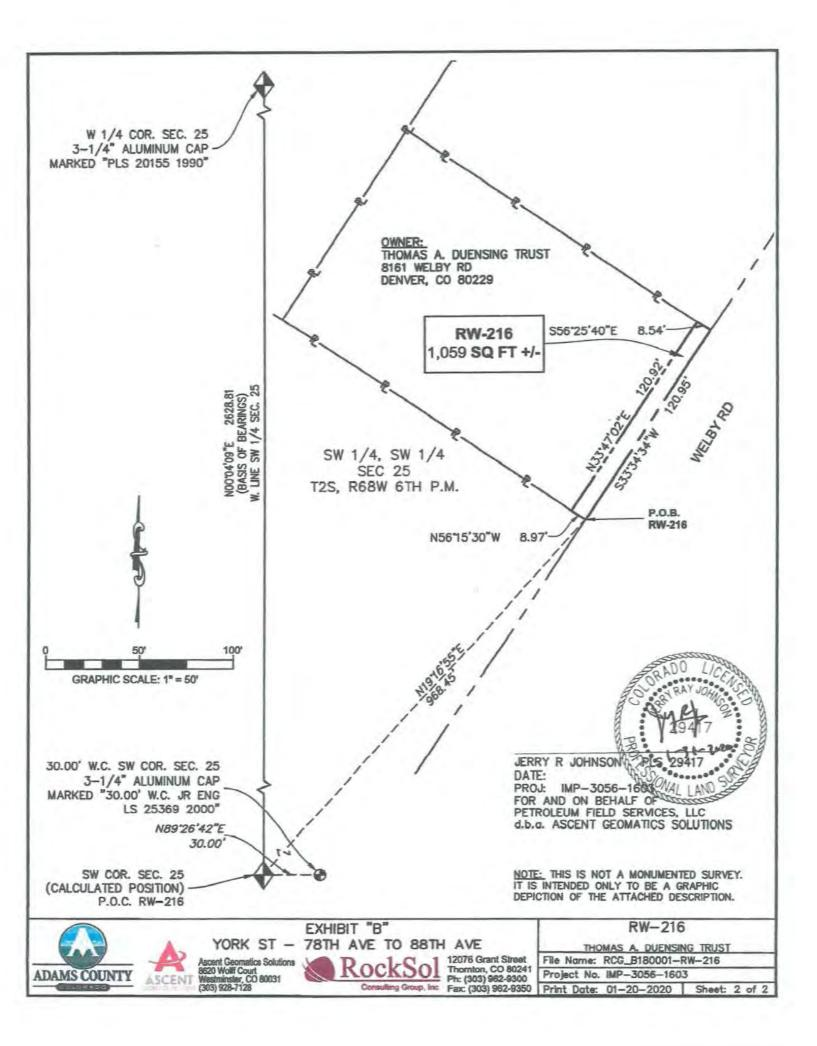
Thence S33°34'34"W along the easterly boundary of said parcel, a distance of 120.95 feet to the POINT OF BEGINNING PARCEL RW-216.


Containing 1,059 sq. ft. +/-

I, Jerry R. Johnson, Colorado Professional Surveyor in the State of Colorado, do hereby certify that this easement description and the field survey on the ground upon which it is based were performed by me or under my direct supervision.

Jerry R. Johnson, PLS 29417 Date: For and on Behalf of Petroleum Field Services, LLC d.b.a. Ascent Geomatics Solutions







RESOLUTION APPROVING AMENDMENT TO THE APPROVAL OF APPLICATION IN CASE # RCU2020-00016 WASHINGTON STREET BILLBOARD CUP

WHEREAS, this case involved a request for a Conditional Use Permit for a billboard in the I-1 zone district, visible from I-76 on the following described property:

LOCATION: 6711 Washington Street (Parcel Number: 0182503401012)

Legal Description:

SUB: LEIGH LOT:1 DESC: EXC RD

WHEREAS, the Board of County Commissioners held a public hearing on the application on the 13th day of April, 2021 and approved the application, recorded in Resolution 2021-243; and,

WHEREAS, StreetMedia Group provided notice pursuant to C.R.S. § 29-20-204(1) requesting the County to remove Conditions 1 and 2; and,

WHEREAS, the County and StreetMedia have agreed to remove the above stated conditions.

NOW, THEREFORE, BE IT RESOLVED, by the Board of County Commissioners, County of Adams, State of Colorado, that based upon the foregoing, the application in this case is hereby amended and Conditions 1 and 2 are removed as reflected below:

Findings-of-Fact

- 1. The conditional use is permitted in the applicable zone district.
- 2. The conditional use is consistent with the purposes of these standards and regulations.
- 3. The conditional use will comply with the requirements of these standards and regulations, including but not limited to, all applicable performance standards.
- 4. The conditional use is compatible with the surrounding area, harmonious with the character of the neighborhood, not detrimental to the immediate area, not detrimental to the future development of the area, and not detrimental to the health, safety, or welfare of the inhabitants of the area and the County.
- 5. The conditional use permit has addressed all off-site impacts.
- 6. The site is suitable for the proposed conditional use including adequate usable space, adequate access, and absence of environmental constraints.
- 7. The site plan for the proposed conditional use will provide the most convenient and functional use of the lot including the parking scheme, traffic circulation, open space, fencing, screening, landscaping, signage, and lighting.
- 8. Sewer, water, storm water drainage, fire protection, police protection, and roads are available and adequate to serve the needs of the conditional use as designed and proposed.

Conditions of Approval:

- 1. The applicant must show compliance with all the requirements of the Colorado Outdoor Advertising Act, C.R.S. 43-1-401 et. Seq. and the Colorado rules and regulations promulgated thereunder by the Colorado Department of Transportation.
- 2. The applicant shall obtain an Outdoor Advertising Permit from the Colorado Department of Transportation.
- 3. The applicant shall obtain a building permit from Adams County for the billboard, including all required building permit inspections.
- 4. The approval of the off-premise sign shall expire April 13, 2031.
- 5. Each message displayed on the billboard shall remain static for a minimum of four (4) seconds and must transition immediately to the next message displayed.

Note to the Applicant:

1. All applicable building, zoning, health, fire, and engineering requirements and codes shall be adhered to with this request. The applicant may submit an alternative design that can be approved through a Minor Amendment to this Conditional Use Permit by staff, as long as the design complies with the Adams County Development Standards and Regulations at the time of building permit application.

- 2. The conditional use permit shall expire on April 13, 2022 if sign permits are not obtained from Adams County.
- 3. Any sign or attractive device which includes animated images or graphics, scrolling messages, video, moving images similar to television images, emits audible sounds, employs stereopticon, or includes motion picture projection is prohibited.

RESOLUTION APPROVING AMENDMENT TO THE APPROVAL OF APPLICATION IN CASE # RCU2020-00013 StreetMedia 7080 York Billboard CUP

WHEREAS, this case involved a Conditional Use Permit request for an off-premise electronic advertising device (billboard) in the I-2 zone district visible from I-76, on the following described property:

LOCATION: 7080 York Street

LEGAL DESCRIPTION: SUB:CLEAR CREEK KENNEL: LOT 1

WHEREAS, the Adams County Board of County Commissioners held a public hearing on the application on the 13th day of April, 2021 and approved the application, recorded in Resolution 2021-242; and,

WHEREAS, StreetMedia Group provided notice pursuant to C.R.S. § 29-20-204(1) requesting the County to remove Conditions 1 and 2; and,

WHEREAS, the County and StreetMedia have agreed to remove the above stated conditions.

NOW, THEREFORE, BE IT RESOLVED, by the Board of County Commissioners, County of Adams, State of Colorado, that based upon the foregoing, the application in this case is hereby amended and Conditions 1 and 2 are removed as reflected below:

Findings-of-Fact:

- 1. The conditional use is permitted in the applicable zone district.
- 2. The conditional use is consistent with the purposes of these standards and regulations.
- 3. The conditional use will comply with the requirements of these standards and regulations, including but not limited to, all applicable performance standards.
- 4. The conditional use is compatible with the surrounding area, harmonious with the character of the neighborhood, not detrimental to the immediate area, not detrimental to the future development of the area, and not detrimental to the health, safety, or welfare of the inhabitants of the area and the County.
- 5. The conditional use permit has addressed all off-site impacts.
- 6. The site is suitable for the proposed conditional use including adequate usable space, adequate access, and absence of environmental constraints.
- 7. The site plan for the proposed conditional use will provide the most convenient and functional use of the lot including the parking scheme, traffic circulation, open space, fencing, screening, landscaping, signage, and lighting.
- 8. Sewer, water, storm water drainage, fire protection, police protection, and roads are available and adequate to serve the needs of the conditional use as designed and proposed.

Conditions of Approval:

- 1. The applicant must show compliance with all the requirements of the Colorado Outdoor Advertising Act, C.R.S. 43-1-401 et. Seq. and the Colorado rules and regulations promulgated thereunder by the Colorado Department of Transportation.
- 2. The applicant shall obtain an Outdoor Advertising Permit from the Colorado Department of Transportation.
- 3. The applicant shall obtain a building permit from Adams County for the billboard, including all required building permit inspections.
- 4. Each message displayed on the billboard shall remain static for a minimum of four (4) seconds and must transition immediately to the next message displayed.
- 5. The approval of the off-premise sign shall expire April 13, 2031.
- 6. The applicant shall build the billboard to a Category Three Building Code standard, which will be reviewed at the time of building permit application.

Recommended Notes to the Applicant:

- 1. All applicable building, zoning, health, fire, and engineering requirements and codes shall be adhered to with this request. The applicant may submit an alternative design that can be approved through a Minor Amendment to this Conditional Use Permit by staff, as long as the design complies with the Adams County Development Standards and Regulations at the time of building permit application.
- 2. The Conditional Use Permit shall expire on April 13, 2022, if sign permits are not obtained from Adams County.
- 3. Any sign or attractive device which includes animated images or graphics, scrolling messages, video, moving images similar to television images, emits audible sounds, employs stereopticon, or includes motion picture projection is prohibited.

RESOLUTION APPROVING AMENDMENT TO THE APPROVAL OF APPLICATION IN CASE # RCU2020-00012 STREETMEDIA 70TH AVENUE BILLBOARD

WHEREAS, this case involved a request for: 1) Conditional Use Permit to construct an electronic billboard in the I-1 zone district on the following described property:

LOCATION: 605 E. 70th Avenue

LEGAL DESCRIPTION:

SUB:WATERVLEIT DESC: TRACT OF LAND IN LOT 7 DESC AS FOLS BEG AT THE NE COR OF LOT 7 TH W 81 FT TH S 172/7 FT TO THE ELY ROW LN OF I-25 TH S 28D 00M E 170/9 FT TH N 323/5 FT M/L TO THE POB LOT 7

WHEREAS, the Board of County Commissioners held a public hearing on the application on the 30th day of March, 2021 and approved the application, recorded in Resolution 2021-223; and,

WHEREAS, StreetMedia Group provided notice pursuant to C.R.S. § 29-20-204(1) requesting the County to remove Conditions 1 and 2; and

WHEREAS, the County and StreetMedia have agreed to remove the above stated conditions.

NOW, THEREFORE, BE IT RESOLVED, by the Board of County Commissioners, County of Adams, State of Colorado, that based upon the foregoing, the application in this case is hereby amended and Conditions 1 and 2 are removed as reflected below:

Findings-of-Fact

- 1. The conditional use is permitted in the applicable zone district.
- 2. The conditional use is consistent with the purposes of these standards and regulations.
- 3. The conditional use will comply with the requirements of these standards and regulations, including but not limited to, all applicable performance standards.
- 4. The conditional use is compatible with the surrounding area, harmonious with the character of the neighborhood, not detrimental to the immediate area, not detrimental to the future development of the area, and not detrimental to the health, safety, or welfare of the inhabitants of the area and the County.
- 5. The conditional use permit has addressed all off-site impacts.
- 6. The site is suitable for the proposed conditional use including adequate usable space, adequate access, and absence of environmental constraints.
- 7. The site plan for the proposed conditional use will provide the most convenient and functional use of the lot including the parking scheme, traffic circulation, open space, fencing, screening, landscaping, signage, and lighting.
- 8. Sewer, water, storm water drainage, fire protection, police protection, and roads are available and adequate to serve the needs of the conditional use as designed and proposed.

Conditions of Approval:

- 1. The applicant must show compliance with all the requirements of the Colorado Outdoor Advertising Act, C.R.S. 43-1-401 et. Seq. and the Colorado rules and regulations promulgated thereunder by the Colorado Department of Transportation.
- 2. The applicant shall obtain an Outdoor Advertising Permit from the Colorado Department of Transportation.
- 3. The applicant shall obtain a building permit from Adams County for the billboard, including all required building permit inspections.
- 4. Each message displayed on the billboard shall remain static for a minimum of four (4) seconds and must transition immediately to the next message displayed.
- 5. The approval of the off-premise sign shall expire March 30, 2031.
- 6. The Applicant shall build the billboard to a Category Three Building Code standard, which will be reviewed at the time of Building Permit application.
- 7. The electric board shall maintain a minimum distance of five (5) feet from the service line as mentioned in the letter from Denver Water dated June 30, 2020.

Notes to the Applicant:

- 1. All applicable building, zoning, health, fire, and engineering requirements and codes shall be adhered to with this request. The applicant may submit an alternative design that can be approved through a Minor Amendment to this Conditional Use Permit by staff, as long as the design complies with the Adams County Development Standards and Regulations at the time of building permit application.
- 2. The conditional use permit shall expire on March 30, 2022 if sign permits are not obtained from Adams County.
- 3. Any sign or attractive device which includes animated images or graphics, scrolling messages, video, moving images similar to television images, emits audible sounds, employs stereopticon, or includes motion picture projection is prohibited.



DATE OF PUBLIC HEARING: May 25, 2021

SUBJECT: Engineering and Consultant Services

FROM: Raymond H. Gonzales, County Manager Alisha Reis, Deputy County Manager Nancy Duncan, Finance and Budget Director Jen Tierney Hammer, Procurement and Contracts Manager

AGENCY/DEPARTMENT: Colorado Air and Space Port

HEARD AT STUDY SESSION ON: N/A

AUTHORIZATION TO MOVE FORWARD: YES NO

RECOMMENDED ACTION: That the Board of County Commissioners approves Task Order Eight with Jviation, Inc., for a Cultural Resource Survey and Master Drainage Study for the Colorado Air and Space Port.

BACKGROUND:

The Colorado Air and Space Port (CASP) has various projects which need to be accomplished in accordance with current regulations, rules, policies, grant assurances, and Advisory Circulars (ACs) required by the Federal Aviation Administration (FAA) for federal/airside and non-federal landside projects. Each specific project will be issued as a task order and approved by the County, in accordance with the awarded agreement. The total value of the Agreement will be based upon the actual number of task orders issued.

The Board of County Commissioners awarded an agreement on October 25, 2016, to Jviation, Inc., to provide Engineering and Consultant Services. CASP is requesting to add additional Services for a Cultural Resource Survey and a Master Drainage Study.

	Approval Date	Dollar Amounts
Original Task Order Agreement for Consultant and Engineering	10/25/2016	\$ 00.00
Services		
Task Order One Consultant and Engineering Services	03/01/2017	\$119,371.00
Task Order Two Consultant and Engineering Services (Cancelled)	02/21/2018	\$ 00.00
Task Order Three Consultant and Engineering Services	08/17/2018	\$ 17,045.00
Task Order Four Consultant and Engineering Services	04/09/2019	\$ 89,113.00
Task Order Five Consultant and Engineering Services	05/10/2019	\$ 21,160.00
Task Order Six Consultant and Engineering Services	10/01/2019	\$964,667.18

The Agreement breakdowns as follows:

Amendment One - First Year Renewal	12/03/2019	\$ 00.00
Cancellation letter issued to cancel FBO Project and reduce the agreement total amount for Task Order Six	10/13/2020	(-\$530,712.00)
Task Order Seven Consultant and Engineering Services	11/10/2020	\$ 23,890.00
Amendment Two - Second Year Renewal	11/10/2020	\$ 00.00
Task Order Eight-Cultural Resource Survey and a Master Drainage Study		\$ 259,800.00
AGREEMENT TO	\$964,334.18	

The recommendation is that the Board of County Commissioners approves Task Order Eight with Jviation Inc., for a Cultural Resource Survey and a Master Drainage Study. The Agreement total value with all Task Orders and Amendments issued is \$964,334.18.

AGENCIES, DEPARTMENTS OR OTHER OFFICES INVOLVED:

Colorado Air and Space Port

ATTACHED DOCUMENTS:

Resolution

FISCAL IMPACT:

Please check if there is no fiscal impact . If there is fiscal impact, please fully complete the section below.

Fund: 43					
Cost Center: 4302					
			Object Account	Subledger	Amount
Current Budgeted Revenue FAA G	rant:				
Current Budgeted Revenue CDOT	Grant:				
Additional Revenue not included in	Current Budget		4302.5255	43022103	69,000.00
Additional Revenue not included in	Current Budget				
Total Revenues:					69,000.00
			Object Account	Subledger	Amount
Current Budgeted Operating Expen	diture:		4302.7685	43022103	74,800.00
Current Budgeted Operating Expen	diture:		4302.7685	43022101	185,000.00
Add'l Operating Expenditure not in	cluded in Currer	nt Budget:			
Current Budgeted Capital Expendit	ure:				
Total Expenditures:					259,800.00
New FTEs requested:	YES	NO NO			
Future Amendment Needed:	YES	🖂 NO			

Additional Note:

The Additional Revenue not included in the Current Budget is from FAA CARES act grant 3-08-0016-043-2020 for \$69,000. The Cultural Resource Survey is partially offset by this grant revenue.

Revised 06/2016

RESOLUTION APPROVING TASK ORDER EIGHT BETWEEN ADAMS COUNTY AND JVIATION, INC., TO PROVIDE A CULTURAL SURVEY AND MASTER DRAINAGE STUDY FOR THE COLORADO AIR AND SPACE PORT

WHEREAS, on October 25, 2016, the Board of County Commissioners approved an Agreement with Jviation, Inc., to provide on-call Design and Engineering Services, on a task order basis, for the Colorado Air and Space Port; and,

WHEREAS, the Colorado Air and Space Port is in need of a Cultural Survey and a Master Drainage Study; and,

WHEREAS, Jviation, Inc., agrees to provide the services in the not to exceed amount of \$259,800.00 for a total contract amount of \$964,334.18.

NOW, THEREFORE, BE IT RESOLVED, by the Board of County Commissioners, County of Adams, State of Colorado, that Task Order Eight between Adams County and Jviation, Inc., to provide a Cultural Survey and Master Drainage Study for the Colorado Air and Space Port is hereby approved.

BE IT FURTHER RESOLVED, that the Chair of the Board of County Commissioners is hereby authorized to sign Task Order Eight to the Agreement with Jviation, Inc., on behalf of Adams County, after negotiation and approval as to form is completed by the County Attorney's Office.



PUBLIC HEARING AGENDA ITEM

DATE OF PUBLIC HEARING: May 25, 2021

SUBJECT: Onsite Auto Parts, and General Automotive Lubricants

FROM: Raymond H. Gonzales, County Manager Alisha Reis, Deputy County Manager Nancy Duncan, Budget & Finance Director Jennifer Tierney Hammer, Procurement & Contracts Manager

AGENCY/DEPARTMENT: Facilities and Fleet Management Department

HEARD AT STUDY SESSION ON: N/A

AUTHORIZATION TO MOVE FORWARD: YES NO

RECOMMENDED ACTION: That the Board of County Commissioners approves Amendment Three to renew the Agreement with Elliott Auto Supply, Inc., d.b.a. Factory Motor Parts for onsite auto parts, and general automotive lubricants.

BACKGROUND:

In 2017, the Board of County Commissioners approved an Agreement with Elliott Auto Supply, Inc., d.b.a. Factory Motor Parts, to provide onsite auto parts and general automotive lubricants for the Fleet Division.

The Facilities and Fleet Management Department operates its own maintenance facility, and their parts inventory is vendor-owned, and housed at the Fleet maintenance facility. In conjunction, the County operates a second Fleet maintenance facility and their parts inventory is County-owned and housed at the Strasburg maintenance facility.

Factory Auto Parts has requested a labor cost increase of 3.25%, which staff feels is fair and reasonable. The Facilities and Fleet Management Department is pleased with the Onsite Auto Parts and General Automotive Lubricants service provided by Factory Motor Parts. The Agreement breakdown is as follows:

Original Agreement	Approved 5/2/2017	Term 6/20/2017-6/20/2019
Amendment One	Approved 7/9/2019	Extend Term to 6/20/2020
Amendment Two	Approved 6/30/2020	Extend Term to 6/20/2021
Amendment Three		Extend Term to 6/20/2022

The recommendation is to approve Amendment Three to renew the Agreement with Elliott Auto Supply, Inc., d.b.a. Factory Motor Parts in accordance with the original fee schedule plus a 3.25% labor increase for Onsite Auto Parts and General Automotive Lubricants Service.

AGENCIES, DEPARTMENTS OR OTHER OFFICES INVOLVED:

Facilities and Fleet Management Department

ATTACHED DOCUMENTS:

Resolution

FISCAL IMPACT:

Please check if there is no fiscal impact . If there is fiscal impact, please fully complete the section below.

Fund: 6

Cost Center: 9111, 9114, 9115

			Object Account	Subledger	Amount
Current Budgeted Revenue:					
Additional Revenue not included i	n Current Budge	t:			
Total Revenues:					
			Object Account	Subledger	Amount
Current Budgeted Operating Exper	nditure:		7425.07, 7240, 7490		\$881,750
Add'l Operating Expenditure not in	ncluded in Curren	nt Budget:			
Current Budgeted Capital Expendi	ture:				
Add'l Capital Expenditure not incl	uded in Current I	Budget:			
Total Expenditures:					\$881,750
New FTEs requested:	YES	NO NO			
Future Amendment Needed:	YES				

Additional Note:

RESOLUTION APPROVING AMENDMENT THREE TO THE AGREEMENT BETWEEN ADAMS COUNTY AND ELLIOTT AUTO SUPPLY, INC., D.B.A. FACTORY MOTOR PARTS FOR ONSITE AUTO PARTS AND GENERAL AUTOMOTIVE LUBRICANT SERVICES

WHEREAS, on June 20, 2017, the Board of County Commissioners approved an Agreement with Elliott Auto Supply, Inc., d.b.a. Factory Motor Parts to provide Onsite Auto Parts and General Automotive Lubricant Services; and,

WHEREAS, the County and Elliott Auto Supply, Inc., d.b.a. Factory Motor Parts mutually agree to amend the Agreement to extend the term for one additional year; and,

WHEREAS, Elliott Auto Supply, Inc., d.b.a. Factory Motor Parts agrees to provide the Onsite Auto Parts and General Automotive Lubricant Services in accordance with the original fee schedule and an increase of 3.25% to the labor costs.

NOW, THEREFORE, BE IT RESOLVED, by the Board of County Commissioners, County of Adams, State of Colorado, that Amendment Three to the Agreement between Adams County and Elliott Auto Supply, Inc., d.b.a. Factory Motor Parts to provide Onsite Auto Parts and General Automotive Lubricant Services is hereby approved.

BE IT FURTHER RESOLVED, that the Chair is hereby authorized to sign Amendment Three to the Agreement with Elliott Auto Supply, Inc., d.b.a. Factory Motor Parts on behalf of Adams County, after negotiation and approval as to form is completed by the County Attorney's Office.



PUBLIC HEARING AGENDA ITEM

DATE OF	PUBLIC HEARING: May 25, 2021
SUBJECT:	Dahlia Street Roadway and Drainage Improvements
FROM:	Raymond H. Gonzales, County Manager Alisha Reis, Deputy County Manager Nancy Duncan, Budget & Finance Director Jennifer Tierney Hammer, Procurement & Contracts Manager
AGENCY/I	DEPARTMENT: Public Works Department
HEARD A	Γ STUDY SESSION ON: N/A
AUTHORI	ZATION TO MOVE FORWARD: 🗌 YES 🗌 NO
	ENDED ACTION: That the Board of County Commissioners approves an Agreement with inc., for Construction Services for the Dahlia Street Roadway and Drainage Improvements

BACKGROUND:

The Dahlia Street Roadway and Drainage Improvements - SH 224 and E 78th Avenue (the Project) is located in unincorporated Adams County. The project will construct 0.6 miles of roadway and drainage improvements. The project consists of widening the roadway, providing on street bicycle lanes, installation of curb, gutter, sidewalk, curb ramps, new storm sewer trunkline along the corridor, adding street lighting and relocating utilities.

A formal Invitation for Bids for Construction Services was solicited through BidNet. Bids were opened on April 2, 2021, and five bids were submitted. After verifying the unit bid prices for each company, the Public Works Department confirmed that IHC Scott, Inc., is the lowest responsive and responsible bidder.

A summary of the evaluation and results is in the table below:

RANK	BIDDER	TOTAL BID
1	IHC Scott, Inc.	\$7,715,244.40
2	American Civil Constructors	\$7,785,469.70
3	Jalisco International, Inc.	\$8,387,931.25
4	Hamon Infrastructure, Inc.	\$8,480,500.00
5	Concrete Express, Inc.	\$10,436,952.35

The recommendation is that the Board of County Commissioners approves an Agreement with IHC Scott, Inc., for Construction Services for the Dahlia Street Roadway and Drainage Improvement project in the not to exceed amount of \$7,715,244.40.

AGENCIES, DEPARTMENTS OR OTHER OFFICES INVOLVED:

Public Works Department

ATTACHED DOCUMENTS:

Resolution

FISCAL IMPACT:

Please check if there is no fiscal impact . If there is fiscal impact, please fully complete the section below.

Fund: 13

Cost Center: 3056

	Object Account	Subledger	Amount
Current Budgeted Revenue:			
Additional Revenue not included in Current Budget:			
Total Revenues:			

			Object Account	Subledger	Amount
Current Budgeted Operating Expe	enditure:				
Add'l Operating Expenditure not included in Current Budget:					
Current Budgeted Capital Expenditure:		9135	30561604	15,000,000	
Add'l Capital Expenditure not included in Current Budget:					
Total Expenditures:				\$15,000,000.00	
New FTEs requested:	YES	NO NO			

Future Amendment Needed:	YES	🛛 NO
--------------------------	------------	------

Additional Note:

RESOLUTION APPROVING AN AGREEMENT BETWEEN ADAMS COUNTY AND IHC SCOTT, INC., FOR CONSTRUCTION SERVICES FOR THE DAHLIA STREET ROADWAY AND DRAINAGE IMPROVEMENT PROJECT

WHEREAS, IHC Scott, Inc., submitted a proposal on April 2, 2021, to provide Construction Services for the Dahlia Street Roadway and Drainage Improvements Project-SH 224 to E 78th Ave for the Public Works department; and,

WHEREAS, after verifying the unit bid prices, it was determined that IHC Scott, Inc., was the lowest, responsive and responsible bidder; and,

WHEREAS, IHC Scott, Inc., agrees to provide the services for the Dahlia Street Roadway and Drainage Improvements project in the not to exceed amount of \$7,715,244.40.

NOW, THEREFORE, BE IT RESOLVED, by the Board of County Commissioners, County of Adams, State of Colorado, that the Agreement between Adams County and IHC Scott, Inc., to provide Construction Services for the Dahlia Street Roadway and Drainage Improvement Project is hereby approved.

BE IT FURTHER RESOLVED, that the Chair is hereby authorized to sign the Agreement with IHC Scott, Inc., on behalf of Adams County, after negotiation and approval as to form is completed by the County Attorney's Office.



PUBLIC HEARING AGENDA ITEM

DATE OF PUBLIC HEARING: May 25, 2021
SUBJECT: County-wide Printing Services
FROM: Raymond H. Gonzales, County Manager; Alisha Reis, Deputy County Manager; Nancy Duncan, Budget & Finance Director; Jennifer Tierney Hammer, Procurement and Contracts Manager
HEARD AT STUDY SESSION ON: N/A
AUTHORIZATION TO MOVE FORWARD: YES NO
RECOMMENDED ACTION: That the Board of County Commissioners approves an Agreement with Egan Printing Company for County-wide Printing Services.

BACKGROUND:

County-wide printing services are needed to provide various document printing services, such as letterhead, business cards, envelopes, and various County forms for Adams County Government departments and elected officials.

A formal Request for Proposal (RFP) was posted to Bidnet on March 18, 2021. Three proposals were received. The proposals were evaluated on the following criteria:

- Experience of the firm
- Project Approach
- Online Ordering System Services
- References/Past Performance

After a thorough evaluation, it was determined that Egan Printing Company provided the most responsive and responsible proposal.

It is recommended that the agreement between Adams County and Egan Printing Company be approved in the estimated not to exceed amount of \$302.900, for a three-year term, averaging \$100,966.67 per year. This amount was proposed based on the highest volume usage counts.

AGENCIES, DEPARTMENTS OR OTHER OFFICES INVOLVED:

Countywide Departments

ATTACHED DOCUMENTS:

Resolution

FISCAL IMPACT:

Please check if there is no fiscal impact . If there is fiscal impact, please fully complete the section below.

Fund(s): 00001, 00015, 00034, 00035

Cost Center(s): Multiple

	Object	Subledger	Amount
	Account		
Current Budgeted Revenue:			
Additional Revenue not included in Current Budget:			
Total Revenues:			

	Object	Subledger	Amount
	Account		
Current Budgeted Operating Expenditure:	8025		\$100,967
Add'l Operating Expenditure not included in Current Budget:			
Current Budgeted Capital Expenditure:			
Add'l Capital Expenditure not included in Current Budget:			
Total Expenditures:		_	\$100,967

New FTEs requested:	YES	NO NO
Future Amendment Needed:	YES	🖂 NO

Additional Notes:

RESOLUTION APPROVING AGREEMENT BETWEEN ADAMS COUNTY AND EGAN PRINTING COMPANY FOR COUNTY-WIDE PRINTING SERVICES

WHEREAS, on April 6, 2021, Egan Printing Company submitted a proposal for County-wide Printing Services; and,

WHEREAS, after review, Egan Printing Company is determined to be the most responsive and responsible proposer; and,

WHEREAS, Egan Printing Company agrees to provide County-wide Printing Services for an estimated amount of \$100,966.67, per year for a three-year term, in the total, not to exceed amount of \$302,900.00.

NOW, THEREFORE, BE IT RESOLVED, by the Board of County Commissioners, County of Adams, State of Colorado, that the Agreement between Adams County and Egan Printing Company for County-wide Printing Services is hereby approved.

BE IT FURTHER RESOLVED, that the Chair is hereby authorized to sign the Agreement with Egan Printing Company on behalf of Adams County, after negotiation and approval as to form is completed by the County Attorney's Office.



PUBLIC HEARING AGENDA ITEM

DATE OF PUBLIC HEARING: May 25, 2021

SUBJECT: National Association of Counties 2022 Conference

FROM: Raymond H. Gonzales

AGENCY/DEPARTMENT: County Manager's Office

HEARD AT STUDY SESSION ON

AUTHORIZATION TO MOVE FORWARD: YES NO

RECOMMENDED ACTION: That the Board of County Commissioners Approves Resolution authorizing the County Manager to sign the Memorandum of Understanding for Services Provide for the National Associations of Counties Annual Conference in July 2022.

BACKGROUND:

The National Association of Counties (NACo) strengthens America's counties, serving nearly 40,000 county elected officials and 3.6 million county employees. Founded in 1935, NACo unites county officials to advocate county priorities in federal policymaking, promote exemplary county policies and practices, nurture leadership skills and expand knowledge networks, optimize county and taxpayer resources and cost savings, and enrich the public's understanding of county government.

The National Associations of Counties (NACo) is hosting their annual conference in 2022 at the Gaylord of the Rockies Hotel in Aurora, Adams County, Colorado and would like to form a partnership with Adams County to assist in the design, planning and hosting members of NACo throughout the United States.

AGENCIES, DEPARTMENTS OR OTHER OFFICES INVOLVED:

County Manager's Office County Attorney's Office

ATTACHED DOCUMENTS:

Resolution

Revised 06/2016

FISCAL IMPACT:

Please check if there is no fiscal impact \boxtimes . If there is fiscal impact, please fully complete the section below.

Fund:

Cost Center:

	Object Account	Subledger	Amount
Current Budgeted Revenue:			
Additional Revenue not included in Current Budget:			
Total Revenues:			

	Object	Subledger	Amount
	Account		
Current Budgeted Operating Expenditure:			
Add'l Operating Expenditure not included in Current Budget:			
Current Budgeted Capital Expenditure:			
Add'l Capital Expenditure not included in Current Budget:			
Total Expenditures:			

New FTEs requested:	YES	
Future Amendment Needed:	YES	

Additional Note:

Current budget impact unknown due to the County and NACo being in the initial stages of design and planning for the conference. Periodically updates will be given to the Board of County Commissioners.

RESOLUTION APPROVING MEMORANDUM OF UNDERSTANDING BETWEEN ADAMS COUNTY AND THE NATIONAL ASSOCIATION OF COUNTIES FOR SERVICES FOR THE ANNUAL CONFERENCE IN JULY 2022

WHEREAS, National Association of Counties is planning its annual conference to be held in Aurora, Adams County, Colorado; and,

WHEREAS, National Association of Counties selected Adams County to be the host county for the annual conference; and,

WHEREAS, by means of the attached Memorandum of Understanding, the parties wish to set forth their respective obligations for the annual conference.

NOW, THEREFORE, BE IT RESOLVED, by the Board of County Commissioners, County of Adams, State of Colorado, that the Memorandum of Understanding between Adams County and National Association of Counties for services for the annual conference in July 2022 is hereby approved.

BE IT FURTHER RESOLVED, that the County Manager is hereby authorized to sign said Memorandum of Understanding on behalf of Adams County, after negotiation and approval as to form is completed by the County Attorney's Office.



PUBLIC HEARING AGENDA ITEM

DATE OF PUBLIC HEARING: May 25, 2021

SUBJECT: National Association of Counties 2022 Conference

FROM: Raymond H. Gonzales

AGENCY/DEPARTMENT: County Manager's Office

HEARD AT STUDY SESSION ON

AUTHORIZATION TO MOVE FORWARD: VES NO

RECOMMENDED ACTION: That the Board of County Commissioners Approves Resolution authorizing the County Manager to sign the Memorandum of Understanding for Services Provide From Colorado Counties Incorporated for the National Association of Counties Annual Conference in July 2022.

BACKGROUND:

The National Associations of Counties (NACo) is hosting their annual conference in 2022 at the Gaylord of the Rockies Hotel in Aurora, Adams County, Colorado and would like to form a partnership with Adams County to assist in the design, planning and hosting members of NACo throughout the United States.

Adams County has selected Colorado Counties Incorporated to provide services for the National Association of Counties Annual Conference.

AGENCIES, DEPARTMENTS OR OTHER OFFICES INVOLVED:

County Manager's Office County Attorney's Office

ATTACHED DOCUMENTS:

Resolution

FISCAL IMPACT:

Please check if there is no fiscal impact . If there is fiscal impact, please fully complete the section below.

Fund:

Cost Center:

	Object Account	Subledger	Amount
Current Budgeted Revenue:			
Additional Revenue not included in Current Budget:			
Total Revenues:			

	Object Account	Subledger	Amount
Current Budgeted Operating Expenditure:			
Add'l Operating Expenditure not included in Current Budget:			
Current Budgeted Capital Expenditure:			
Add'l Capital Expenditure not included in Current Budget:			
Total Expenditures:			60,000.00

New FTEs requested:	YES	NO NO
Future Amendment Needed:	YES	🖂 NO

Additional Note:

RESOLUTION APPROVING MEMORANDUM OF UNDERSTANDING BETWEEN ADAMS COUNTY AND COLORADO COUNTIES INCORPORATED TO PROVIDE SERVICES AT THE JULY 2022 NATIONAL ASSOCIATION OF COUNTIES CONFERENCE

WHEREAS, National Association of Counties is planning its annual conference to be held in Aurora, Adams County, Colorado; and,

WHEREAS, National Association of Counties selected Adams County to be the host county for the annual conference and to provide various services at the annual conference; and,

WHEREAS, Adams County has selected Colorado Counties Incorporated to provide a portion of the services for the National Association of Counties annual conference in July 2022; and,

WHEREAS, Colorado Counties Incorporated will provide said services for Adams County for the National Association of Counties Annual Conference in the amount not to exceed \$60,000.00.

NOW, THEREFORE, BE IT RESOLVED, by the Board of County Commissioners, County of Adams, State of Colorado, that the Memorandum of Understanding between Adams County and Colorado Counties Incorporated to provide services at the July 2022 National Association of Counties conference is hereby approved.

BE IT FURTHER RESOLVED, that the County Manager is hereby authorized to sign said Memorandum of Understanding on behalf of Adams County, after negotiation and approval as to form is completed by the County Attorney's Office.



COMMUNITY AND ECONOMIC DEVELOPMENT DEPARTMENT

CASE NO.: PLT2021-00005

CASE NAME: Evelyn Acres Subdivision Exemption

TABLE OF CONTENTS

EXHIBIT 1 – BoCC Staff Report

EXHIBIT 2- Maps

- 2.1 Aerial Map
- 2.2 Zoning Map
- 2.3 Future Land Use Map
- 2.4 Simple Map

EXHIBIT 3- Applicant Information

- 3.1 Applicant Written Explanation
- 3.2 Exemption Plat

EXHIBIT 4- Referral Comments

4.1 Referral Comments (Adams County) 4.2 Referral Comments (Brighton Fire and Rescue) 4.3 Referral Comments (CDOT) 4.4 Referral Comments (City of Commerce City) 4.5 Referral Comments (DWR) 4.6 Referral Comments (RTD) 4.7 Referral Comments (TCHD) 4.8 Referral Comments (United Power) 4.9 Referral Comments (Xcel)

EXHIBIT 5- Public Comments 5.1 Public Comment (Palmer)

EXHIBIT 6- Associated Case Materials

- 6.1 Request for Comments
- 6.2 Public Hearing Notice
- 6.3 Newspaper Publication
- 6.4 Referral Agency Labels
- 6.5 Property Owner Labels
- 6.6 Certificate of Posting



COMMUNITY AND ECONOMIC DEVELOPMENT DEPARTMENT STAFF REPORT

Board of County Commissioners

May 25, 2021

CASE No.: PLT2021-00005	CASE NAME: Evelyn Acres Subdivision Exemption
Owners' Names:	Lammers Family Trust
Applicants' Names:	Steve Kunshier, Maiker Housing Partners
Applicants' Addresses:	3033 W. 71st Avenue. Suite 100 Westminster, CO 80030
Locations of Request:	14831 Chambers Rd. Brighton, Colorado 80601
Nature of Request:	Subdivision Exemption to create two parcels of approximately 31
	acres and 5 acres in size
Zone District:	Agricultural-1 (A-1)
Site Size:	36.7 acres
Proposed Uses:	Single-family residential
Existing Use:	Single-family residential
Hearing Date(s):	BoCC: May 25, 2021 / 9:30 a.m.
Report Date:	April 27, 2021
Case Manager:	Layla Bajelan, Long Range Planner II
Recommendation:	Approval with 2 Findings-of-Fact and 1 Note

SUMMARY OF PREVIOUS APPLICATIONS

The property is considered legal nonconforming as there are two single family dwellings on a single Agriculture-1 (A-1) zoned parcel. The first home was constructed on the property in 1949 and the second home was constructed on the property in 1969. Both dwellings are being served by a well that was permitted on the property prior to 1972.

The applicant has submitted a "will serve" letter from the City of Brighton for their proposed mixed-use development that is planned within the City of Brighton.

The applicant and property owner are aware that if any additional water rights for the parcel are needed, they would need to be approved through a court approved augmentation plan.

SUMMARY OF APPLICATION

Background

The applicant, Steven Kunshier, with Maiker Housing Partners, is requesting a Subdivision Exemption to split the 36.7 acre parcel into two parcels. Lot 1 is proposed to be roughly 31 acres and lot 2 is proposed to be roughly 5 acres. The applicant is proposing to annex the 31-acre parcel into the City of Brighton and develop the property with a mixed-use housing project. Maiker Housing Partners serves as the Housing Authority for Adams County and works with the community to invest in opportunities that will increase housing affordability.

The proposed 5-acre parcel will remain in unincorporated Adams County.

Development Standards and Regulations Requirements

Subdivision Exemptions provide a method for the Board of County Commissioners to grant exemptions from the definitions of the terms "subdivision" and "subdivided land" for any division of land if the Board determines that such a division is not within the purpose of Article 28, Title 30 of the Colorado Revised Statutes.

Per Section 2-02-16 of the County's Development Standards and Regulations, there are two Criteria of Approval that must be considered before approving a Subdivision Exemption land use application. The first criterion requires that the proposal be consistent with the County's standards and regulations. This request is consistent with the County's Development Standards and Regulations, as the original parcel was legally created and both proposed lots will be in conformance with all the of the minimum requirements for the Agriculture-1 (A-1) zone district. The A-1 zone district requires a minimum lot size of 2.5 acres and a minimum lot width of 150 feet if the parcel is served by individual well and septic system. Lot 1 is proposed to be roughly 31 acres and have roughly 2,643 feet in lot width. Lot 2 is proposed to be roughly 5 acres and have roughly 345 feet of lot width. Both lots will meet all dimensional standards required in the A-1 zone district. There are currently no structures on Lot 1 and all structures on Lot 2 will meet all established setbacks in the A-1 zone district. In addition, the A-1 zone district outlines a maximum structure coverage of 7.5% of the lot if the parcel is serviced by individual well and septic. Both lots will be in conformance with this standard. The 5-acre parcel will retain the two existing single-family dwellings and all accessory structures. This request will not expand the nonconformity, as both dwellings were permitted on the lot and no additional dwelling will be permitted.

The second criterion requires that the proposal be for a division of land that has been determined not to be within the purpose of Article 28, Title 30 of the Colorado Revised Statutes. The Adams County Attorney's Office has verified that the proposal would be for a division of land within the purpose of Article 28, Title 30 of the Colorado Revised Statute. The subject parcel is zoned as A-1, which would not allow for commercial or industrial zoning.

Future Land Use Planning Designation and Goals of the Comprehensive Plan

The subject parcel is designated as Urban Residential by the Adams County Comprehensive Plan. The purpose of the Urban Residential Future Land Use is for single and multiple family housing, typically at urban densities of one dwelling per acre or greater. These areas are intended to provide for development of residential neighborhoods with a variety of housing types, with adequate urban services and transportation facilities. Urban residential areas may include supporting neighborhood commercial uses designed to serve the needs of nearby residents. The approval of the subdivision exemption will allow for the 31-acre parcel to annex into the City of Brighton and be developed with a density in conformance with the Future Land Use designation.

Much of the surrounding area is within the City of Brighton or has a Local Mixed-Use District Future Land Use designation, which is only found within the District Plan boundaries. The subject property is within the District Plan, which is a joint plan developed by the City of Brighton and Adams County that aims to provide thoughtfully planned developments that support mixed-use in some areas and agriculture preservation for historically important farmlands. The subject request would be in conformance with the District Plan, as the Plan designates the subject parcel as appropriate for annexation and mixed-use development within the City of Brighton.

The Balanced Housing Plan, which applies to all of Adams County, would support this request as the 31-acre parcel is proposed to be annexed into the City of Brighton, and Maiker Housing Partners proposes to develop a mixed-use residential and commercial development. While the housing will not be developed in unincorporated Adams County, the development will add additional missing middle housing to the City of Brighton. Goals in the Balanced Housing Plan include; (1) Improve and support housing opportunities for all residents in Adams County, (2) Foster an environment that promotes "balanced housing", and (3) Integrate development practices that increase diversity in housing stock. Strategies to achieve the outlined goals include promoting infill development and providing diversity of housing stock.

Site Characteristics:

The site is located at the southwest corner of the intersection of Chambers Road and Bromley Lane and is primarily surrounded by the City of Brighton. The parcel currently contains two older single-family homes and accessory buildings. The first home was constructed on the property in 1949 and the second home was constructed on the property in 1969. Both of the existing single-family dwellings are accessed from a single access from Chambers Rd to the east. Much of the northern portion of the parcel is undeveloped agricultural land.

Northwest	North	Northeast
City of Brighton	City of Brighton	City of Brighton
Multi-Family Residential	Single-Family Residential	Undeveloped
West	Subject Property	East
City of Brighton	<u>A-1</u>	City of Brighton
Multi-Family Residential	Single-Family Residential/	Undeveloped
	Agriculture	_
Southwest	South	Southeast
<u>A-1</u>	<u>A-1</u>	City of Brighton
Agriculture	Agriculture	Single-Family Residential

Surrounding Zoning Designations and Existing Use Activity:

Compatibility with the Surrounding Land Uses

The subject parcel is within the A-1 zone district. The purpose of the Agricultural-1 District is to provide a rural single-family dwelling district where the minimum lot area for a home site is intended to provide for a rural living experience. Limited farming uses are permitted including the keeping of a limited number of animals for individual homeowner's use. This district is primarily designed for the utilization and enjoyment of the County's rural environment.

The surrounding properties consist of A-1 properties or are within the City of Brighton. The properties within the City of Brighton are primarily developed with single or multi-family housing at densities much greater than allowed by the A-1 zone district. This request will only create one additional parcel, which could be developed with a single-family residence, if the property is not annexed into Brighton.

Staff Recommendation

Based upon the application, the criteria for Exemption from Subdivision approval, and a recent site visit, staff recommends **Approval** of this request with 2 Findings-of-Fact and 1 Note.

Findings-of-Fact:

- 1. The Subdivision Exemption is consistent with and conforms to these standards and regulations.
- 2. The Subdivision Exemption is a division of land determined not to be within the purpose of Article 28, Title 30 of the Colorado Revised Statutes and is consistent with one (1) of the following criteria:
 - a. Boundary line adjustments where no additional parcels are created (unplatted land only).
 - b. Exemptions creating additional parcels shall be permitted for parcels with more than one (1) principal residence provided all of the following criteria are met: (1) Each residence was constructed in conformance with the applicable County regulations in effect at the time the residence was constructed, and provided the structures were not previously considered uninhabitable or accessory to a principal residence (e.g., a guest house, resort or seasonal cabins used in conjunction with a lodge operation or housing for tenant labor); (2) Each residence shall have a documented history of continuous use as a single-family dwelling; and (3) Legal and physical access shall be provided to all parcels by public right-of-way or recorded easement, acceptable to the Adams County Director of Public Works in compliance with the Adams County Engineering Design and Construction Standards.
 - c. Other divisions of land affected by a deed recorded in the Office of the Adams County Clerk and Recorder that the Board of County Commissioners determines is not within the purposes of this resolution. If it is determined the applicant is using the exemption process to circumvent the subdivision regulations, the applicant shall be required to comply with the applicable sections of this resolution.

- d. The property which is the subject of the Exemption may not be within any recorded subdivision plat.
- e. The property which is the subject of the Exemption may not be zoned for commercial or industrial uses.

Note to the Applicant:

1. Any additional water rights for the property would need to be approved through a court approved augmentation plan.

CITIZEN COMMENTS

Number of Referrals to Property Owners	Number of Comments Received
606	1

All property owners and occupants within 1,000 feet of the subject property were notified of the request. Staff has received one public comment on this request. The public comment contained several questions about the Subdivision Exemption application and indicated opposition to the request based on the loss of agricultural lands, traffic concerns, and concerns related to the existing capacity of the schools.

REFERRAL AGENCY COMMENTS

Responding with Concerns:

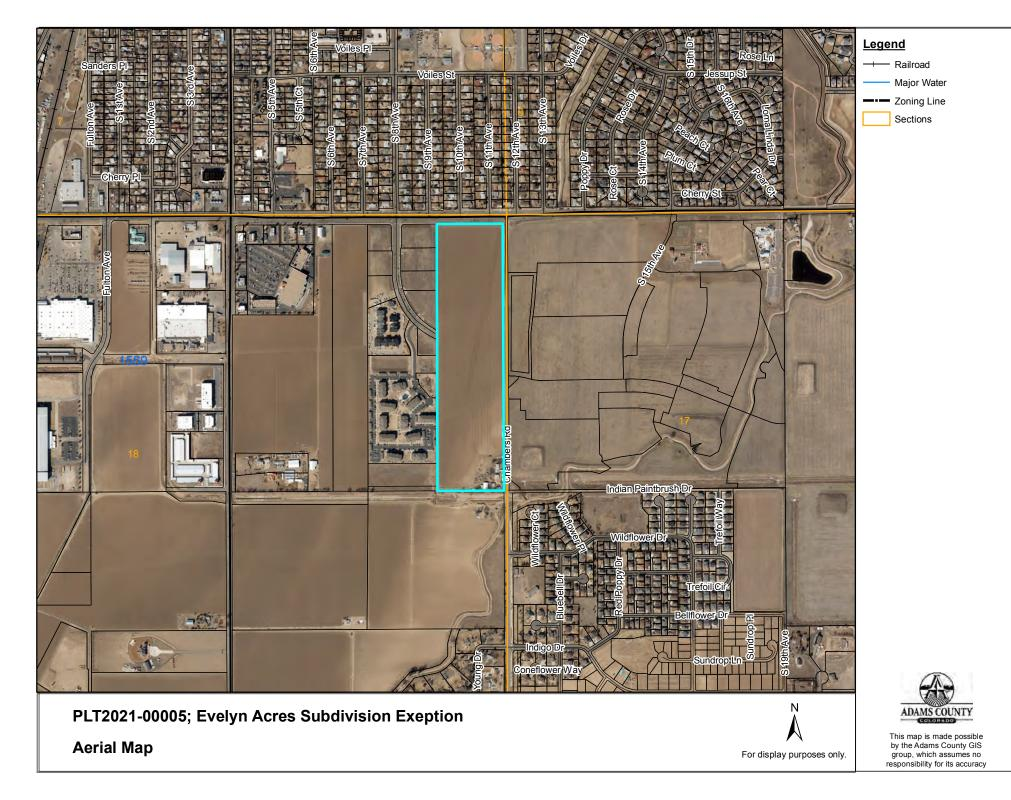
None.

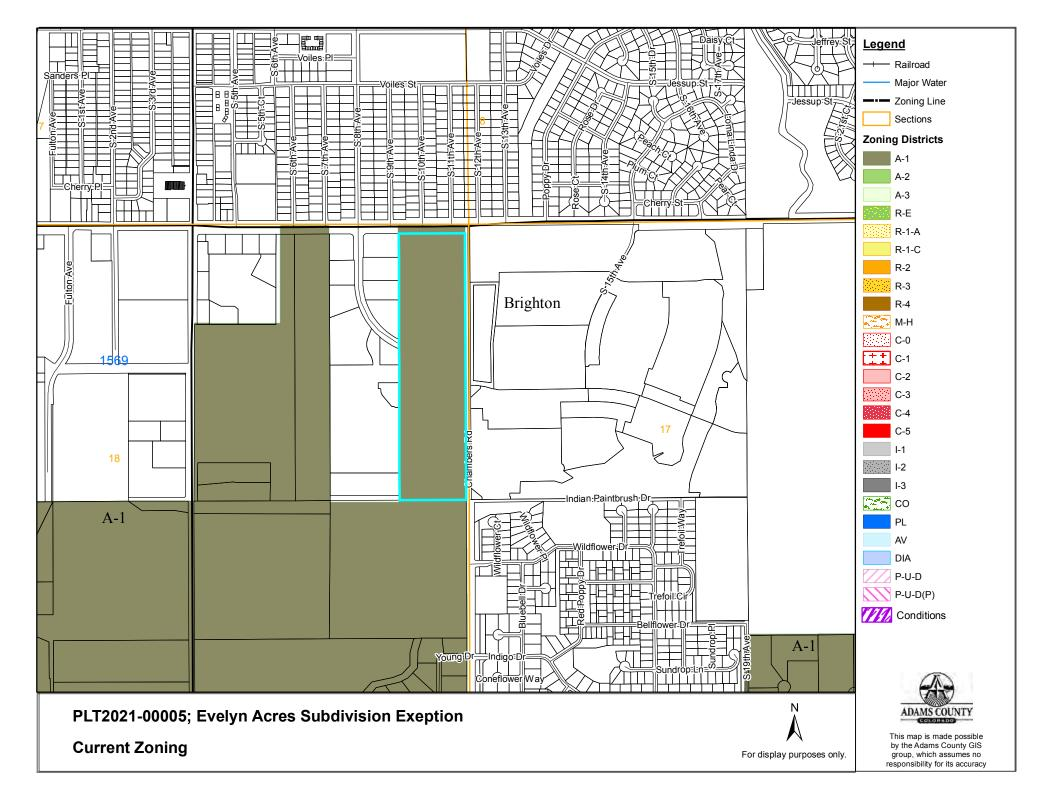
Responding without Concerns:

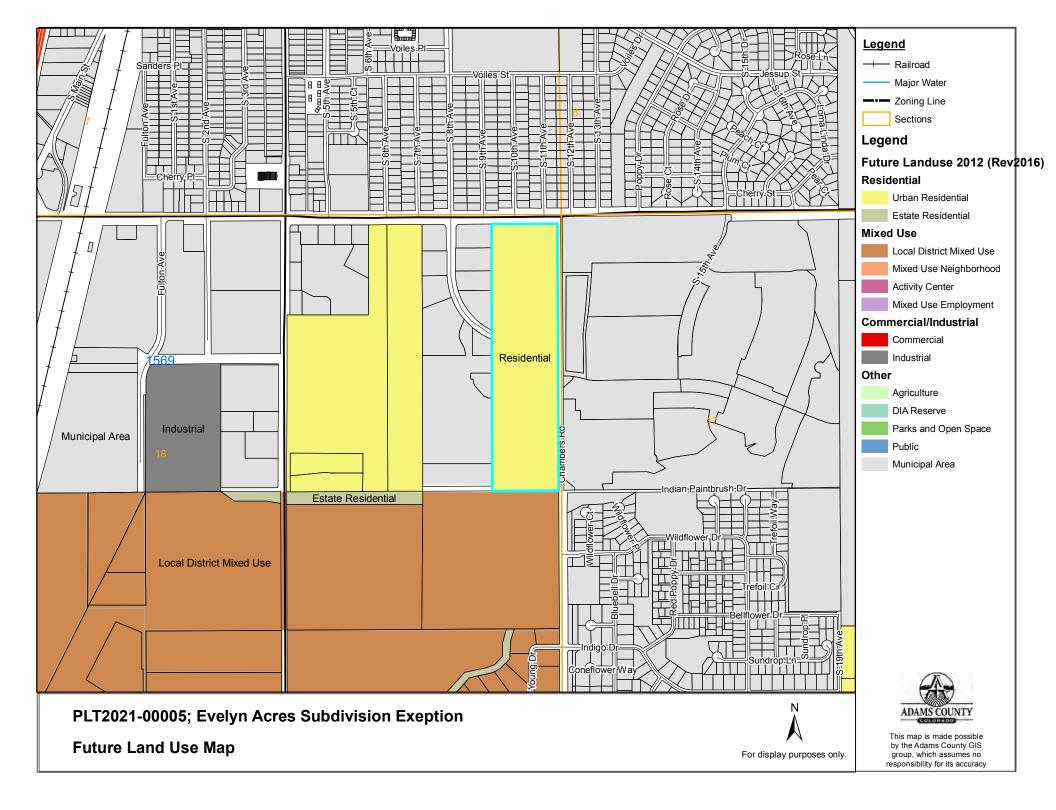
Adams County Treasurer's and Public Trustee Brighton Fire Rescue District Colorado Department of Transportation (CDOT) City of Commerce City Department of Water Resources (DWR) Regional Transportation District (RTD) Tri-County Health Department (TCHD) United Power Xcel Energy

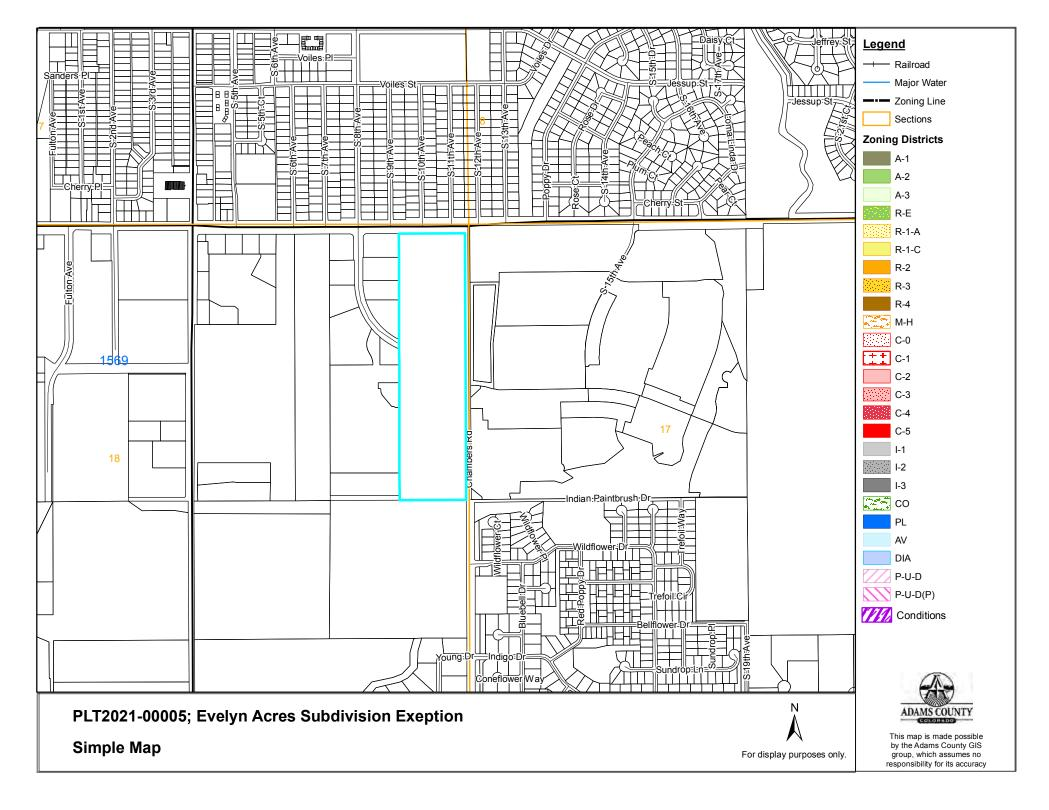
Notified but not Responding / Considered a Favorable Response:

Adams County Attorney's Office Adams County Community Safety & Wellbeing, Neighborhood Services Adams County Construction Inspection Adams County Metropolitan District Adams County Sheriff's Office Brighton School District 27J Bromley Park Metro District Century Link, Inc. City of Brighton Colorado Division of Wildlife Colorado Geological Survey Comcast Creekside South Estates Metro District Eagle Shadow Metro District Metro Wastewater Reclamation Prairie Center Metro No. 1 South Adams County Water and Sanitation District Todd Creek Farms Metro District #2 Todd Creek Village Metropolitan District Union Pacific Railroad United States Postal Service











3033 W. 71st Avenue, Suite 1000 > Westminster, CO 80030

B 303 227.2075

February 3, 2021

Written Explanation of the Project

Project: Evelyn Acres Subdivision Exemption

Maiker Housing Partners is applying on behalf of Lammers Family Trust (property owner) to split the approximately 36.885 acre site located at the southwest corner of Bromely Lane and Chambers Road (parcel # 0156918000010). Maiker Housing Partners is under contract to purchase the northern portion of approximately 31.885 acres with Lammers Family Trust and the lot split is a requirement for purchase. A letter authorizing Maiker Housing Partners to act on behalf of Lammers Family Trust is included with the application.

Maiker is applying for a subdivision exemption to split the property into two parcels. There will be one 31.885 acre parcel on the north and one 5 acre parcel to the south. The use of both parcels will remain Agricultural (A-1). Maiker will develop the larger parcel at a later date and will work with the City of Brighton to annex the property into Brighton and rezone the property. When Maiker develops the land, we anticipate the majority of the development will be residential with some commercial use potentially along Bromley Lane.

Please find the application for a subdivision exemption along with the required documents. Please feel free to contact me with any questions.

Sincerely,

Steve Kunshier

Steve Kunshier Director of Housing Development

EVELYN ACRES SUBDIVISION EXEMPTION

DEDICATION AND OWNERSHIP CERTIFICATE:

KNOW ALL MEN BY THESE PRESENTS THAT LAMMERS FAMILY TRUST, BEING THE SOLE OWNER OF A PARCEL OF LAND RECORDED IN QUIT CLAIM DEED, DATED 12-30-1993 AT BOOK 4229, PAGE 694 TO THE LAMMERS FAMILY TRUST, MORE PARTICULARLY DESCRIBED AS:

A PORTION OF THE EAST ONE-HALF OF THE EAST ONE-HALF OF THE NORTHEAST ONE-QUARTER OF SECTION 18, TOWNSHIP 1 SOUTH, RANGE 66 WEST OF THE 6TH P.M., EXCEPT THE NORTH 30 FEET AND EAST 30 FEET FOR RIGHT OF WAY PURPOSES, EXCEPT THAT PORTION CONVEYED TO THE CITY OF BRIGHTON, A HOME RULE MUNICIPALITY OF THE STATE OF COLORADO RECORDED MAY 23, 2006 AT RECEPTION NO. 20060523000527610 AND RE-RECORDED JUNE 28, 2006 AT RECEPTION NO. 20060628000655380. COUNTY OF ADAMS,

CITY OF BRIGHTON, STATE OF COLORADO.

MORE PARTICULARLY DESCRIBED AS COMMENCING AT THE SOUTHEAST CORNER OF THE NORTHEAST ONE-QUARTER OF SECTION 18, T1S, R66W OF THE 6TH P.M.

THENCE SOUTH 89° 42' 29" WEST 30.00' TO A POINT ON THE WEST ROW OF CHAMBERS ROAD, ALSO BEING THE POINT OF BEGINNING; THENCE CONTINUING ALONG THE SOUTH LINE OF THE NORTHEAST ONE-QUARTER, SOUTH 89° 42' 29" WEST, A DISTANCE OF 631.47; THENCE NORTH 0° 10' 21" WEST, A DISTANCE OF 2543.29' MORE OR LESS TO A POINT ON THE SOUTH RIGHT OF WAY LINE OF EAST BROMLEY LANE, AS DESCRIBED IN DEEDS RECORDED AT RECEPTION #20060523000527610 (05-23-2006) & 20060628000655380 (06-28-2006):

THENCE ALONG SAID SOUTH RIGHT OF WAY OF EAST BROMLEY LANE, NORTH 89° 38' 33" EAST, A DISTANCE OF 631.89', TO A POINT ON THE WEST RIGHT OF WAY OF CHAMBERS ROAD;

THENCE ALONG SAID WEST RIGHT OF WAY, SOUTH 00° 09; 47" EAST, A DISTANCE OF 2543.91' MORE OR LESS TO THE POINT OF BEGINNING.

CONTAINING 36.885 ACRES OR 1,606,717.53' SQUARE FEET OF LAND, MORE OR LESS.

HAVE LAID OUT, SUBDIVIDED AND PLATTED THE SAME INTO LOTS UNDER THE NAME AND STYLE OF EVELYN ACRES SUBDIVISION EXEMPTION-FINAL PLAT, COUNTY OF ADAMS, STATE OF COLORADO, THE UNDERSIGNED DO, BY THIS PLAT, GRANT AND CONVEY TO THE COUNTY OF ADAMS, ALL OF THE FOLLOWING AS SHOWN HEREON:

NOTE: A 10 FOOT WIDE UTILITY EASEMENT IS HEREBY DEDICATED ALONG THE FRONT LINE OF EACH LOT IN ADDITION A 10 FOOT WIDE DRY UTILITY EASEMENT IS HEREBY DEDICATED ALONG THE PERIMETER OF TRACTS, PARCELS AND OPEN SPACES WHERE APPLICABLE.

THE UNDERSIGNED DOES HEREBY DEDICATE, GRANT AND CONVEY TO ADAMS COUNTY THOSE PUBLIC EASEMENTS AS SHOWN ON THE PLAT; AND FURTHER RESTRICTS THE USE OF ALL PUBLIC EASEMENTS TO ADAMS COUNTY AND/OR ITS ASSIGNS, PROVIDED HOWEVER, THAT THE SOLE RIGHT AND AUTHORITY TO RELEASE OR QUITCLAIM ALL OR ANY SUCH PUBLIC EASEMENTS SHALL REMAIN EXCLUSIVELY VESTED IN ADAMS COUNTY.

EXECUTED THIS	DAY OF	20	
		L0	

OWNER:

SIGNATURE
TERRY LAMMERS, AS TRUSTEE FOR THE LAMMERS FAMILY TRUST, DATED DECEMBER 30, 1993

NOTARY CERTIFICATE

BY

STATE OF

COUNTY OF

ACKNOWLEDGED BEFORE ME ON THE ____ DAY OF ____ , AS

WITNESS MY HAND AND OFFICIAL SEAL

MY COMMISSION EXPIRES NOTARY PUBLIC

SS

OWNERSHIP AND TITLE DEDICATION:

A DULY AUTHORIZED OFFICE OF HEREBY CERTIFY THAT THE PARTIES EXECUTING THIS PLAT AS OWNERS OF THE ABOVE DESCRIBED PROPERTY ARE THE OWNERS THEREOF IN FEE SIMPLE: AND FURTHER. THAT ALL PUBLIC RIGHTS-OF-WAY ARE FREE AND CLEAR OF ALL LIENS AND ENCUMBRANCES.

AUTHORIZED OFFICIAL

TITLE COMPANY

DATE



GENERAL NOTES:

- DEFECT IN THIS SURVEY BE COMMENCED MORE THAN TEN YEARS FROM THE DATE OF THE CERTIFICATION.
- COMMITS A CLASS TWO (2) MISDEMEANOR PURSUANT TO STATE STATUTE 18-4-508. COLORADO REVISED STATUTE.
- FOR THIS LAND SURVEY PLAT.
- CAP (L.S. 33252) IN A RANGE BOX ASSUMED TO BEAR NORTH 00° 09' 47" EAST.
- 5. ALL LINEAR MEASUREMENTS WERE TAKEN USING THE U.S. SURVEY FOOT.
- 6. THIS PLAT WAS PREPARED IN MARCH 2021
- PSCO AND EASEMENT ON ITS STANDARD FORM.
- PROPERTY OWNERS.
- WHERE REQUIRED AS A PROVISION OF APPROVAL.

A PORTION OF THE NORTHEAST ONE-QUARTER OF SECTION 18, TOWNSHIP 1 SOUTH, RANGE 66 WEST OF THE 6TH P.M. CITY OF BRIGHTON, COUNTY OF ADAMS, STATE OF COLORADO. SHEET 1 OF 3

CASE NO. PLT 2021-00005

CERTIFICATION OF SURVEY:

I, KARL W. FRANKLIN, A LAND SURVEYOR LICENSED IN THE STATE OF COLORADO, HEREBY CERTIFY THAT THERE ARE NO EASEMENTS IN EVIDENE OR KNOWN BY ME TO EXIST ON OR ACROSS THE ABOVE-DESCRIVED PROPERTY EXCEPT AS SHOWN ON THIS PLAT. I FURTHER CERTIFY THAT I HAVE SURVEYED THIS PROPERTY AND THIS PLAT ACCURATELY AND PROPERTYLY SHOWS SAID PROPERTY, AND THAT ALL MONUMENTS EXIST AS SHOWN HEREON. THIS LAND SURVEY PLAT COMPLIES WITH SECTION 38-51-106, COLORADO REVISED STATUTES.



KARL W. FRANKLIN. COLORADO LICENSED PROFESSIONAL LAND SURVEYOR , P.L.S #37969 FOR OR ON BEHALF OF ALTITUDE LAND CONSULTANTS

BOARD OF COUNTY COMMISSIONERS APPROVAL:

APPROVED BY THE ADAMS COUNTY BOARD OF COUNTY COMMISSIONERS THIS _____ DAY OF ____

CHAIR

CLERK & RECORDER:

RECEPTION NO.

ACCEPTED FOR FILING IN THE OFFICE OF THE CLERK AND RECORDER OF ADAMS COUNTY AT BRIGHTON, COLORADO ON THIS __DAY OF __ ____20____, AT _____O'CLOCK _____.M.

COUNTY CLERK AND RECORDER

DEPUTY

1" = 3500'

1. NOTICE: ACCORDING TO COLORADO LAW YOU MUST COMMENCE ANY LEGAL ACTION BASED UPON ANY SUCH DEFECT IN THIS SURVEY WITHIN THREE YEARS AFTER YOU FIST DISCOVER SUCH DEFECT. IN NO EVENT MAY ANY ACTION BASED UPON ANY

2. ANY PERSON WHO KNOWINGLY REMOVES, ALTERS OR DEFACES ANY PUBLIC LAND SURVEY MONUMENT OR ACCESSORY

3. THE TITLE COMMITMENT NUMBER 100-N0025549-020JY, DATED APRIL 03, 2020 FROM FIDELITY NATIONAL TITLE WAS RELIED ON

4. BASIS OF BEARINGS: BEARINGS ARE BASED ON THE EAST LINE OF THE NORTHEAST ONE-QUARTER OF SECTION 18, TOWNSHIP 1 SOUTH, RANGE 66 WEST, BETWEEN A FOUND 3.25" ALUMINUM CAP (L.S. 22581) IN A RANGE BOX AND A FOUND 3.25" ALUMINUM

7. TEN FOOT WIDE UTILITY EASEMENTS ARE HEREBY DEDICATED ON PRIVATE PROPERTY ADJACENT TO THE FRONT LOT LINES OF EACH LOT IN THE SUBDIVISION. IN ADDITION, TEN FOOT WIDE DRY UTILITY EASEMENTS ARE HEREBY DEDICATED AROUND THE PERIMETER OF TRACTS, PARCELS AND/OR OPEN SPACE AREAS. THESE EASEMENTS ARE DEDICATED TO ADAMS COUNTY FOR THE BENEFIT OF THE APPLICABLE UTILITY PROVIDERS FOR THE INSTALLATION, MAINTENANCE AND REPLACEMENT OF UTILITIES.

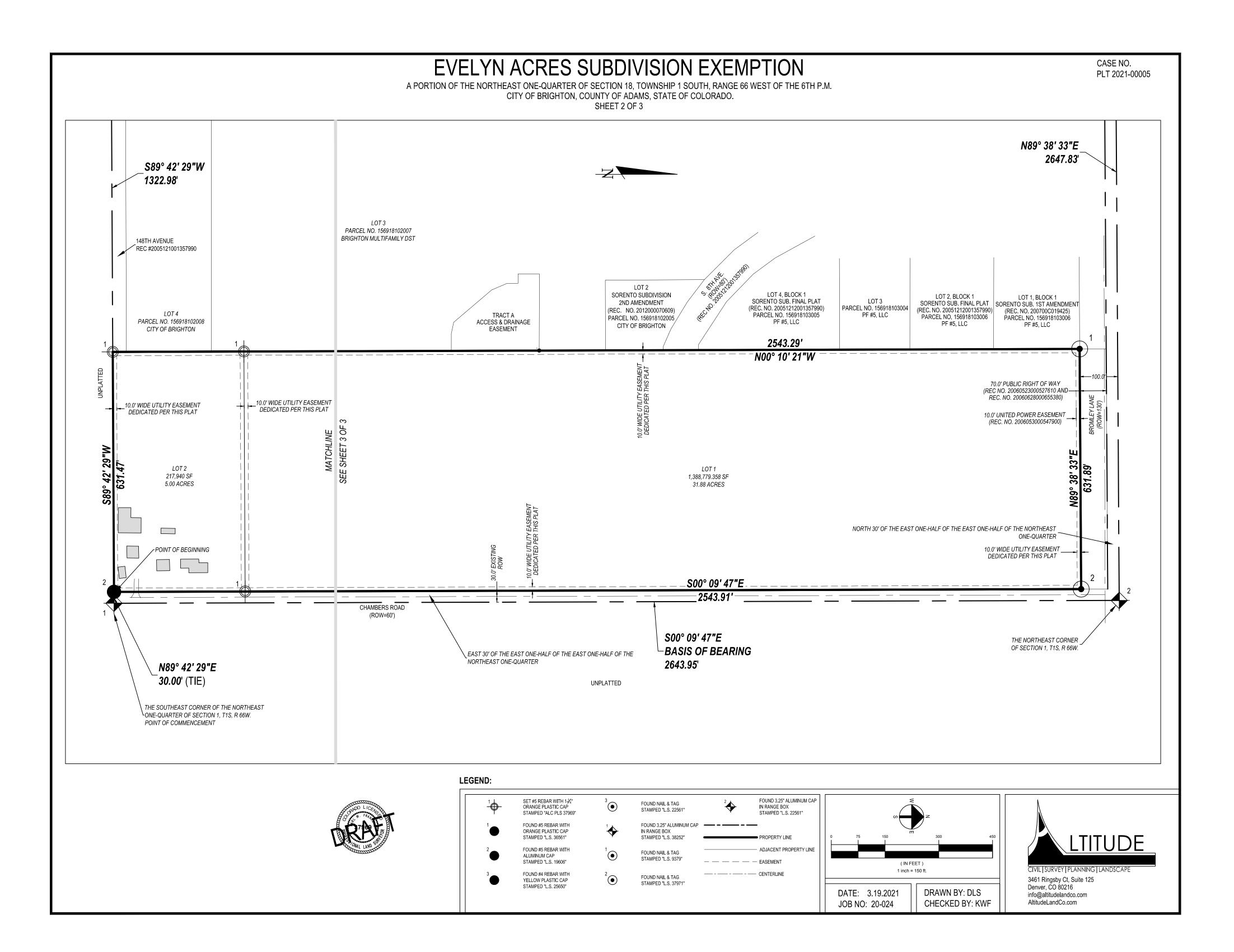
8. UTILITY EASEMENTS ARE DEDICATED TO ADAMS COUNTY FOR THE BENEFIT OF THE APPLICABLE UTILITY PROVIDERS FOR THE INSTALLATION, MAINTENANCE, AND REPLACEMENT OF ELECTRIC, GAS, TELEVISION, CABLE, AND TELECOMMUNICATIONS FACILITIES (DRY UTILITIES). UTILITY EASEMENTS SHALL ALSO BE GRANTED WITHIN ANY ACCESS EASEMENTS AND PRIVATE STREETS IN THE SUBDIVISIONS, PERMANENT STRUCTURES, IMPROVEMENTS, OBJECTS, BUILDINGS, WELLS, AND OTHER OBJECTS THAT MAY INTERFERE WITH THE UTILITY FACILITIES OR USE THEREOF (INTERFERING OBJECTS) SHALL NOT BE PERMITTED WITHIN SAID UTILITY EASEMENTS AND THE UTILITY PROVIDERS, AS GRANTEES, MAY REMOVE ANY INTERFERING OBJECTS AT NO COST TO SUCH GRANTEES, INCLUDING, WITH LIMITATION, VEGETATION. PUBLIC SERVICE COMPANY OF COLORADO (PSCO) AND IT'S SUCCESSORS RESERVE THE RIGHT TO REQUIRE ADDITIONAL EASEMENTS AND TO REQUIRE THE PROPERTY OWNERS TO GRANT

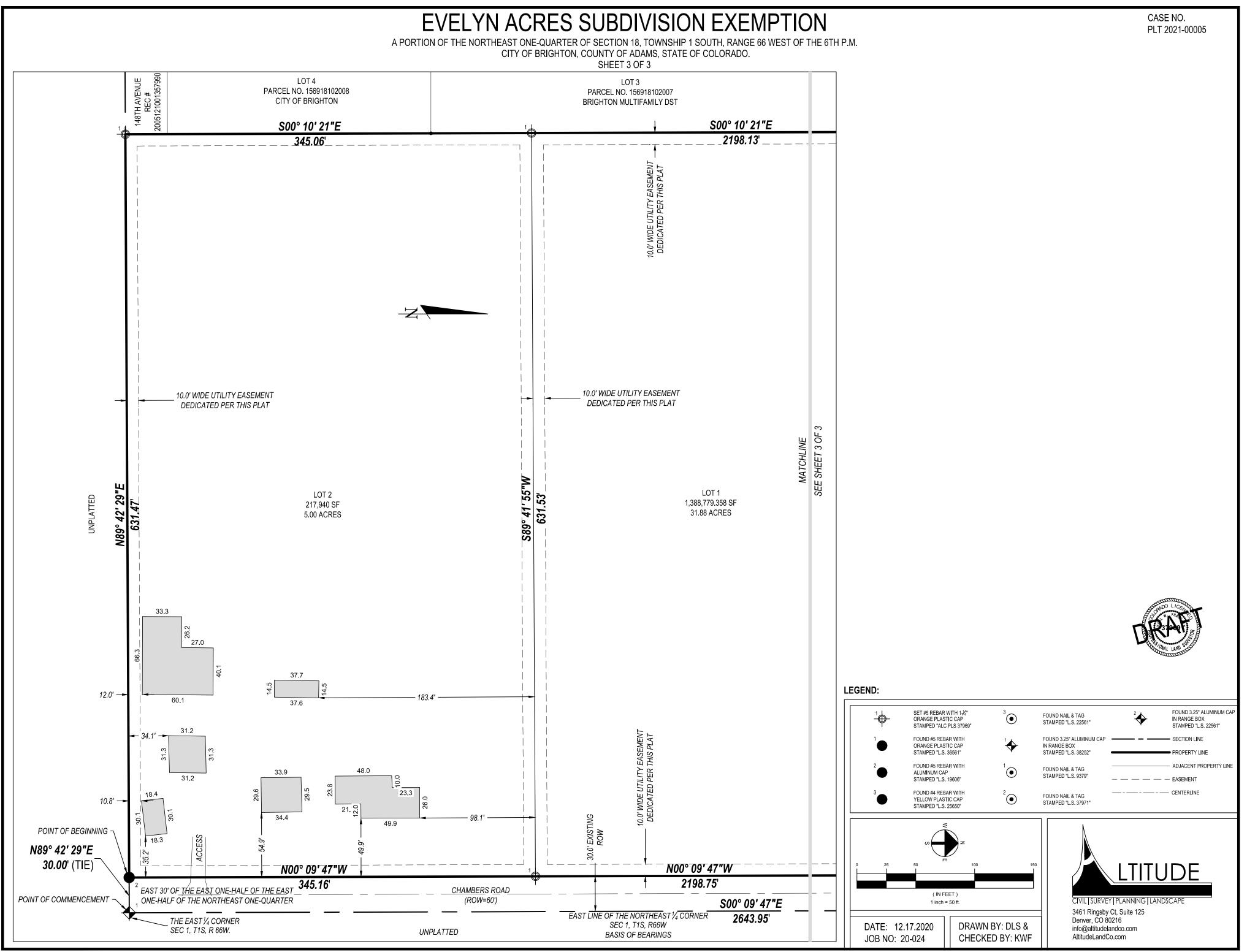
9. THE POLICY OF THE COUNTY REQUIRES THAT MAINTENANCE ACCESS SHALL BE PROVIDED TO ALL STORM DRAINAGE FACILITIES TO ASSURE CONTINUOUS OPERATIONAL CAPABILITY OF THE SYSTEM. THE PROPERTY OWNERS SHALL BE RESPONSIBLE FOR THE MAINTENANCE OF ALL DRAINAGE FACILITIES INCLUDING INLETS, PIPES, CULVERTS, CHANNELS, DITCHES, HYDRAULIC STRUCTURES, AND DETENTION BASINS LOCATED ON THEIR LAND UNLESS MODIFIED BY THE SUBDIVISION DEVELOPMENT AGREEMENT, SHOULD THE OWNER FAIL TO MAINTAIN SAID FACILITIES, THE COUNTY SHALL HAVE THE RIGHT TO ENTER SAID LAND FOR THE SOLE PURPOSE OF OPERATIONS AND MAINTENANCE. ALL SUCH MAINTENANCE COST WILL BE ASSESSED TO THE

10. ACCESS RIGHT ACROSS THE RIGHT-OF-WAY LINE OF MAJOR HIGHWAYS, PARKWAYS, STREETS OR FREEWAYS IS RESTRICTED

DATE: 3.19.2021 JOB NO: 20-024	DRAWN BY: DLS CHECKED BY: KWF

CIVIL | SURVEY | PLANNING | LANDSCAP 3461 Ringsby Ct, Suite 125 Denver, CO 80216 info@altitudelandco.com AltitudeLandCo.com





Community & Economic Development Department Development Services Division

www.adcogov.org



4430 South Adams County Parkway 1st Floor, Suite W2000B Brighton, CO 80601-8218 PHONE 720.523.6800 Fax 720.523.6967

Development Review Team Comments- 1st Review

Date: March 10, 2021 Project Number: PRE2021-00013 Project Name: Evelyn Acres Subdivision Exemption

Note to Applicant:

The following review comments and information from the Development Review Team is based on the information you submitted for the Subdivision Exemption Application. The Development Review Team review comments may change if you provide different information during a land use submittal/ building permit. Please contact the case manager if you have any questions.

Also, please note where "Section" is referenced, it is referring to the appropriate section of the Adams County Development Standards and Regulations.

Your RCC meeting will be held on Friday, March 19, 2021 from 1:45 p.m. to 2:30 p.m.

Commenting Division: Development Services, Planning Name of Reviewer: Layla Bajelan, Planner II- Long Range Planning Email: <u>LBajelan@adcogov.org</u> / 720-523-6863

PLN01: Request: Subdivision Exemption to create two lots. Lot one is proposed to be roughly 31 acres and lot two is proposed to be roughly 5 acres.

PLN02: Site Characteristics Current zoning is A-1, both lots would meet the minimum lot size and lot width of the zone district Future Land Use: Urban Residential

PLN03: A-1 Zone District Minimum lot size: 2.5 acres Minimum lot width: 150 feet Maximum lot coverage: The maximum structure coverage on a lot served by a well and individual sewage disposal system in an Agricultural-1 District shall be 6% of lot area.

No resubmittal required

Eva J. Henry DISTRICT 1 Charles "Chaz" Tedesco

BOARD OF COUNTY COMMISSIONERS

Emma Pinter DISTRICT 3 Steve O'Dorisio DISTRICT 4 Lynn Baca DISTRICT 5

Commenting Division: Development Services, Right-of-Way Agent Name of Review: David Dittmer Email: DDittmer@adcogov.org / 720-523-6811

ROW1: Revise title of survey sheets to "EVELYN ACRES SUBDIVSION EXEMPTION - FINAL PLAT"

ROW2: Provide ownership information by recorded documents in DEDICATION AND OWNERSHIP CERTIFICATE and revise "DEDICATION AND LEGAL DESCRIPTION" to read as previous. a) Quitclaim deed dated 12/30/1993 at Book 4229, Page 694 to the Lammers Family Trust

ROW3: Revise layout on Sheet 1 as provided by redline comments for signature blocks

ROW4: Correct the following statement: HAVE LAID OUT, SUBDIVIDED AND PLATTED THE SAME INTO LOTS UNDER THE NAME AND STYLE OF EVELYN ACRES SUBDIVISION EXEMPTION-FINAL PLAT, COUNTY OF ADAMS, STATE OF COLORADO THE UNDERSIGNE DO, BY THIS PLAT, GRANT AND CONVEY TO THE COUNTY OF ADAMS, ALL OF THE FOLLOWING AS SHOWN HEREON:

ROW5: Revise "vicinity map" as provided by comments

ROW6: Place easement statement in dedication as a note instead and correct typo.

ROW7: Add case numbers to upper right-hand corner (PLT2021-00005)

ROW8: Revise sheet count to only 3 sheets

ROW9: Provide on sheet 3 all required information for LOT 2: a) Structures, access, easements

ROW10: All sheets need a NORTH ARROW

ROW11: Revise sheet 2: the legal description as provided on Sheet 1 needs to match that on sheet 2 with calls and distances. Can show the location of LOT 2 as provided, but don't add any dimensions – save this for sheet 3

ROW12: Remove vicinity map from Sheet 2 and Sheet 3

Resubmittal required

Commenting Division: Development Services, Engineering: Name of Review: Greg Labrie, Senior Engineer Email: GLabrie@adcogov.org / 720-523-6824

No Comment

Commenting Division: Environmental Programs Manager Name of Review: Katie Keefe Email. <u>KKeefe@adcogov.org</u> / 720-523-6986

No Comment

Commenting Division: Building Safety Division, Chief Building Official Name of Review: Justin Blair Email. JBlair@adcogov.org / 720-523-6843

No Comment

From:	BFR Plan Reviews
То:	Layla Bajelan
Subject:	RE: Request for Comments- PLT2021-00005; Evelyn Acres Subdivision Exemption
Date:	Tuesday, February 16, 2021 10:36:05 AM
Attachments:	image002.png
	image004.png

Please be cautious: This email was sent from outside Adams County

Hello Layla,

We do not have any comments on this application at this time. Please let us know if there is anything you need from us.

Thank you



Julie Sovizdraniouk Administrative Assistant Brighton Fire Rescue District 500 S. 4th Ave – 3rd Floor Brighton CO 80601 Office: 303.654.8016 www.brightonfire.org

From: Layla Bajelan <LBajelan@adcogov.org>
Sent: Thursday, February 11, 2021 9:49 PM
To: Layla Bajelan <LBajelan@adcogov.org>
Subject: Request for Comments- PLT2021-00005; Evelyn Acres Subdivision Exemption

Request for Comments

Case Name: Case Number: Evelyn Acres Subdivision Exemption PLT2021-00005

February 11, 2021

The Adams County Board of County Commissioners is requesting comments on the following application: **Subdivision Exemption to create two parcels from the existing parcel. Lot one is proposed to be roughly 31 acres and lot two is proposed to be roughly 5 acres.** This request is located at 14831 CHAMBERS RD. The Assessor's Parcel Number is 0156918000010.

Applicant Information: Maiker Housing Partners STEVE KUNSHIER

From:	Loeffler - CDOT, Steven
To:	Layla Bajelan
Cc:	David Dixon - CDOT
Subject:	PLT2021-0005, Evelyn Acres Subdivision Exemption
Date:	Friday, March 5, 2021 6:32:43 AM

Please be cautious: This email was sent from outside Adams County

Layla,

I have reviewed the referral for the proposed subdivision exemption to create two parcels from the existing parcel, with lot one proposed to be roughly 31 acres and lot two proposed to be roughly 5 acres on property located at 14831 Chambers Road and have no objections. This is off the state highway system.

Thank you for the opportunity to review this referral.

Steve Loeffler Permits Unit- Region 1

?

P 303.757.9891 | F 303.757.9053 2829 W. Howard PI. 2nd Floor, Denver, CO 80204 <u>steven.loeffler@state.co.us</u> | <u>www.codot.gov</u> | <u>www.cotrip.org</u>

COMMUNITY DEVELOPMENT DEPARTMENT

To: Layla Bajelan, Long Range Planner II From: Omar Yusuf, City Planner Subject: PLT2021-00005 Date: March 4th, 2021

To the Adams County Board of County Commissioners,

Thank you for allowing Commerce City to comment on the Evelyn Acres Subdivision Exemption for the location at 14831 Chambers Road that may have an impact on our jurisdiction. The city has no comments on the proposed application

If you have any questions, please contact me at oyusuf@c3gov.com or (303) 227-7187





March 4, 2021

Layla Bajelan Adams County Community & Economic Development Department Transmitted via email: LBajelan@adcogov.org

RE: Evelyn Acres Subdivision Exemption Case no. PLT2021-00005 Part of the E ½ of the NE ¼ of Sec. 18, T1S, R66W, 6th P.M. Water Division 1, Water District 2

Dear Lelay Bajelan,

The Applicant is requesting to divide by exemption approximately 36 acres into two lots of approximately 31 acres (Lot 1) and 5 acres (Lot 2). This office previously commented on the Subdivision for Evelyn Acres in a letter dated November 30, 2020.

This referral does not appear to qualify as a "subdivision" as defined in Section 30-28-101(10)(a), C.R.S. Therefore, pursuant to the State Engineer's March 4, 2005 and March 11, 2011 memorandums to county planning directors, this office will only perform a cursory review of the referral information and provide informal comments. The comments do not address the adequacy of the water supply plan for this project or the ability of the water supply plan to satisfy any County regulations or requirements. In addition, the comments provided herein cannot be used to guarantee a viable water supply plan or infrastructure, the issuance of a well permit, or physical availability of water.

The proposed water supply for Lots 1 and 2 is unknown. A review of our records found well permit nos. 26358, 50630 and 46405 located on the proposed Lot 2.

Well permit no. 26358 was issued on February 17, 1966 and decreed in Division Water Court Case no. W-1880 for domestic use. The domestic use of the well is limited to the historic domestic uses in existence before May 8, 1972 that have continued since that time [provided such uses are no greater than those uses allowed for a well permit pursuant to C.R.S. §37-92-602 (1) (which are: fire protection, ordinary household purposes inside not more than three single-family dwellings, the watering of poultry, domestic animals and livestock on a farm or ranch and the irrigation of not more than one acre of home gardens and lawns)]. The well, as permitted, cannot be used for any other uses besides those allowed per permit no. 26358.

Well permit no. 50630 was issued on January 10, 1972 for the late registration of an existing well and decreed in Division Water Court Case no. W-1880 for domestic use. The domestic use of the well is limited to the historic domestic uses in existence before May 8, 1972 that have continued since that time [provided such uses are no greater than those uses allowed for a well permit pursuant to C.R.S. §37-92-602 (1) (which are: fire protection, ordinary household purposes inside not more than three single-family dwellings, the watering of



Evelyn Acres Subdivision Exemption March 4, 2021 Page 2 of 2

poultry, domestic animals and livestock on a farm or ranch and the irrigation of not more than one acre of home gardens and lawns)]. The well, as permitted, cannot be used for any other uses besides those allowed per permit no. 50630.

Well permit no. 46405 was issued on June 8, 1971 and decreed in Division Water Court Case no. W-1880 for domestic use. The domestic use of the well is limited to the historic domestic uses in existence before May 8, 1972 that have continued since that time [provided such uses are no greater than those uses allowed for a well permit pursuant to C.R.S. §37-92-602 (1) (which are: fire protection, ordinary household purposes inside not more than three single-family dwellings, the watering of poultry, domestic animals and livestock on a farm or ranch and the irrigation of not more than one acre of home gardens and lawns)]. The well, as permitted, cannot be used for any other uses besides those allowed per permit no. 46405.

The ability for the lots to obtain well permits, and the allowed uses, will be determined at the time that the well permit applications are submitted to and reviewed by the State Engineers Office. If you, or the applicant, have any questions please contact Ailis Thyne at 303-866-3581 x8216.

Sincerely,

par a liller

Joanna Williams, P.E. Water Resource Engineer

Ec: Well Permit Nos. 26358, 50630 and 46405 File for subdivision no. 27434

From:	Clayton Woodruff
To:	<u>Layla Bajelan</u>
Subject:	RE PLT2021-00005
Date:	Thursday, February 18, 2021 8:17:46 AM

Please be cautious: This email was sent from outside Adams County

Layla,

The RTD has no comment for this project.

Thanks,



C. Scott Woodruff Engineer III Regional Transportation District 1560 Broadway, Suite 700, FAS-73 | Denver, CO 80202

o 303.299.2943 | m 303-720-2025 clayton.woodruff@rtd-denver.com



February 24, 2021

Layla Bajelan Adams County Community and Economic Development 4430 South Adams County Parkway, Suite W2000A Brighton, CO 80601

RE: Evelyn Acres Subdivision Exemption, PLT2021-00005 TCHD Case No. 6767

Dear Ms. Bajelan,

Thank you for the opportunity to review and comment on the Subdivision Exemption to create a 31-acre and a 5-acre lot located at 14831 Chambers Road. Tri-County Health Department (TCHD) staff previously reviewed the application for the major subdivision preliminary plat and responded in a letter dated November 24, 2020. After reviewing the application, TCHD has no comments.

Please feel free to contact me at 720-200-1575 or <u>kboyer@tchd.org</u> if you have any questions about TCHD's comments.

Sincerely,

KBG_

Kathy Boyer, REHS Land Use and Built Environment Specialist III

cc: Sheila Lynch, Monte Deatrich, TCHD



March 1, 2021

Community & Economic Development Department 4430 South Adams County Parkway 1st Floor, Suite W2000 Brighton, CO 80601-8204

Re: PLT2021-00005 - Evelyn Acres Subdivision Exemption

Dear Layla Bajelan:

On behalf of United Power, Inc., thank you for inviting us to review and comment on the Evelyn Acres Subdivision Exemption. After review of the information, United Power has no concerns or objection to the proposed PLT2021-00005; contingent upon United Power's ability to maintain all existing rights, facilities/equipment, and existing easements. This request should not hinder our ability for future expansion, including all present and any future accommodations for electrical distribution.

Please note, the property owner/developer/contractor must submit an application along with CAD data for new electric service via <u>https://www.unitedpower.com/construction</u>. United Power would like to work with these persons early in the construction process on getting an electric design prepared so that we can request any additional easements needed and hopefully have those easements dedicated on the plat rather than obtaining separate document(s). Obtaining easements via a separate document can be time consuming and could cause delays.

<u>As a Reminder</u>: No permanent structures are acceptable within the dry utility easement(s); such as, window wells, wing walls, retaining walls, basement walls, roof overhang, anything affixed to the house like decks, etc. United Power considers any structure that impedes the access, maintenance, and safety of our facilities a permanent structure. No exceptions will be allowed, and any encroachments could result in penalties.

Service will be provided according to the rules, regulations, and policies in effect by United Power at the time service is requested. We look forward to safely and efficiently providing reliable electric power and outstanding service.

Thank you,

Amber Mendoza

Amber Mendoza ROW Agent 720.249.9315 | platreferral@unitedpower.com



Right of Way & Permits 1123 West 3rd Avenue Denver, Colorado 80223 Telephone: **303.571.3306** Facsimile: 303.571.3284 donna.l.george@xcelenergy.com

March 5, 2021

Adams County Community and Economic Development Department 4430 South Adams County Parkway, 3rd Floor, Suite W3000 Brighton, CO 80601

Attn: Layla Bajelan

Re: Evelyn Acres Subdivision Exemption, Case # PLT2021-00005

Public Service Company of Colorado's (PSCo) Right of Way & Permits Referral Desk has reviewed the documentation for **Evelyn Acres Subdivision Exemption** and has **no apparent conflict**.

Please be aware PSCo owns and operates existing natural gas distribution facilities along Chambers Road. As the project progresses, the property owner/developer/ contractor must complete the application process for any new natural gas service, or modification to existing facilities via <u>xcelenergy.com/InstallAndConnect</u>. It is then the responsibility of the developer to contact the Designer assigned to the project for approval of design details.

Additional easements may need to be acquired by separate document for new facilities – be sure to contact the Designer and request that they connect with a Right-of-Way and Permits Agent in this event.

As a safety precaution, PSCo would like to remind the developer to call the Utility Notification Center by dialing 811 for utility locates prior to construction.

Donna George Right of Way and Permits Public Service Company of Colorado dba Xcel Energy Office: 303-571-3306 – Email: donna.l.george@xcelenergy.com

February 18, 2021

Community and Economic Development Department

RE: CASE NAME 'EVELYN ACRES SD EXEMPTION

CASE NUMBER: PLT2021-00005

- 1. What exemption is being considered for this case?
- 2. If I had a vote, it would be to reject the case for the following reasons:
 - a. We are losing a lot of agricultural land to subdivision-type developments, as examples:
 - i. A large parcel on the SE corner of Bromley Lane and Chambers, just opposite this proposed parcel.
 - ii. A large parcel south of 144th Avenue about 1/8 mile east of Chambers.
 - iii. A parcel at NE corner of 144th Avenue and Chambers
- 3. Where are we going to get the water?
- 4. What are we going to do about the large influx of traffic on Bromley Lane, Chambers and 144th?
- 5. What about schools? They are already at capacity.

Please respond to my questions. Thank you!

Sinceret

James L. Palmer Sr, Resident of Indigo Trails 1550 Wildflower Court Brighton, CO 80601 Cell: 303 994-9943

Community & Economic Development Department Development Services Division

www.adcogov.org



4430 South Adams County Parkway 1st Floor, Suite W2000B Brighton, CO 80601-8218 PHONE 720.523.6800 FAX 720.523.6967

Request for Comments

Case Name:Evelyn Acres Subdivision ExemptionCase Number:PLT2021-00005

February 11, 2021

The Adams County Board of County Commissioners is requesting comments on the following application: **Subdivision Exemption to allow for two parcels to be created. Lot one is proposed to be roughly 31 acres and lot two is proposed to be roughly 5 acres.** This request is located at 14831 CHAMBERS RD. The Assessor's Parcel Number is 0156918000010.

Applicant Information: Maiker Housing Partners

Steve Kunshier 3033 W 71ST AVENUE SUITE 1000 WESTMINSTER, CO 80030

Please forward any written comments on this application to the Community and Economic Development Department at 4430 South Adams County Parkway, Suite W2000A Brighton, CO 80601-8216 or call (720) 523-6800 by 03/05/2021 in order that your comments may be taken into consideration in the review of this case. If you would like your comments included verbatim please send your response by way of e-mail to LBajelan@adcogov.org.

Once comments have been received and the staff report written, the staff report and notice of public hearing dates may be forwarded to you upon request. The full text of the proposed request and additional colored maps can be obtained by contacting this office or by accessing the Adams County web site at www.adcogov.org/planning/currentcases.

Thank you for your review of this case.

-fayla Bajelan

Layla Bajelan Long Range Planner II

Eva J. Henry DISTRICT 1 Charles "Chaz" Tedesco

BOARD OF COUNTY COMMISSIONERS

Emma Pinter DISTRICT 3 Steve O'Dorisio

Mary Hodge DISTRICT 5 Community & Economic Development Department Development Services Division

www.adcogov.org



4430 South Adams County Parkway 1st Floor, Suite W2000B Brighton, CO 80601-8218 PHONE 720.523.6800 FAX 720.523.6967

Public Hearing Notification

Case Name: Case Number: Board of County Commissioners Hearing Date: Evelyn Acres Subdivision Exemption PLT2021-00005 05/25/2021 at 9:30 a.m.

April 15, 2021

A public hearing has been set by the Board of County Commissioners to consider the following request: Subdivision Exemption to create two parcels. Lot one is proposed to be roughly 31 acres and lot two is proposed to be roughly 5 acres. The address of the subject request is 14831 Chambers Rd. The Assessor's Parcel Number is 0156918000010.

Applicant Information:

Steve Kunshier Maiker Housing Partners 3033 W. 71st Avenue. Suite 100 Westminster, CO 80030

Owner Information:

Lammers Family Trust, 14831 Chambers Rd. Brighton, Colorado 80601

The Board of County Commissioners meeting is broadcast live on the Adams County YouTube channel and members of the public will be able to submit comments prior to the start of the public hearing that will then be entered into the record. The eComment period opens when the agenda is published and closes at 4:30 p.m. the Monday prior to the noticed meeting. For instructions on how to access the public hearing and submit comments, please visit <u>http://www.adcogov.org/bocc</u> for up to date information.

This will be a public hearing and any interested parties may attend and be heard. The Applicant and Representative's presence at this hearing is requested. The full text of the proposed request and additional colored maps can be obtained by accessing the Adams County Community and Economic Development Department website at www.adcogov.org/planning/currentcases.

Thank you for your review of this case.

fayla Bajelan

Layla Bajelan, Long Range Planner II Case Manager LBajelan@adcogov.org 720.523.6863

BOARD OF COUNTY COMMISSIONERS

Charles "Chaz" Tedesco DISTRICT 2 Emma Pinter

DISTRICT 3

Steve O'Dorisio DISTRICT 4 Lynn Baca DISTRICT 5

PUBLICATION REQUEST

Case Name: Evelyn Acres Subdivision Exemption

Case Number: PLT2021-00005

Board of County Commissioners Hearing Date: 05/25/2021 at 9:30 a.m.

Case Manager: Layla Bajelan, Long-Range Planner II, <u>LBajelan@adcogov.org</u> 720.523.6863 **Request:** Subdivision Exemption to allow for parcels. Lot one is proposed to be roughly 31 acres and lot two is proposed to be roughly 5 acres.

Parcel Number (s): 0156918000010

Address of the Request: 14831 Chambers Rd.

Applicant: Steve Kunshier, Maiker Housing Partners, 3033 W. 71st Avenue. Suite 100 Westminster, CO 80030

Owner: Lammers Family Trust, 14831 Chambers Rd. Brighton, Colorado 80601

Legal Description: The East half of the East half of the Northeast Quarter (E ¹/₂ E ¹/₂ NE ¹/₄) of Section 18, Township 1 South, Range 66 West of the 6th P.M., Except the North 30 feet and the East 30 feet for road purposes, And Except that portion conveyed to the City of Brighton, a home rule municipality of the State of Colorado recorded May 23, 2006 at Reception No. 20060523000527610 and re-recorded June 28, 2006 at Reception No. 20060628000655380, County of Adams, State of Colorado.

Virtual Meeting and Public Comment Information:

These meetings will be held virtually. Please visit <u>http://www.adcogov.org/bocc</u> for up to date information on accessing the public hearings and submitting comment prior to the hearings. The full text of the proposed request and additional colored maps can be obtained by accessing the Adams County Community and Economic Development Department website at <u>www.adcogov.org/planning/currentcases</u>.



Referral Listing Case Number PLT2021-00005 Evelyn Acres Subdivision Exemption

Agency	Contact Information
Adams County Attorney's Office	Christine Fitch 4430 S Adams County Pkwy Brighton CO 80601 720-523-6352 CFitch@adcogov.org
Adams County CEDD Addressing	Mark Alessi PLN 720.523.6837 malessi@adcogov.org
Adams County CEDD Development Services Engineer	Devt. Services Engineering 4430 S. Adams County Pkwy. Brighton CO 80601 720-523-6800
Adams County CEDD Right-of-Way	Mark Alessi 4430 S. Adams County Pkwy. Brighton CO 80601 720-523-6837 malessi@adcogov.org
Adams County Community & Economic Development Department	t Gina Maldonado 4430 S. Adams County Pkwy Brighton CO 80601 720-523-6823 gmaldonado@adcogov.org
Adams County Community Safety & Wellbeing, Neighborhood Services	Gail Moon 4430 S. Adams County Pkwy. Brighton CO 80601 720-523-6856 gmoon@adcogov.org
Adams County Construction Inspection	Gordon .Stevens 4430 S. Adams County Pkwy Brighton CO 80601 720-523-6965 gstevens@adcogov.org
Adams County Development Services - Building	Justin Blair 4430 S Adams County Pkwy Brighton CO 80601 720-523-6825 JBlair@adcogov.org

Agency	Contact Information
Adams County Parks and Open Space Department	Aaron Clark (303) 637-8005 aclark@adcogov.org
Adams County Parks and Open Space Department	Marc Pedrucci 303-637-8014 mpedrucci@adcogov.org
Adams County Sheriff's Office	 303-655-3283 CommunityConnections@adcogov.org
Adams County Sheriff's Office	Rick Reigenborn (303) 654-1850 rreigenborn@adcogov.org
Adams County Treasurer	Lisa Culpepper 4430 S. Adams County Pkwy. Brighton CO 80601 720.523.6166 lculpepper@adcogov.org
Adams East Metropolitan District	160TH AVENUE HOLDINGS LLC 5460 S QUEBEC STREET SUITE 110 GREENWOOD VILLAGE CO 80111
BRIGHTON FIRE DISTRICT	Whitney Even 500 South 4th Avenue 3rd Floor BRIGHTON CO 80601 (303) 659-4101 planreviews@brightonfire.org
BRIGHTON SCHOOL DISTRICT 27J	Kerrie Monti 1850 EGBERT STREET SUITE 140, BOX 6 BRIGHTON CO 80601 303-655-2984 kmonti@sd27j.net
BROMLEY PARK METRO DIST.	 6399 S. FIDDLERS GREEN CIRL GREENWOOD VILLAGE CO 80111-4949 303-779-4525
Century Link, Inc	Brandyn Wiedreich 5325 Zuni St, Rm 728 Denver CO 80221 720-578-3724 720-245-0029
CITY OF BRIGHTON - Planning	Jason Bradford 500 S 4th Ave BRIGHTON CO 80601 303-655-2024 jbradford@brightonco.gov

Agency	Contact Information
CITY OF BRIGHTON - WATER & SANATATION DEPT.	ED BURKE 500 S. 4th Ave, 4th Floor BRIGHTON CO 80601 303-655-2084 eburke@brightonco.gov
COLO DIV OF WATER RESOURCES	Joanna Williams OFFICE OF STATE ENGINEER 1313 SHERMAN ST., ROOM 818 DENVER CO 80203 303-866-3581 joanna.williams@state.co.us
COLORADO DEPT OF TRANSPORTATION	Steve Loeffler 2000 S. Holly St. Region 1 Denver CO 80222 303-757-9891 steven.loeffler@state.co.us
COLORADO DIVISION OF WILDLIFE	Serena Rocksund 6060 BROADWAY DENVER CO 80216 3039471798 serena.rocksund@state.co.us
Colorado Division of Wildlife	Hannah Posey 6060 Broadway St. Denver CO 80216-1000 303-947-1798 hannah.posey@state.co.us
COLORADO GEOLOGICAL SURVEY	Jill Carlson 1500 Illinois Street Golden CO 80401 303-384-2643 303-384-2655 CGS_LUR@mines.edu
Colorado Geological Survey: CGS_LUR@mines.edu	Jill Carlson Mail CHECK to Jill Carlson 303-384-2643 303-384-2655 CGS_LUR@mines.edu
COMCAST	JOE LOWE 8490 N UMATILLA ST FEDERAL HEIGHTS CO 80260 303-603-5039
Commerce City Planning Division	Domenic Martinelli 7887 East 60th Avenue COMMERCE CITY CO 80022 303-289-3693 dmartinelli@c3gov.com
Creekside South Estates Metro District	White Bear Ankele Tanaka Waldron 2154 East Commons Avenue, Suite 2000 Centennial CO 80122 303-858-1800 jtanaka@wbapc.com

Agency	Contact Information
Eagle Shadow Metro District 1/ Spencer Fane	JIM WORTHY 1700 Lincoln Street Suite 2000 Denver CO 80203 303-637-0344
METRO WASTEWATER RECLAMATION	CRAIG SIMMONDS 6450 YORK ST. DENVER CO 80229 303-286-3338 CSIMMONDS@MWRD.DST.CO.US
NS - Code Compliance	Joaquin Flores 720.523.6207 jflores@adcogov.org
PRAIRIE CENTER METRO NO. #1	MCGEADY SISNEROS, P.C. 141 Union Boulevard, Suite 150 Lakewood CO 80228 303.592.4380
REGIONAL TRANSPORTATION DIST.	Engineering RTD 1560 BROADWAY SUITE 700 DENVER CO 80202 303-299-2439 engineering@rtd-denver.com
South Adams County Water & San Dist	Abel Moreno 10200 E 102nd Ave Henderson CO 80022 720-206-0590 amoreno@sacwsd.org
SOUTH ADAMS COUNTY WATER AND SANITATION DISTRICT	NELSON JEFF
	10200 E. 102ND AVENUE HENDERSON CO 80640 720.206.0593 720.530.8396 JNELSON@SACWSD.ORG
TODD CREEK FARMS METRO DIST #2	Zachary White 2154 E. Commons Ave, STE 2000 Centennial CO 80122 303-858-1800 zwhite@wbapc.com
TODD CREEK METRO DISTRICT #2	141 UNION BLVD SUITE 150 LAKEWOOD CO 80228 (303) 592-4380 dmccoy@sdmsi.com
Todd Creek Village Metropolitan District	Don Summers 10450 E. 159th Ct. BRIGHTON CO 80602 303-637-0344 don@toddcreekvillage.org

Agency	Contact Information
Todd Creek Village Metropolitan District	Jimmy Ogé Equinox Land Group 10450 E. 159th Court BRIGHTON CO 80602 (303) 659-8866 jimmy@equinoxland.com
UNION PACIFIC RAILROAD	Anna Dancer 1400 DOUGLAS ST STOP 1690 OMAHA NE 68179 402-544-2255 aldancer@up.com
United Power	 303-659-0551 platreferral@unitedpower.com
United States Postal Service	Jason Eddleman 303-853-6025 Jason.G.Eddleman@usps.gov
United States Postal Service	Arlene Vickrey 303-853-6644 Arlene.A.Vickrey@usps.gov
Xcel Energy	Donna George 1123 W 3rd Ave DENVER CO 80223 303-571-3306 Donna.L.George@xcelenergy.com

BORRASTERO RAUL H AND BORRASTERO NANCY G 1395 CHERRY ST BRIGHTON CO 80601-3612

BOSSO ENTERPRISES LLC 5011 S 239TH ST ELKHORN NE 68022-3030

BRIGHTON MULTIFAMILY DST ATTN PROPERTY TAX DEPT OAK BROOK IL 60522-3666

CALAMIA FAMILY LIVING TRUST THE C/O MICHAEL J AND LOIS E CALAMIA TRUSTEE 992 S 4TH AVE, PMB 505 BRIGHTON CO 80601-6750

CITY OF BRIGHTON 500 S 4TH AVE BRIGHTON CO 80601-3165

DEBORA MAY PALIZZI REVOCABLE TRUST 14840 SABLE BLVD BRIGHTON CO 80601-6776

DEFOE RODNEY 15814 GOOD AVE FORT LUPTON CO 80621-4609

DIAZ MAYRA 1075 MARSHALL ST LAKEWOOD CO 80214-1919

END TIME MESSAGE TABERNACLE C/O EAGLE ACCOUNTING 1602 S PARKER RD STE 207 DENVER CO 80231-2921

FOOS LISA 18000 E 136TH AVE BRIGHTON CO 80603-7015 GAIL M HARTLEY NON-EXEMPT MARITAL TRUST 106 BRAYS ISLAND DR SHELDON SC 29941-3009

GAIL M HARTLEY NON-EXEMPT MARITAL TRUST 50% INT HARTLEY GAIL M 50% INT 106 BRAYS ISLAND DR SHELDON SC 29941-3009

HPA BORROWER 2020-2 ML LLC 120 S RIVERSIDE PLZ STE 2000 CHICAGO IL 60606-6995

INDIGO TRAILS OWNERS ASSOCIATION INC 1401 W 122ND AVE STE 101 DENVER CO 80234-4900

KATAYAMA MASARU PO BOX 1318 BRIGHTON CO 80601

KLAA INVESTMENTS LLC 167 E BRIDGE ST BRIGHTON CO 80601-1612

KNOX BETH A 819 S 13TH AVE BRIGHTON CO 80601-3307

LAMMERS FAMILY TRUST 23602 E MISSISSIPPI CIR AURORA CO 80018-6111

MCGANNON KELLI 685 HAYLOFT WAY BRIGHTON CO 80601

MEGUIRE WILLIAM G 8754 COUNTY ROAD 41 FORT LUPTON CO 80621-9118 MIZUNAGA SUMIKO C/O SHELLY T HORA 11805 WYANDOT CIR DENVER CO 80234-2411

NAZARENUS ERIC D AND NAZARENUS DAWN 7055 W 94TH AVE BROOMFIELD CO 80021-4818

P F #5 LLC 3930 MAX PL BOYNTON BEACH FL 33436-2038

PALIZZI AND SON INC 14820 SABLE BLVD BRIGHTON CO 80601 SERAFINI EGIDIO P AND CLARA L TRUST THE 16227 E 144TH AVE BRIGHTON CO 80601-6856

TOWNSEND KELLY DEAN AND ESCOBEDO KATHERINE PATRICIA 16581 E 121ST CIRCLE BRIGHTON CO 80603

VK & ASSOCIATES LLC 4675 MT CAMERON DR BRIGHTON CO 80601-6531

WILLARD BEVERLY B LIVING TRUST THE C/O KEVIN WILLARD HUDSON CO 80642-9404

PALIZZI DEBORA M 1/2 INT AND BENNETT GLORIA A TRUST FBO PALIZZI DEBORA M 1/2 INT 14840 SABLE BLVD BRIGHTON CO 80601-6776

PHILLIPS GEORGE PO BOX 1112 BRIGHTON CO 80601

QUINLAN DARIN QUINLAN MARINA 3680 SANDOVAL ST BRIGHTON CO 80601-4672

ROWLAND DONNA L AND ROWLAND MARK E 695 BROMLEY LN BRIGHTON CO 80601

RUGH SCOTT C 538 HONEY LYNN LANE GRANTS PASS OR 97527

RYAN FAMILY LLC 1075 W 140TH DR WESTMINSTER CO 80023-9351 WINDMILL RANCH 2016 LP 16 INVERNESS PL E BLDG A100 ENGLEWOOD CO 80112-5614

ALQUIST KEITH E II AND ALQUIST JULIE K OR CURRENT RESIDENT 832 S 12TH AVE BRIGHTON CO 80601-3247

ANDERSON JASON T AND EBERLY CONSTANCE M OR CURRENT RESIDENT 1520 WILDFLOWER COURT BRIGHTON CO 80601

ANDERSON RICHARD A AND DEANN L OR CURRENT RESIDENT 767 S 10TH AVE BRIGHTON CO 80601

ANGLIM CHRISTOPHER BRIAN OR CURRENT RESIDENT 785 S 11TH AVE BRIGHTON CO 80601-3240

ANTHONY JOE B AND ANTHONY ANNETTE J OR CURRENT RESIDENT 784 S 8TH AVE BRIGHTON CO 80601-3229 ARRIAGA GUILLERMO AND JIMENEZ GERARDA OR CURRENT RESIDENT 771 S 11TH AVE BRIGHTON CO 80601-3240

ARRICK RICHARD AND ARRICK DEBRA OR CURRENT RESIDENT 1593 WILDFLOWER PL BRIGHTON CO 80601-6792

BACHICHA SERAFIN M AND BACHICHA SUSAN KATHERINE OR CURRENT RESIDENT 843 S 11TH AVE BRIGHTON CO 80601

BARRON JOSE OR CURRENT RESIDENT 1570 WILDFLOWER CT BRIGHTON CO 80601-6794

BAUMGARTNER ROBERT LEE JR AND BAUMGARTNER LYNETTE F OR CURRENT RESIDENT 845 S 9TH AVE BRIGHTON CO 80601-3234

BEMISS ERIC AND BEMISS KIMBERLY C OR CURRENT RESIDENT 1531 WILDFLOWER CT BRIGHTON CO 80601-6794

BEZDEK MEREDITH J/TANSEY DAVID L AND BEZDEK CLINT M/KEMP CANDEE M OR CURRENT RESIDENT 1212 WILDFLOWER DR BRIGHTON CO 80601-6791

BLACK JOANNE OR CURRENT RESIDENT 802 S 11TH AVE BRIGHTON CO 80601-3243

BOLSON JENNIFER L OR CURRENT RESIDENT 848 S 13TH AVE BRIGHTON CO 80601-3308

BORMANN GREGORY V AND BORMANN NPATRICIA A OR CURRENT RESIDENT 876 S 9TH AVE BRIGHTON CO 80601-3235 BRADLEY CHARLES A OR CURRENT RESIDENT 766 S 9TH AVE BRIGHTON CO 80601-3233

BRYAN JEANETTE A OR CURRENT RESIDENT 820 S 7TH AVE BRIGHTON CO 80601-3218

BRYAN STEPHEN PAUL OR CURRENT RESIDENT 872 S 11TH AVE BRIGHTON CO 80601-3243

BURBANK DAVID REDMAN AND BURBANK MARIA E OR CURRENT RESIDENT 849 POPPY DR BRIGHTON CO 80601-3300

BURNS DENNETTE D AND BURNS SCOTT W OR CURRENT RESIDENT 829 S 11TH AVE BRIGHTON CO 80601-3242

CADE DAVID W AND CADE DAWN M OR CURRENT RESIDENT 817 S 12TH AVE BRIGHTON CO 80601-3246

CAREY NOEL B OR CURRENT RESIDENT 757 S 10TH AVE BRIGHTON CO 80601

CARLSON KEVIN S AND SARAH R OR CURRENT RESIDENT 818 S 12TH AVE BRIGHTON CO 80601-3247

CASE CHRISTOPHER M OR CURRENT RESIDENT 827 S 10TH AVE BRIGHTON CO 80601-3238

CASTILLO SERGIO A OR CURRENT RESIDENT 774 S 8TH AVE BRIGHTON CO 80601-3229 CASTRO HERIBERTA AND CASTRO MARIA SOCORRO OR CURRENT RESIDENT 842 S 6TH AVE BRIGHTON CO 80601-3214

CHAPIN KYLE AND CHAPIN COURTNEY OR CURRENT RESIDENT 1553 WILDFLOWER PL BRIGHTON CO 80601-6792

CHARLESWORTH BONNIE J OR CURRENT RESIDENT 1627 BLUEBELL DRIVE BRIGHTON CO 80601

CHAVEZ TERESA AND CHAVEZ ADAN OR CURRENT RESIDENT 887 S 10TH AVE BRIGHTON CO 80601-3238

CHENNAUX KATHERINE E OR CURRENT RESIDENT 892 S 6TH AVE BRIGHTON CO 80601-3214

CHRISTENSEN MARTIN D AND CHRISTENSEN MELVA A OR CURRENT RESIDENT 821 POPPY DR BRIGHTON CO 80601-3300

CONGER WILLIAM C AND CONGER JANET A OR CURRENT RESIDENT 810 S 7TH AVE BRIGHTON CO 80601-3218

COTTON JEFFREY S AND MAEZ TINA M OR CURRENT RESIDENT 775 S 9TH AVENUE BRIGHTON CO 80601

CUNEY JOHN A AND JEANETTE R OR CURRENT RESIDENT 875 ROSE CT BRIGHTON CO 80601

CUNNINGHAM JOHN AND CUNNINGHAM SHANNON OR CURRENT RESIDENT 846 S 12TH AVE BRIGHTON CO 80601-3247 DAHLSTROM SCOTT AND DAHLSTROM EVA OR CURRENT RESIDENT 1282 WILDFLOWER DR BRIGHTON CO 80601-6791

DANN RUSSELL D AND DANN JOYCE I OR CURRENT RESIDENT 1522 WILDFLOWER PLACE BRIGHTON CO 80601

DAVIS JOANN AND MEIER JACOB OR CURRENT RESIDENT 801 S 11TH AVE BRIGHTON CO 80601-3242

DAVIS KATHLYN E AND STAUTER NICHOLAS GERALD/STAUTER SHANNON CHRI STINA OR CURRENT RESIDENT 896 POPPY DR BRIGHTON CO 80601-3355

DELGADO VICTOR AND DELGADO ELISEO OR CURRENT RESIDENT 864 S 8TH AVE BRIGHTON CO 80601

DELIGHT PATRICIA OR CURRENT RESIDENT 1513 WILDFLOWER PL BRIGHTON CO 80601-6792

DENTON KEVIN AND DENTON LYNELLE OR CURRENT RESIDENT 1130 WILDFLOWER DR BRIGHTON CO 80601-6781

DIAZ MARIO J AND NARVAEZ SHALIMAR J OR CURRENT RESIDENT 775 S 8TH AVE BRIGHTON CO 80601-3228

DOLAN MICHAEL A AND DOLAN KIMBERLY A OR CURRENT RESIDENT 1563 WILDFLOWER PL BRIGHTON CO 80601-6792

DRAKE BRENDA G AND DRAKE RICHARD L OR CURRENT RESIDENT 863 S 7TH AVE BRIGHTON CO 80601-3217 DREILING STEVE AND HERTZING ASHLEY J OR CURRENT RESIDENT 890 S 13TH AVE BRIGHTON CO 80601-3308

DUNHAM KEVIN S AND DUNHAM KRISTINE L OR CURRENT RESIDENT 885 ROSE CT BRIGHTON CO 80601-3600

DURANT ERIN OR CURRENT RESIDENT 803 S 7TH AVE BRIGHTON CO 80601-3217

EGAN WILLIAM RUSSELL AND EGAN MARY JO OR CURRENT RESIDENT 840 S 7TH AVE BRIGHTON CO 80601-3218

EILAND CHARLES G AND EILAND DENISE A OR CURRENT RESIDENT 774 S 12TH AVE BRIGHTON CO 80601-3245

ESCOTO JOSE ALFREDO NIETO AND NIETO HERMELINDA OR CURRENT RESIDENT 765 S 9TH AVE BRIGHTON CO 80601-3232

FAULKENBURG BRANDON OR CURRENT RESIDENT 797 S 11TH AVE BRIGHTON CO 80601-3240

FIGUEROA JESUS OR CURRENT RESIDENT 845 S 12TH AVE BRIGHTON CO 80601-3246

FREY ERIN OR CURRENT RESIDENT 785 S 9TH AVE BRIGHTON CO 80601-3232

FROID LOWELL F OR CURRENT RESIDENT 833 S 7TH AVE BRIGHTON CO 80601 FUENTES IVAN AND LOYA ISABEL OR CURRENT RESIDENT 807 POPPY DR BRIGHTON CO 80601-3300

GALLEGOS JOE L OR CURRENT RESIDENT 835 S 9TH AVE BRIGHTON CO 80601-3234

GARCIA DOROTHY R OR CURRENT RESIDENT 885 S 11TH AVE BRIGHTON CO 80601-3242

GARCIA DOROTHY R AND GARCIA JAMES R OR CURRENT RESIDENT 871 S 11TH AVE BRIGHTON CO 80601-3242

GARCIA FIGUEROA J JESUS OR CURRENT RESIDENT 816 S 11TH AVE BRIGHTON CO 80601-3243

GARCIA TED R AND GARCIA DEBBIE S OR CURRENT RESIDENT 1145 E BROMLEY LN BRIGHTON CO 80601-3253

GASCHLER MARTIN S OR CURRENT RESIDENT 852 S 6TH AVE BRIGHTON CO 80601

GASCHLER MICHAEL G AND GASCHLER DEBRA K OR CURRENT RESIDENT 770 S 7TH AVE BRIGHTON CO 80601-3216

GAYLE JOHN HILL TRUST FBO THE HILL FAMILY TRUST OR CURRENT RESIDENT 857 S 11TH AVE BRIGHTON CO 80601-3242

GERHARDT KATHRYN K OR CURRENT RESIDENT 853 S 7TH AVE BRIGHTON CO 80601-3217 GLENN AARON OR CURRENT RESIDENT 1185 E BROMLEY LN BRIGHTON CO 80601-3253

GODFREY JOHN AND ANN LIVING TRUST OR CURRENT RESIDENT 776 S 9TH AVE BRIGHTON CO 80601-3233

GOMEZ SANTIAGO RODRIGUEZ AND CAMPOS ALEJANDRO RODRIGUEZ OR CURRENT RESIDENT 804 S 8TH AVE BRIGHTON CO 80601-3231

GONZALES GERARD OR CURRENT RESIDENT 833 S 13TH AVE BRIGHTON CO 80601-3307

GONZALES RICHARD E AND GONZALES SANDRA L OR CURRENT RESIDENT 892 POPPY DR BRIGHTON CO 80601-3355

GONZALEZ GINA L OR CURRENT RESIDENT 825 S 8TH AVE BRIGHTON CO 80601-3230

GORDON ROLAND H OR CURRENT RESIDENT 765 S 8TH AVE BRIGHTON CO 80601-3228

GOVIER REBECCA S AND GOVIER PAUL J OR CURRENT RESIDENT 1265 ASTER WAY BRIGHTON CO 80601-6790

GURULE CHRISTOPHER OR CURRENT RESIDENT 787 S 10TH AVE BRIGHTON CO 80601-3236

HAFFNER MARILYN A OR CURRENT RESIDENT 826 S 9TH AVE BRIGHTON CO 80601-3235 HAGEDORN LEE A AND JUDITH M OR CURRENT RESIDENT 791 S 12TH AVE BRIGHTON CO 80601-3244

HANOVER WILLIAM J OR CURRENT RESIDENT 874 S 12TH AVE BRIGHTON CO 80601-3247

HEFLEY KRIS E AND AHLENIUS SHAWNE K OR CURRENT RESIDENT 1562 WILDFLOWER PLACE BRIGHTON CO 80601

HERFEL TYRONE J AND PIEPER DANIELLE L OR CURRENT RESIDENT 1635 BLUEBELL DR BRIGHTON CO 80601-6782

HERNANDEZ-PEREZ ALFONSO OR CURRENT RESIDENT 862 S 6TH AVE BRIGHTON CO 80601-3214

HILL DARWIN RICHARD AND HILL GRETTA L OR CURRENT RESIDENT 860 S 12TH AVE BRIGHTON CO 80601

HILL DAVID ALLEN AND HILL VICTORIA ANNE OR CURRENT RESIDENT 755 S 9TH AVE BRIGHTON CO 80601-3232

HINRICHER RANDY S OR CURRENT RESIDENT 787 S 12TH AVE BRIGHTON CO 80601-3244

HOGUEISSON JOHN C OR CURRENT RESIDENT 1523 WILDFLOWER PLACE BRIGHTON CO 80601

HORTMAN ALEX D AND MORLAND TAMMY J OR CURRENT RESIDENT 836 POPPY DR BRIGHTON CO 80601-3353 HUDZIEC DOUGLAS DONOVAN OR CURRENT RESIDENT 1590 WILDFLOWER CT BRIGHTON CO 80601-6794

HUMPHREYS JEFFREY D AND HUMPHREYS TRACI L OR CURRENT RESIDENT 1533 WILDFLOWER PLACE BRIGHTON CO 80601

IBARRA ROSA AND IBARRA LINO OR CURRENT RESIDENT 798 S 11TH AVE BRIGHTON CO 80601-3241

INGMIRE GARY D AND INGMIRE LAURA L OR CURRENT RESIDENT 863 POPPY DR BRIGHTON CO 80601-3354

JACHETTA JEANNETTE E OR CURRENT RESIDENT 817 S 10TH AVE BRIGHTON CO 80601-3238

JEMELLO JANET AND BROADDUS MARLIN OR CURRENT RESIDENT 882 S 6TH AVE BRIGHTON CO 80601-3214

JOHNS VIRGINIA L OR CURRENT RESIDENT 806 S 13TH AVE BRIGHTON CO 80601-3308

JOHNSON RODNEY AND JOHNSON DEBRA OR CURRENT RESIDENT 893 S 13TH AVE BRIGHTON CO 80601-3307

JONES MICHAEL ERIC OR CURRENT RESIDENT 777 S 10TH AVE BRIGHTON CO 80601-3236

JOYNER LINDSEY NICOLLE AND DURAN DAMON MICHAEL OR CURRENT RESIDENT 816 S 9TH AVE BRIGHTON CO 80601-3235 KAGIYAMA KENSO AND KAGIYAMA PEGGY A OR CURRENT RESIDENT 824 S 8TH AVE BRIGHTON CO 80601-3231

KAMM JODY L OR CURRENT RESIDENT 844 S 8TH AVE BRIGHTON CO 80601-3231

KANON STEPHEN BROCK AND KANON KELLY ROBIN OR CURRENT RESIDENT 865 S 8TH AVE BRIGHTON CO 80601-3230

KASHUNG PHILIP AND KASHUNG SHIMREI OR CURRENT RESIDENT 828 S 10TH AVE BRIGHTON CO 80601

KEITH DENNIS R AND KEITH PAMELA A OR CURRENT RESIDENT 823 S 7TH AVE BRIGHTON CO 80601-3217

KELLEY KATHY JEAN 50% INT AND MOCK CRISTIE KAYE 50% INT OR CURRENT RESIDENT 1591 WILDFLOWER CT BRIGHTON CO 80601-6794

KEMP ABRAM O AND KEMP CANDEE M OR CURRENT RESIDENT 1571 WILDFLOWER COURT BRIGHTON CO 80601

KNOLL TIMOTHY KNOLL TERRI OR CURRENT RESIDENT 830 S 11TH AVE BRIGHTON CO 80601-3243

KRISKA ANDREW S AND KRISKA JEANETTE OR CURRENT RESIDENT 873 S 12TH AVE BRIGHTON CO 80601-3246

KUTCHER SUSAN AND KUTCHER STEVEN OR CURRENT RESIDENT 1551 WILDFLOWER CT BRIGHTON CO 80601-6794 LA POURE ELLEN OR CURRENT RESIDENT 790 S 13TH AVE BRIGHTON CO 80601-3306

LAPP ROBERT AND LAPP CYNTHIA OR CURRENT RESIDENT 1657 BLUEBELL DR BRIGHTON CO 80601-6782

LAWSON SHARYL KAY AND SUTTERLIN PATRICIA L OR CURRENT RESIDENT 858 S 10TH AVE BRIGHTON CO 80601-3239

LEE SCOTT A AND DAVIS DONNA I LEE OR CURRENT RESIDENT 786 S 9TH AVE BRIGHTON CO 80601-3233

LEWIS JOSE THERON OR CURRENT RESIDENT 1542 WILDFLOWER PL BRIGHTON CO 80601-6792

LIVINGSTON STANLEY DALE AND LIVINGSTON PAULA JEAN OR CURRENT RESIDENT 846 S 9TH AVE BRIGHTON CO 80601-3235

LORING LAWRENCE W AND ETTINGER MICHELLE L OR CURRENT RESIDENT 886 S 9TH AVE BRIGHTON CO 80601

LUCERO ANGELA OR CURRENT RESIDENT 875 S 13TH AVE BRIGHTON CO 80601-3307

LUCERO DEAN OR CURRENT RESIDENT 874 S 8TH AVE BRIGHTON CO 80601-3231

MARSELLA GINO AND MARSELLA MICHAELA Y OR CURRENT RESIDENT 1573 WILDFLOWER PL BRIGHTON CO 80601-6792 MARTINEZ ALFONSO A AND MARTINEZ ELIZABETH F OR CURRENT RESIDENT 805 S 13TH AVE BRIGHTON CO 80601-3307

MARTINEZ BENJAMIN AND BALBINA OR CURRENT RESIDENT 772 S 11TH AVE BRIGHTON CO 80601-3241

MARTINEZ NATHAN G AND MARTINEZ TERRI MARIE OR CURRENT RESIDENT 867 S 10TH AVE BRIGHTON CO 80601-3238

MATSUNO JOHNNA OR CURRENT RESIDENT 795 E BROMLEY LN BRIGHTON CO 80601-3251

MC QUEEN ANGELA N AND MC QUEEN EUGENE J OR CURRENT RESIDENT 808 S 10TH AVENUE BRIGHTON CO 80602

MCCLEISH DAVID L AND MCCLEISH LADONNA M OR CURRENT RESIDENT 1675 BLUEBELL DR BRIGHTON CO 80601-6782

MCLEAN GAVIN M OR CURRENT RESIDENT 1245 E BROMLEY LN BRIGHTON CO 80601-3304

MEYER DORA M OR CURRENT RESIDENT 887 S 12TH AVE BRIGHTON CO 80601-3246

MEYER JOSHUAH AND MEYER BOBBIE OR CURRENT RESIDENT 800 S 7TH AVE BRIGHTON CO 80601-3218

MICHEL ROBERT D AND MICHEL JODI L OR CURRENT RESIDENT 792 S 12TH AVE BRIGHTON CO 80601-3245 MICHEL TERENCE E AND MICHEL RHONDA L OR CURRENT RESIDENT 848 S 10TH AVE BRIGHTON CO 80601

MILLSAPPS KRISTIE A OR CURRENT RESIDENT 855 S 9TH AVE BRIGHTON CO 80601

MINNICK MICHAEL LV AND MINNICK SHAUNA R OR CURRENT RESIDENT 888 S 12TH AVE BRIGHTON CO 80601-3247

MORALES ERNEST R AND MORALES DELPHIE M OR CURRENT RESIDENT 889 S 13TH AVE BRIGHTON CO 80601-3307

MORRIS PATTY ANN DURAN AND BOLES REBECCA ANTOINETTE OR CURRENT RESIDENT 855 S 8TH AVE BRIGHTON CO 80601-3230

MURRAY STEWART G LIVING TRUST 1/2 MURRAY JOSEPHINE A LIVING TRUST 1/2 OR CURRENT RESIDENT 891 POPPY DR BRIGHTON CO 80601-3354

MYRICK LEROY OR CURRENT RESIDENT 803 E BROMLEY LN BRIGHTON CO 80601-3252

NAP JOHN M AND KNOETTGEN NAP ERIN L OR CURRENT RESIDENT 1510 WILDFLOWER CT BRIGHTON CO 80601-6794

NAVARRO PHILLIP RAYMOND JR AND NAVARRO DELORES M OR CURRENT RESIDENT 756 S 9TH AVE BRIGHTON CO 80601-3233

NEWBERG MATTHEW OR CURRENT RESIDENT 818 S 10TH AVE BRIGHTON CO 80601-3239 NEWSOM BUDDY W AND NEWSOM CAROL A OR CURRENT RESIDENT 876 S 13TH AVE BRIGHTON CO 80601

O CONNELL JOSEPH J AND O CONNELL JUANITA L OR CURRENT RESIDENT 1530 WILDFLOWER COURT BRIGHTON CO 80602

OLSON JAMES J OR CURRENT RESIDENT 768 S 10TH AVE BRIGHTON CO 80601-3237

OREM BRYAN K AND OREM LOUELLEN OR CURRENT RESIDENT 1215 ASTER WAY BRIGHTON CO 80601-6790

ORTEGA JERRY R AND ORTEGA ISABELL OR CURRENT RESIDENT 789 S 13TH AVE BRIGHTON CO 80601-3305

PADILLA VICTORIANO L AND PADILLA IRENE V OR CURRENT RESIDENT 820 S 13TH AVE BRIGHTON CO 80601-3308

PALMER JAMES L AND NANCY C FAMILY TRUST DTD 03/15/2006 OR CURRENT RESIDENT 1550 WILDFLOWER COURT BRIGHTON CO 80601

PARRISH ROBERT C LIVING TRUST OR CURRENT RESIDENT 819 S 13TH AVE BRIGHTON CO 80601-3307

PAWLOWSKI JANICE E OR CURRENT RESIDENT 850 S 7TH AVE BRIGHTON CO 80601-3218

PENSON CRAIG L AND PENSON THERESA M OR CURRENT RESIDENT 1262 WILDFLOWER DR BRIGHTON CO 80601-6791 PERDOME ANDRE OR CURRENT RESIDENT 1232 WILDFLOWER DR BRIGHTON CO 80601-6791

PEREZ NICHOLE OR CURRENT RESIDENT 885 S 9TH AVE BRIGHTON CO 80601-3234

POLLARD DANIEL K AND POLLARD DIANA R OR CURRENT RESIDENT 805 S 8TH AVE BRIGHTON CO 80601-3230

PROCTOR JANELL E OR CURRENT RESIDENT 1160 WILDFLOWER DRIVE BRIGHTON CO 80601

RAEL CLEMENT A AND RAEL ELEANOR A OR CURRENT RESIDENT 788 S 12TH AVE BRIGHTON CO 80601-3245

REYNOLDS RHEA DARLENE OR CURRENT RESIDENT 843 S 7TH AVE BRIGHTON CO 80601-3217

REYNOLDS TRISTAN MICHAEL AND REYNOLDS KAYLA MARIE OR CURRENT RESIDENT 786 S 11TH AVE BRIGHTON CO 80601-3241

ROBERTSON PEGGY A OR CURRENT RESIDENT 886 S 11TH AVE BRIGHTON CO 80601-3243

RODRIGUEZ MARCOS ARCARDIO OR CURRENT RESIDENT 888 S 10TH AVENUE BRIGHTON CO 80601

RODRIGUEZ RIOS FRANCISCO AND LEWELLEN MARITZA OR CURRENT RESIDENT 1512 WILDFLOWER PL BRIGHTON CO 80601-6792 ROSALES DONNA RAE OR CURRENT RESIDENT 775 S 13TH AVE BRIGHTON CO 80601-3305

ROSENBACH DAWN OR CURRENT RESIDENT 711 E BROMLEY LN BRIGHTON CO 80601-3251

SACK ROBERT L AND SACK LINDA S OR CURRENT RESIDENT 804 S 12TH AVE BRIGHTON CO 80601-3247

SAIZ MOISES JOSEPH AKA SAIZ MOISES J OR CURRENT RESIDENT 865 S 9TH AVENUE BRIGHTON CO 80601

SCANCARELLO ADAM OR CURRENT RESIDENT 834 S 8TH AVE BRIGHTON CO 80601-3231

SCHMITT PAULA J OR CURRENT RESIDENT 857 S 10TH AVE BRIGHTON CO 80601-3238

SHARP JOSHUA A AND HATFIELD KAYLA D OR CURRENT RESIDENT 888 POPPY DR BRIGHTON CO 80601-3355

SHAW FREDERICK H AND SHAW JOANNE OR CURRENT RESIDENT 1363 CHERRY ST BRIGHTON CO 80601-3612

SHEDD JAMES A AND SHEDD CATHERINE M OR CURRENT RESIDENT 815 S 9TH AVE BRIGHTON CO 80601-3234

SIMS JASON AND CHMELKA JENA L OR CURRENT RESIDENT 764 S 8TH AVE BRIGHTON CO 80601-3229 SMITH JAMES R AND SMITH LINDA L OR CURRENT RESIDENT 854 S 8TH AVE BRIGHTON CO 80601-3231

SORIANO ROVIN M OR CURRENT RESIDENT 856 S 9TH AVE BRIGHTON CO 80601-3235

STADLER LEO AND STADLER MARY J OR CURRENT RESIDENT 813 S 7TH AVE BRIGHTON CO 80601-3217

STAUTER NICHOLAS AND STAUTER SHANNON OR CURRENT RESIDENT 893 ROSE CT BRIGHTON CO 80601

STRONG CAROL AND STRONG RICHARD OR CURRENT RESIDENT 806 S 9TH AVE BRIGHTON CO 80601-3235

SULLIVAN BRYAN AND SULLIVAN AMANDA OR CURRENT RESIDENT 785 S 8TH AVE BRIGHTON CO 80601-3228

SUNIGA STEVEN A OR CURRENT RESIDENT 860 S 7TH AVE BRIGHTON CO 80601-3218

TENORIO FRED A AND TENORIO NAOMI K OR CURRENT RESIDENT 862 S 13TH AVE BRIGHTON CO 80601-3308

TENORIO ROBERT E AND TENORIO PRISCILLA L OR CURRENT RESIDENT 815 S 8TH AVE BRIGHTON CO 80601-3230

THOUTT GEORGE AND THOUTT MARLA B OR CURRENT RESIDENT 877 S 10TH AVE BRIGHTON CO 80601-3238 TIDQUIST ROBERT A AND TIDQUIST SYLVIA L OR CURRENT RESIDENT 861 S 13TH AVE BRIGHTON CO 80601-3307

TORRES JUAN LUIS OR CURRENT RESIDENT 830 S 7TH AVE BRIGHTON CO 80601-3218

TORRES PETER AND BONSALL FAITH OR CURRENT RESIDENT 1191 WILDFLOWER DRIVE BRIGHTON CO 80601

TOTTEN KATIE M OR CURRENT RESIDENT 803 S 12TH AVE BRIGHTON CO 80601-3246

TRAVIS JONATHAN AND BECK NATALIE OR CURRENT RESIDENT 868 S 10TH AVE BRIGHTON CO 80601-3239

TRAXLER ALAN D OR CURRENT RESIDENT 758 S 10TH AVE BRIGHTON CO 80601

TRINIDAD FAMILY TRUST OR CURRENT RESIDENT 838 S 10TH AVE BRIGHTON CO 80601-3239

TROUTMAN DEAN OR CURRENT RESIDENT 778 S 10TH AVE BRIGHTON CO 80601-3237

TRUJILLO DIANE M OR CURRENT RESIDENT 835 POPPY DRIVE BRIGHTON CO 80601

TRUJILLO ROBERT/DEBRA LYNN AKA DEBRA L OR CURRENT RESIDENT 837 S 10TH AVE BRIGHTON CO 80601-3238 ULLOA WANDA J OR CURRENT RESIDENT 836 S 9TH AVE BRIGHTON CO 80601

VALDEZ KAREM AND VALDEZ AMPARO AND VALDEZ JORGE L OR CURRENT RESIDENT 878 S 10TH AVE BRIGHTON CO 80601-3239

VALDEZ NATHANIEL J AND MARTINEZ BRITTANY M OR CURRENT RESIDENT 847 S 13TH AVE BRIGHTON CO 80601-3307

VAZQUEZ JAIME A AND VASQUEZ REMIGIO OR CURRENT RESIDENT 858 S 11TH AVE BRIGHTON CO 80601-3243

WAGNER BERNARD TRUST 1/2 INT AND MAYHEW PHYLLIS K TRUST 1/2 INT OR CURRENT RESIDENT 14801 E 144TH AVE BRIGHTON CO 80601-6748

WAHL KENNETH P AND WAHL LIANE K OR CURRENT RESIDENT 1572 WILDFLOWER PLACE BRIGHTON CO 80601

WEATHERHOLT CAROL J AND CARBAJA MELINDA ROSE OR CURRENT RESIDENT 866 S 9TH AVE BRIGHTON CO 80601-3235

WEIMAN RACHEL LOUISE AND GALLACHER CASEY VINCENT OR CURRENT RESIDENT 807 S 10TH AVE BRIGHTON CO 80601-3238

ZAMORA FELIX M AND JANICE R OR CURRENT RESIDENT 794 S 13TH AVE BRIGHTON CO 80601-3306

ZAPIEN JESUS AND GUILLERMINA OR CURRENT RESIDENT 875 S 9TH AVE BRIGHTON CO 80601-3234 CURRENT RESIDENT 872 S 6TH AVE BRIGHTON CO 80601-3214

CURRENT RESIDENT 780 S 7TH AVE BRIGHTON CO 80601-3216

CURRENT RESIDENT 835 S 8TH AVE BRIGHTON CO 80601-3230

CURRENT RESIDENT 845 S 8TH AVE BRIGHTON CO 80601-3230

CURRENT RESIDENT 814 S 8TH AVE BRIGHTON CO 80601-3231

CURRENT RESIDENT 805 S 9TH AVE BRIGHTON CO 80601-3234

CURRENT RESIDENT 825 S 9TH AVE BRIGHTON CO 80601-3234

CURRENT RESIDENT 788 S 10TH AVE BRIGHTON CO 80601-3237

CURRENT RESIDENT 847 S 10TH AVE BRIGHTON CO 80601-3238

CURRENT RESIDENT 815 S 11TH AVE BRIGHTON CO 80601-3242 CURRENT RESIDENT 897 S 11TH AVE BRIGHTON CO 80601-3242

CURRENT RESIDENT 844 S 11TH AVE BRIGHTON CO 80601-3243

CURRENT RESIDENT 773 S 12TH AVE BRIGHTON CO 80601-3244

CURRENT RESIDENT 831 S 12TH AVE BRIGHTON CO 80601-3246

CURRENT RESIDENT 859 S 12TH AVE BRIGHTON CO 80601-3246

CURRENT RESIDENT 695 E BROMLEY LN BRIGHTON CO 80601-3250

CURRENT RESIDENT 1083 S 8TH AVE APT B101 BRIGHTON CO 80601-3265

CURRENT RESIDENT 1083 S 8TH AVE APT B102 BRIGHTON CO 80601-3265

CURRENT RESIDENT 1083 S 8TH AVE APT B103 BRIGHTON CO 80601-3265

CURRENT RESIDENT 1083 S 8TH AVE APT B104 BRIGHTON CO 80601-3265 CURRENT RESIDENT 1083 S 8TH AVE APT B105 BRIGHTON CO 80601-3265

CURRENT RESIDENT 1083 S 8TH AVE APT B106 BRIGHTON CO 80601-3265

CURRENT RESIDENT 1083 S 8TH AVE APT B107 BRIGHTON CO 80601-3265

CURRENT RESIDENT 1083 S 8TH AVE APT B201 BRIGHTON CO 80601-3266

CURRENT RESIDENT 1083 S 8TH AVE APT B202 BRIGHTON CO 80601-3266

CURRENT RESIDENT 1083 S 8TH AVE APT B203 BRIGHTON CO 80601-3266

CURRENT RESIDENT 1083 S 8TH AVE APT B204 BRIGHTON CO 80601-3266

CURRENT RESIDENT 1083 S 8TH AVE APT B205 BRIGHTON CO 80601-3266

CURRENT RESIDENT 1083 S 8TH AVE APT B206 BRIGHTON CO 80601-3266

CURRENT RESIDENT 1083 S 8TH AVE APT B207 BRIGHTON CO 80601-3266 CURRENT RESIDENT 1083 S 8TH AVE APT B208 BRIGHTON CO 80601-3266

CURRENT RESIDENT 1083 S 8TH AVE APT B209 BRIGHTON CO 80601-3266

CURRENT RESIDENT 1083 S 8TH AVE APT B210 BRIGHTON CO 80601-3266

CURRENT RESIDENT 1083 S 8TH AVE APT B301 BRIGHTON CO 80601-3273

CURRENT RESIDENT 1083 S 8TH AVE APT B302 BRIGHTON CO 80601-3273

CURRENT RESIDENT 1083 S 8TH AVE APT B303 BRIGHTON CO 80601-3273

CURRENT RESIDENT 1083 S 8TH AVE APT B304 BRIGHTON CO 80601-3273

CURRENT RESIDENT 1083 S 8TH AVE APT B305 BRIGHTON CO 80601-3273

CURRENT RESIDENT 1083 S 8TH AVE APT B306 BRIGHTON CO 80601-3273

CURRENT RESIDENT 1083 S 8TH AVE APT B307 BRIGHTON CO 80601-3273 CURRENT RESIDENT 1083 S 8TH AVE APT B308 BRIGHTON CO 80601-3273

CURRENT RESIDENT 1083 S 8TH AVE APT B309 BRIGHTON CO 80601-3273

CURRENT RESIDENT 1083 S 8TH AVE APT B310 BRIGHTON CO 80601-3273

CURRENT RESIDENT 1083 S 8TH AVE APT C101 BRIGHTON CO 80601-3274

CURRENT RESIDENT 1083 S 8TH AVE APT C102 BRIGHTON CO 80601-3274

CURRENT RESIDENT 1083 S 8TH AVE APT C103 BRIGHTON CO 80601-3274

CURRENT RESIDENT 1083 S 8TH AVE APT C104 BRIGHTON CO 80601-3274

CURRENT RESIDENT 1083 S 8TH AVE APT C105 BRIGHTON CO 80601-3274

CURRENT RESIDENT 1083 S 8TH AVE APT B108 BRIGHTON CO 80601-3275

CURRENT RESIDENT 1083 S 8TH AVE APT B109 BRIGHTON CO 80601-3275 CURRENT RESIDENT 1083 S 8TH AVE APT B110 BRIGHTON CO 80601-3275

CURRENT RESIDENT 1083 S 8TH AVE APT C201 BRIGHTON CO 80601-3276

CURRENT RESIDENT 1083 S 8TH AVE APT C202 BRIGHTON CO 80601-3276

CURRENT RESIDENT 1083 S 8TH AVE APT C203 BRIGHTON CO 80601-3276

CURRENT RESIDENT 1083 S 8TH AVE APT C204 BRIGHTON CO 80601-3276

CURRENT RESIDENT 1083 S 8TH AVE APT C205 BRIGHTON CO 80601-3276

CURRENT RESIDENT 1083 S 8TH AVE APT C206 BRIGHTON CO 80601-3276

CURRENT RESIDENT 1083 S 8TH AVE APT C207 BRIGHTON CO 80601-3276

CURRENT RESIDENT 1083 S 8TH AVE APT C208 BRIGHTON CO 80601-3276

CURRENT RESIDENT 1083 S 8TH AVE APT C209 BRIGHTON CO 80601-3276 CURRENT RESIDENT 1083 S 8TH AVE APT C210 BRIGHTON CO 80601-3277

CURRENT RESIDENT 1083 S 8TH AVE APT C301 BRIGHTON CO 80601-3278

CURRENT RESIDENT 1083 S 8TH AVE APT C302 BRIGHTON CO 80601-3278

CURRENT RESIDENT 1083 S 8TH AVE APT C303 BRIGHTON CO 80601-3278

CURRENT RESIDENT 1083 S 8TH AVE APT C304 BRIGHTON CO 80601-3278

CURRENT RESIDENT 1083 S 8TH AVE APT C305 BRIGHTON CO 80601-3278

CURRENT RESIDENT 1083 S 8TH AVE APT C306 BRIGHTON CO 80601-3278

CURRENT RESIDENT 1083 S 8TH AVE APT C307 BRIGHTON CO 80601-3278

CURRENT RESIDENT 1083 S 8TH AVE APT C308 BRIGHTON CO 80601-3278

CURRENT RESIDENT 1083 S 8TH AVE APT C309 BRIGHTON CO 80601-3278 CURRENT RESIDENT 1083 S 8TH AVE APT C310 BRIGHTON CO 80601-3279

CURRENT RESIDENT 1083 S 8TH AVE APT C106 BRIGHTON CO 80601-3280

CURRENT RESIDENT 1083 S 8TH AVE APT C107 BRIGHTON CO 80601-3280

CURRENT RESIDENT 1083 S 8TH AVE APT C108 BRIGHTON CO 80601-3280

CURRENT RESIDENT 1083 S 8TH AVE APT C109 BRIGHTON CO 80601-3280

CURRENT RESIDENT 1083 S 8TH AVE APT C110 BRIGHTON CO 80601-3280

CURRENT RESIDENT 1083 S 8TH AVE APT B211 BRIGHTON CO 80601-3282

CURRENT RESIDENT 1083 S 8TH AVE APT B212 BRIGHTON CO 80601-3282

CURRENT RESIDENT 1083 S 8TH AVE APT B311 BRIGHTON CO 80601-3283

CURRENT RESIDENT 1083 S 8TH AVE APT B312 BRIGHTON CO 80601-3283 CURRENT RESIDENT 1083 S 8TH AVE APT C211 BRIGHTON CO 80601-3284

CURRENT RESIDENT 1083 S 8TH AVE APT C212 BRIGHTON CO 80601-3284

CURRENT RESIDENT 1083 S 8TH AVE APT C311 BRIGHTON CO 80601-3285

CURRENT RESIDENT 1083 S 8TH AVE APT C312 BRIGHTON CO 80601-3285

CURRENT RESIDENT 1083 S 8TH AVE APT C111 BRIGHTON CO 80601-3287

CURRENT RESIDENT 1083 S 8TH AVE APT C112 BRIGHTON CO 80601-3287

CURRENT RESIDENT 1083 S 8TH AVE APT A101 BRIGHTON CO 80601-3289

CURRENT RESIDENT 1083 S 8TH AVE APT A102 BRIGHTON CO 80601-3289

CURRENT RESIDENT 1083 S 8TH AVE APT A103 BRIGHTON CO 80601-3289

CURRENT RESIDENT 1083 S 8TH AVE APT A104 BRIGHTON CO 80601-3289 CURRENT RESIDENT 1083 S 8TH AVE APT A105 BRIGHTON CO 80601-3289

CURRENT RESIDENT 1083 S 8TH AVE APT A106 BRIGHTON CO 80601-3289

CURRENT RESIDENT 1083 S 8TH AVE APT A107 BRIGHTON CO 80601-3289

CURRENT RESIDENT 1083 S 8TH AVE APT A108 BRIGHTON CO 80601-3289

CURRENT RESIDENT 1083 S 8TH AVE APT A201 BRIGHTON CO 80601-3290

CURRENT RESIDENT 1083 S 8TH AVE APT A202 BRIGHTON CO 80601-3290

CURRENT RESIDENT 1083 S 8TH AVE APT A203 BRIGHTON CO 80601-3290

CURRENT RESIDENT 1083 S 8TH AVE APT A204 BRIGHTON CO 80601-3290

CURRENT RESIDENT 1083 S 8TH AVE APT A205 BRIGHTON CO 80601-3290

CURRENT RESIDENT 1083 S 8TH AVE APT A206 BRIGHTON CO 80601-3290 CURRENT RESIDENT 1083 S 8TH AVE APT A207 BRIGHTON CO 80601-3290

CURRENT RESIDENT 1083 S 8TH AVE APT A208 BRIGHTON CO 80601-3290

CURRENT RESIDENT 1083 S 8TH AVE APT A301 BRIGHTON CO 80601-3291

CURRENT RESIDENT 1083 S 8TH AVE APT A302 BRIGHTON CO 80601-3291

CURRENT RESIDENT 1083 S 8TH AVE APT A303 BRIGHTON CO 80601-3291

CURRENT RESIDENT 1083 S 8TH AVE APT A304 BRIGHTON CO 80601-3291

CURRENT RESIDENT 1083 S 8TH AVE APT A305 BRIGHTON CO 80601-3291

CURRENT RESIDENT 1083 S 8TH AVE APT A306 BRIGHTON CO 80601-3291

CURRENT RESIDENT 1083 S 8TH AVE APT A307 BRIGHTON CO 80601-3291

CURRENT RESIDENT 1083 S 8TH AVE APT A308 BRIGHTON CO 80601-3291 CURRENT RESIDENT 1083 S 8TH AVE APT B111 BRIGHTON CO 80601-3292

CURRENT RESIDENT 1083 S 8TH AVE APT B112 BRIGHTON CO 80601-3292

CURRENT RESIDENT 793 S 13TH AVE BRIGHTON CO 80601-3305

CURRENT RESIDENT 834 S 13TH AVE BRIGHTON CO 80601-3308

CURRENT RESIDENT 894 S 13TH AVE BRIGHTON CO 80601-3308

CURRENT RESIDENT 877 POPPY DR BRIGHTON CO 80601-3354

CURRENT RESIDENT 895 POPPY DR BRIGHTON CO 80601-3354

CURRENT RESIDENT 1287 S 8TH AVE UNIT 101 BRIGHTON CO 80601-3546

CURRENT RESIDENT 1287 S 8TH AVE UNIT 102 BRIGHTON CO 80601-3546

CURRENT RESIDENT 1287 S 8TH AVE UNIT 103 BRIGHTON CO 80601-3546 CURRENT RESIDENT 1287 S 8TH AVE UNIT 104 BRIGHTON CO 80601-3546

CURRENT RESIDENT 1287 S 8TH AVE UNIT 105 BRIGHTON CO 80601-3546

CURRENT RESIDENT 1287 S 8TH AVE UNIT 106 BRIGHTON CO 80601-3546

CURRENT RESIDENT 1287 S 8TH AVE UNIT 107 BRIGHTON CO 80601-3546

CURRENT RESIDENT 1287 S 8TH AVE UNIT 108 BRIGHTON CO 80601-3546

CURRENT RESIDENT 1287 S 8TH AVE UNIT 201 BRIGHTON CO 80601-3552

CURRENT RESIDENT 1287 S 8TH AVE UNIT 202 BRIGHTON CO 80601-3552

CURRENT RESIDENT 1287 S 8TH AVE UNIT 203 BRIGHTON CO 80601-3552

CURRENT RESIDENT 1287 S 8TH AVE UNIT 204 BRIGHTON CO 80601-3552

CURRENT RESIDENT 1287 S 8TH AVE UNIT 205 BRIGHTON CO 80601-3552 CURRENT RESIDENT 1287 S 8TH AVE UNIT 206 BRIGHTON CO 80601-3552

CURRENT RESIDENT 1287 S 8TH AVE UNIT 207 BRIGHTON CO 80601-3552

CURRENT RESIDENT 1287 S 8TH AVE UNIT 208 BRIGHTON CO 80601-3552

CURRENT RESIDENT 1287 S 8TH AVE UNIT 301 BRIGHTON CO 80601-3553

CURRENT RESIDENT 1287 S 8TH AVE UNIT 304 BRIGHTON CO 80601-3553

CURRENT RESIDENT 1287 S 8TH AVE UNIT 305 BRIGHTON CO 80601-3553

CURRENT RESIDENT 1287 S 8TH AVE UNIT 308 BRIGHTON CO 80601-3553

CURRENT RESIDENT 1287 S 8TH AVE UNIT 109 BRIGHTON CO 80601-3554

CURRENT RESIDENT 1287 S 8TH AVE UNIT 110 BRIGHTON CO 80601-3554

CURRENT RESIDENT 1287 S 8TH AVE UNIT 111 BRIGHTON CO 80601-3554 CURRENT RESIDENT 1287 S 8TH AVE UNIT 112 BRIGHTON CO 80601-3554

CURRENT RESIDENT 1287 S 8TH AVE UNIT 113 BRIGHTON CO 80601-3554

CURRENT RESIDENT 1287 S 8TH AVE UNIT 114 BRIGHTON CO 80601-3554

CURRENT RESIDENT 1287 S 8TH AVE UNIT 115 BRIGHTON CO 80601-3554

CURRENT RESIDENT 1287 S 8TH AVE UNIT 116 BRIGHTON CO 80601-3554

CURRENT RESIDENT 1287 S 8TH AVE UNIT 209 BRIGHTON CO 80601-3555

CURRENT RESIDENT 1287 S 8TH AVE UNIT 210 BRIGHTON CO 80601-3555

CURRENT RESIDENT 1287 S 8TH AVE UNIT 211 BRIGHTON CO 80601-3555

CURRENT RESIDENT 1287 S 8TH AVE UNIT 212 BRIGHTON CO 80601-3555

CURRENT RESIDENT 1287 S 8TH AVE UNIT 213 BRIGHTON CO 80601-3555 CURRENT RESIDENT 1287 S 8TH AVE UNIT 214 BRIGHTON CO 80601-3555

CURRENT RESIDENT 1287 S 8TH AVE UNIT 215 BRIGHTON CO 80601-3555

CURRENT RESIDENT 1287 S 8TH AVE UNIT 216 BRIGHTON CO 80601-3555

CURRENT RESIDENT 1287 S 8TH AVE UNIT 309 BRIGHTON CO 80601-3556

CURRENT RESIDENT 1287 S 8TH AVE UNIT 310 BRIGHTON CO 80601-3556

CURRENT RESIDENT 1287 S 8TH AVE UNIT 311 BRIGHTON CO 80601-3556

CURRENT RESIDENT 1287 S 8TH AVE UNIT 312 BRIGHTON CO 80601-3556

CURRENT RESIDENT 1287 S 8TH AVE UNIT 313 BRIGHTON CO 80601-3556

CURRENT RESIDENT 1287 S 8TH AVE UNIT 314 BRIGHTON CO 80601-3556

CURRENT RESIDENT 1287 S 8TH AVE UNIT 315 BRIGHTON CO 80601-3556 CURRENT RESIDENT 1287 S 8TH AVE UNIT 316 BRIGHTON CO 80601-3556

CURRENT RESIDENT 1287 S 8TH AVE UNIT 117 BRIGHTON CO 80601-3557

CURRENT RESIDENT 1287 S 8TH AVE UNIT 118 BRIGHTON CO 80601-3557

CURRENT RESIDENT 1287 S 8TH AVE UNIT 119 BRIGHTON CO 80601-3557

CURRENT RESIDENT 1287 S 8TH AVE UNIT 120 BRIGHTON CO 80601-3557

CURRENT RESIDENT 1287 S 8TH AVE UNIT 121 BRIGHTON CO 80601-3557

CURRENT RESIDENT 1287 S 8TH AVE UNIT 122 BRIGHTON CO 80601-3557

CURRENT RESIDENT 1287 S 8TH AVE UNIT 123 BRIGHTON CO 80601-3557

CURRENT RESIDENT 1287 S 8TH AVE UNIT 124 BRIGHTON CO 80601-3557

CURRENT RESIDENT 1287 S 8TH AVE UNIT 217 BRIGHTON CO 80601-3558 CURRENT RESIDENT 1287 S 8TH AVE UNIT 218 BRIGHTON CO 80601-3558

CURRENT RESIDENT 1287 S 8TH AVE UNIT 219 BRIGHTON CO 80601-3558

CURRENT RESIDENT 1287 S 8TH AVE UNIT 220 BRIGHTON CO 80601-3558

CURRENT RESIDENT 1287 S 8TH AVE UNIT 221 BRIGHTON CO 80601-3558

CURRENT RESIDENT 1287 S 8TH AVE UNIT 222 BRIGHTON CO 80601-3558

CURRENT RESIDENT 1287 S 8TH AVE UNIT 223 BRIGHTON CO 80601-3558

CURRENT RESIDENT 1287 S 8TH AVE UNIT 224 BRIGHTON CO 80601-3558

CURRENT RESIDENT 1287 S 8TH AVE UNIT 319 BRIGHTON CO 80601-3559

CURRENT RESIDENT 1287 S 8TH AVE UNIT 320 BRIGHTON CO 80601-3559

CURRENT RESIDENT 1287 S 8TH AVE UNIT 321 BRIGHTON CO 80601-3559 CURRENT RESIDENT 1287 S 8TH AVE UNIT 322 BRIGHTON CO 80601-3559

CURRENT RESIDENT 1287 S 8TH AVE UNIT 323 BRIGHTON CO 80601-3559

CURRENT RESIDENT 1287 S 8TH AVE UNIT 324 BRIGHTON CO 80601-3560

CURRENT RESIDENT 1287 S 8TH AVE UNIT 125 BRIGHTON CO 80601-3561

CURRENT RESIDENT 1287 S 8TH AVE UNIT 126 BRIGHTON CO 80601-3561

CURRENT RESIDENT 1287 S 8TH AVE UNIT 127 BRIGHTON CO 80601-3561

CURRENT RESIDENT 1287 S 8TH AVE UNIT 128 BRIGHTON CO 80601-3561

CURRENT RESIDENT 1287 S 8TH AVE UNIT 129 BRIGHTON CO 80601-3561

CURRENT RESIDENT 1287 S 8TH AVE UNIT 130 BRIGHTON CO 80601-3561

CURRENT RESIDENT 1287 S 8TH AVE UNIT 131 BRIGHTON CO 80601-3561 CURRENT RESIDENT 1287 S 8TH AVE UNIT 132 BRIGHTON CO 80601-3561

CURRENT RESIDENT 1287 S 8TH AVE UNIT 225 BRIGHTON CO 80601-3562

CURRENT RESIDENT 1287 S 8TH AVE UNIT 226 BRIGHTON CO 80601-3562

CURRENT RESIDENT 1287 S 8TH AVE UNIT 227 BRIGHTON CO 80601-3562

CURRENT RESIDENT 1287 S 8TH AVE UNIT 228 BRIGHTON CO 80601-3562

CURRENT RESIDENT 1287 S 8TH AVE UNIT 229 BRIGHTON CO 80601-3562

CURRENT RESIDENT 1287 S 8TH AVE UNIT 230 BRIGHTON CO 80601-3562

CURRENT RESIDENT 1287 S 8TH AVE UNIT 231 BRIGHTON CO 80601-3562

CURRENT RESIDENT 1287 S 8TH AVE UNIT 232 BRIGHTON CO 80601-3563

CURRENT RESIDENT 1287 S 8TH AVE UNIT 325 BRIGHTON CO 80601-3564 CURRENT RESIDENT 1287 S 8TH AVE UNIT 326 BRIGHTON CO 80601-3564

CURRENT RESIDENT 1287 S 8TH AVE UNIT 327 BRIGHTON CO 80601-3564

CURRENT RESIDENT 1287 S 8TH AVE UNIT 328 BRIGHTON CO 80601-3564

CURRENT RESIDENT 1287 S 8TH AVE UNIT 329 BRIGHTON CO 80601-3564

CURRENT RESIDENT 1287 S 8TH AVE UNIT 330 BRIGHTON CO 80601-3564

CURRENT RESIDENT 1287 S 8TH AVE UNIT 331 BRIGHTON CO 80601-3564

CURRENT RESIDENT 1287 S 8TH AVE UNIT 332 BRIGHTON CO 80601-3564

CURRENT RESIDENT 1287 S 8TH AVE UNIT 133 BRIGHTON CO 80601-3565

CURRENT RESIDENT 1287 S 8TH AVE UNIT 134 BRIGHTON CO 80601-3565

CURRENT RESIDENT 1287 S 8TH AVE UNIT 135 BRIGHTON CO 80601-3565 CURRENT RESIDENT 1287 S 8TH AVE UNIT 136 BRIGHTON CO 80601-3565

CURRENT RESIDENT 1287 S 8TH AVE UNIT 137 BRIGHTON CO 80601-3565

CURRENT RESIDENT 1287 S 8TH AVE UNIT 138 BRIGHTON CO 80601-3565

CURRENT RESIDENT 1287 S 8TH AVE UNIT 139 BRIGHTON CO 80601-3565

CURRENT RESIDENT 1287 S 8TH AVE UNIT 140 BRIGHTON CO 80601-3566

CURRENT RESIDENT 1287 S 8TH AVE UNIT 233 BRIGHTON CO 80601-3567

CURRENT RESIDENT 1287 S 8TH AVE UNIT 234 BRIGHTON CO 80601-3567

CURRENT RESIDENT 1287 S 8TH AVE UNIT 235 BRIGHTON CO 80601-3567

CURRENT RESIDENT 1287 S 8TH AVE UNIT 236 BRIGHTON CO 80601-3567

CURRENT RESIDENT 1287 S 8TH AVE UNIT 237 BRIGHTON CO 80601-3567 CURRENT RESIDENT 1287 S 8TH AVE UNIT 239 BRIGHTON CO 80601-3568

CURRENT RESIDENT 1287 S 8TH AVE UNIT 240 BRIGHTON CO 80601-3568

CURRENT RESIDENT 1287 S 8TH AVE UNIT 333 BRIGHTON CO 80601-3569

CURRENT RESIDENT 1287 S 8TH AVE UNIT 334 BRIGHTON CO 80601-3569

CURRENT RESIDENT 1287 S 8TH AVE UNIT 335 BRIGHTON CO 80601-3569

CURRENT RESIDENT 1287 S 8TH AVE UNIT 336 BRIGHTON CO 80601-3569

CURRENT RESIDENT 1287 S 8TH AVE UNIT 337 BRIGHTON CO 80601-3569

CURRENT RESIDENT 1287 S 8TH AVE UNIT 338 BRIGHTON CO 80601-3569

CURRENT RESIDENT 1287 S 8TH AVE UNIT 339 BRIGHTON CO 80601-3569

CURRENT RESIDENT 1287 S 8TH AVE UNIT 340 BRIGHTON CO 80601-3569 CURRENT RESIDENT 1287 S 8TH AVE UNIT 141 BRIGHTON CO 80601-3570

CURRENT RESIDENT 1287 S 8TH AVE UNIT 142 BRIGHTON CO 80601-3570

CURRENT RESIDENT 1287 S 8TH AVE UNIT 143 BRIGHTON CO 80601-3570

CURRENT RESIDENT 1287 S 8TH AVE UNIT 144 BRIGHTON CO 80601-3570

CURRENT RESIDENT 1287 S 8TH AVE UNIT 145 BRIGHTON CO 80601-3570

CURRENT RESIDENT 1287 S 8TH AVE UNIT 146 BRIGHTON CO 80601-3570

CURRENT RESIDENT 1287 S 8TH AVE UNIT 147 BRIGHTON CO 80601-3571

CURRENT RESIDENT 1287 S 8TH AVE UNIT 148 BRIGHTON CO 80601-3571

CURRENT RESIDENT 1287 S 8TH AVE UNIT 241 BRIGHTON CO 80601-3572

CURRENT RESIDENT 1287 S 8TH AVE UNIT 242 BRIGHTON CO 80601-3572 CURRENT RESIDENT 1287 S 8TH AVE UNIT 243 BRIGHTON CO 80601-3572

CURRENT RESIDENT 1287 S 8TH AVE UNIT 244 BRIGHTON CO 80601-3572

CURRENT RESIDENT 1287 S 8TH AVE UNIT 245 BRIGHTON CO 80601-3572

CURRENT RESIDENT 1287 S 8TH AVE UNIT 341 BRIGHTON CO 80601-3573

CURRENT RESIDENT 1287 S 8TH AVE UNIT 342 BRIGHTON CO 80601-3573

CURRENT RESIDENT 1287 S 8TH AVE UNIT 343 BRIGHTON CO 80601-3573

CURRENT RESIDENT 1287 S 8TH AVE UNIT 344 BRIGHTON CO 80601-3573

CURRENT RESIDENT 1287 S 8TH AVE UNIT 345 BRIGHTON CO 80601-3573

CURRENT RESIDENT 1287 S 8TH AVE UNIT 346 BRIGHTON CO 80601-3573

CURRENT RESIDENT 1287 S 8TH AVE UNIT 347 BRIGHTON CO 80601-3574 CURRENT RESIDENT 1287 S 8TH AVE UNIT 348 BRIGHTON CO 80601-3574

CURRENT RESIDENT 1287 S 8TH AVE UNIT 149 BRIGHTON CO 80601-3575

CURRENT RESIDENT 1287 S 8TH AVE UNIT 150 BRIGHTON CO 80601-3575

CURRENT RESIDENT 1287 S 8TH AVE UNIT 151 BRIGHTON CO 80601-3575

CURRENT RESIDENT 1287 S 8TH AVE UNIT 152 BRIGHTON CO 80601-3575

CURRENT RESIDENT 1287 S 8TH AVE UNIT 153 BRIGHTON CO 80601-3575

CURRENT RESIDENT 1287 S 8TH AVE UNIT 154 BRIGHTON CO 80601-3575

CURRENT RESIDENT 1287 S 8TH AVE UNIT 155 BRIGHTON CO 80601-3575

CURRENT RESIDENT 1287 S 8TH AVE UNIT 156 BRIGHTON CO 80601-3575

CURRENT RESIDENT 1287 S 8TH AVE UNIT 249 BRIGHTON CO 80601-3576 CURRENT RESIDENT 1287 S 8TH AVE UNIT 250 BRIGHTON CO 80601-3576

CURRENT RESIDENT 1287 S 8TH AVE UNIT 251 BRIGHTON CO 80601-3577

CURRENT RESIDENT 1287 S 8TH AVE UNIT 252 BRIGHTON CO 80601-3577

CURRENT RESIDENT 1287 S 8TH AVE UNIT 253 BRIGHTON CO 80601-3577

CURRENT RESIDENT 1287 S 8TH AVE UNIT 254 BRIGHTON CO 80601-3577

CURRENT RESIDENT 1287 S 8TH AVE UNIT 255 BRIGHTON CO 80601-3577

CURRENT RESIDENT 1287 S 8TH AVE UNIT 256 BRIGHTON CO 80601-3577

CURRENT RESIDENT 1287 S 8TH AVE UNIT 352 BRIGHTON CO 80601-3578

CURRENT RESIDENT 1287 S 8TH AVE UNIT 353 BRIGHTON CO 80601-3578

CURRENT RESIDENT 1287 S 8TH AVE UNIT 354 BRIGHTON CO 80601-3578 CURRENT RESIDENT 1287 S 8TH AVE UNIT 355 BRIGHTON CO 80601-3578

CURRENT RESIDENT 1287 S 8TH AVE UNIT 356 BRIGHTON CO 80601-3578

CURRENT RESIDENT 1287 S 8TH AVE UNIT 157 BRIGHTON CO 80601-3579

CURRENT RESIDENT 1287 S 8TH AVE UNIT 158 BRIGHTON CO 80601-3579

CURRENT RESIDENT 1287 S 8TH AVE UNIT 159 BRIGHTON CO 80601-3580

CURRENT RESIDENT 1287 S 8TH AVE UNIT 160 BRIGHTON CO 80601-3580

CURRENT RESIDENT 1287 S 8TH AVE UNIT 161 BRIGHTON CO 80601-3580

CURRENT RESIDENT 1287 S 8TH AVE UNIT 162 BRIGHTON CO 80601-3580

CURRENT RESIDENT 1287 S 8TH AVE UNIT 163 BRIGHTON CO 80601-3580

CURRENT RESIDENT 1287 S 8TH AVE UNIT 164 BRIGHTON CO 80601-3580 CURRENT RESIDENT 1287 S 8TH AVE UNIT 257 BRIGHTON CO 80601-3581

CURRENT RESIDENT 1287 S 8TH AVE UNIT 258 BRIGHTON CO 80601-3581

CURRENT RESIDENT 1287 S 8TH AVE UNIT 259 BRIGHTON CO 80601-3581

CURRENT RESIDENT 1287 S 8TH AVE UNIT 260 BRIGHTON CO 80601-3581

CURRENT RESIDENT 1287 S 8TH AVE UNIT 261 BRIGHTON CO 80601-3581

CURRENT RESIDENT 1287 S 8TH AVE UNIT 262 BRIGHTON CO 80601-3581

CURRENT RESIDENT 1287 S 8TH AVE UNIT 263 BRIGHTON CO 80601-3581

CURRENT RESIDENT 1287 S 8TH AVE UNIT 264 BRIGHTON CO 80601-3581

CURRENT RESIDENT 1287 S 8TH AVE UNIT 357 BRIGHTON CO 80601-3582

CURRENT RESIDENT 1287 S 8TH AVE UNIT 360 BRIGHTON CO 80601-3582 CURRENT RESIDENT 1287 S 8TH AVE UNIT 361 BRIGHTON CO 80601-3583

CURRENT RESIDENT 1287 S 8TH AVE UNIT 364 BRIGHTON CO 80601-3583

CURRENT RESIDENT 1287 S 8TH AVE UNIT 165 BRIGHTON CO 80601-3584

CURRENT RESIDENT 1287 S 8TH AVE UNIT 166 BRIGHTON CO 80601-3584

CURRENT RESIDENT 1287 S 8TH AVE UNIT 167 BRIGHTON CO 80601-3584

CURRENT RESIDENT 1287 S 8TH AVE UNIT 168 BRIGHTON CO 80601-3584

CURRENT RESIDENT 1287 S 8TH AVE UNIT 169 BRIGHTON CO 80601-3584

CURRENT RESIDENT 1287 S 8TH AVE UNIT 170 BRIGHTON CO 80601-3584

CURRENT RESIDENT 1287 S 8TH AVE UNIT 171 BRIGHTON CO 80601-3584

CURRENT RESIDENT 1287 S 8TH AVE UNIT 172 BRIGHTON CO 80601-3584 CURRENT RESIDENT 1287 S 8TH AVE UNIT 265 BRIGHTON CO 80601-3585

CURRENT RESIDENT 1287 S 8TH AVE UNIT 266 BRIGHTON CO 80601-3585

CURRENT RESIDENT 1287 S 8TH AVE UNIT 267 BRIGHTON CO 80601-3586

CURRENT RESIDENT 1287 S 8TH AVE UNIT 268 BRIGHTON CO 80601-3586

CURRENT RESIDENT 1287 S 8TH AVE UNIT 269 BRIGHTON CO 80601-3586

CURRENT RESIDENT 1287 S 8TH AVE UNIT 270 BRIGHTON CO 80601-3586

CURRENT RESIDENT 1287 S 8TH AVE UNIT 271 BRIGHTON CO 80601-3586

CURRENT RESIDENT 1287 S 8TH AVE UNIT 272 BRIGHTON CO 80601-3586

CURRENT RESIDENT 1287 S 8TH AVE UNIT 368 BRIGHTON CO 80601-3587

CURRENT RESIDENT 1287 S 8TH AVE UNIT 369 BRIGHTON CO 80601-3587 CURRENT RESIDENT 1287 S 8TH AVE UNIT 173 BRIGHTON CO 80601-3588

CURRENT RESIDENT 1287 S 8TH AVE UNIT 174 BRIGHTON CO 80601-3588

CURRENT RESIDENT 1287 S 8TH AVE UNIT 175 BRIGHTON CO 80601-3589

CURRENT RESIDENT 1287 S 8TH AVE UNIT 176 BRIGHTON CO 80601-3589

CURRENT RESIDENT 1287 S 8TH AVE UNIT 177 BRIGHTON CO 80601-3589

CURRENT RESIDENT 1287 S 8TH AVE UNIT 178 BRIGHTON CO 80601-3589

CURRENT RESIDENT 1287 S 8TH AVE UNIT 179 BRIGHTON CO 80601-3589

CURRENT RESIDENT 1287 S 8TH AVE UNIT 180 BRIGHTON CO 80601-3589

CURRENT RESIDENT 1287 S 8TH AVE UNIT 273 BRIGHTON CO 80601-3590

CURRENT RESIDENT 1287 S 8TH AVE UNIT 274 BRIGHTON CO 80601-3590 CURRENT RESIDENT 1287 S 8TH AVE UNIT 275 BRIGHTON CO 80601-3590

CURRENT RESIDENT 1287 S 8TH AVE UNIT 276 BRIGHTON CO 80601-3590

CURRENT RESIDENT 1287 S 8TH AVE UNIT 277 BRIGHTON CO 80601-3590

CURRENT RESIDENT 1287 S 8TH AVE UNIT 278 BRIGHTON CO 80601-3590

CURRENT RESIDENT 1287 S 8TH AVE UNIT 279 BRIGHTON CO 80601-3590

CURRENT RESIDENT 1287 S 8TH AVE UNIT 280 BRIGHTON CO 80601-3590

CURRENT RESIDENT 1287 S 8TH AVE UNIT 373 BRIGHTON CO 80601-3591

CURRENT RESIDENT 1287 S 8TH AVE UNIT 376 BRIGHTON CO 80601-3591

CURRENT RESIDENT 1287 S 8TH AVE UNIT 377 BRIGHTON CO 80601-3592

CURRENT RESIDENT 1287 S 8TH AVE UNIT 380 BRIGHTON CO 80601-3592 CURRENT RESIDENT 1287 S 8TH AVE UNIT 181 BRIGHTON CO 80601-3593

CURRENT RESIDENT 1287 S 8TH AVE UNIT 182 BRIGHTON CO 80601-3593

CURRENT RESIDENT 1287 S 8TH AVE UNIT 183 BRIGHTON CO 80601-3593

CURRENT RESIDENT 1287 S 8TH AVE UNIT 184 BRIGHTON CO 80601-3593

CURRENT RESIDENT 1287 S 8TH AVE UNIT 185 BRIGHTON CO 80601-3593

CURRENT RESIDENT 1287 S 8TH AVE UNIT 186 BRIGHTON CO 80601-3593

CURRENT RESIDENT 1287 S 8TH AVE UNIT 187 BRIGHTON CO 80601-3593

CURRENT RESIDENT 1287 S 8TH AVE UNIT 188 BRIGHTON CO 80601-3593

CURRENT RESIDENT 1287 S 8TH AVE UNIT 281 BRIGHTON CO 80601-3594

CURRENT RESIDENT 1287 S 8TH AVE UNIT 282 BRIGHTON CO 80601-3594 CURRENT RESIDENT 1287 S 8TH AVE UNIT 283 BRIGHTON CO 80601-3595

CURRENT RESIDENT 1287 S 8TH AVE UNIT 284 BRIGHTON CO 80601-3595

CURRENT RESIDENT 1287 S 8TH AVE UNIT 285 BRIGHTON CO 80601-3595

CURRENT RESIDENT 1287 S 8TH AVE UNIT 286 BRIGHTON CO 80601-3595

CURRENT RESIDENT 1287 S 8TH AVE UNIT 287 BRIGHTON CO 80601-3595

CURRENT RESIDENT 1287 S 8TH AVE UNIT 288 BRIGHTON CO 80601-3595

CURRENT RESIDENT 1287 S 8TH AVE UNIT 317 BRIGHTON CO 80601-3596

CURRENT RESIDENT 1287 S 8TH AVE UNIT 318 BRIGHTON CO 80601-3596

CURRENT RESIDENT 1287 S 8TH AVE UNIT 381 BRIGHTON CO 80601-3596

CURRENT RESIDENT 1287 S 8TH AVE UNIT 382 BRIGHTON CO 80601-3596 CURRENT RESIDENT 1287 S 8TH AVE UNIT 383 BRIGHTON CO 80601-3596

CURRENT RESIDENT 1287 S 8TH AVE UNIT 384 BRIGHTON CO 80601-3596

CURRENT RESIDENT 1287 S 8TH AVE UNIT 385 BRIGHTON CO 80601-3596

CURRENT RESIDENT 1287 S 8TH AVE UNIT 386 BRIGHTON CO 80601-3596

CURRENT RESIDENT 1287 S 8TH AVE UNIT 387 BRIGHTON CO 80601-3596

CURRENT RESIDENT 1287 S 8TH AVE UNIT 388 BRIGHTON CO 80601-3596

CURRENT RESIDENT 1287 S 8TH AVE UNIT 238 BRIGHTON CO 80601-3598

CURRENT RESIDENT 1287 S 8TH AVE UNIT 246 BRIGHTON CO 80601-3599

CURRENT RESIDENT 1287 S 8TH AVE UNIT 367 BRIGHTON CO 80601-3608

CURRENT RESIDENT 1287 S 8TH AVE UNIT 366 BRIGHTON CO 80601-3611 CURRENT RESIDENT 1287 S 8TH AVE UNIT 365 BRIGHTON CO 80601-3615

CURRENT RESIDENT 1287 S 8TH AVE UNIT 372 BRIGHTON CO 80601-3616

CURRENT RESIDENT 1287 S 8TH AVE UNIT 371 BRIGHTON CO 80601-3617

CURRENT RESIDENT 1287 S 8TH AVE UNIT 370 BRIGHTON CO 80601-3618

CURRENT RESIDENT 1287 S 8TH AVE UNIT 351 BRIGHTON CO 80601-3619

CURRENT RESIDENT 1287 S 8TH AVE UNIT 350 BRIGHTON CO 80601-3629

CURRENT RESIDENT 1287 S 8TH AVE UNIT 349 BRIGHTON CO 80601-3630

CURRENT RESIDENT 1287 S 8TH AVE UNIT 248 BRIGHTON CO 80601-3723

CURRENT RESIDENT 1287 S 8TH AVE UNIT 247 BRIGHTON CO 80601-3724

CURRENT RESIDENT 14771 CHAMBERS RD BRIGHTON CO 80601-6739 CURRENT RESIDENT 14831 CHAMBERS RD BRIGHTON CO 80601-6739

CURRENT RESIDENT 14650 CHAMBERS RD BRIGHTON CO 80601-6740

CURRENT RESIDENT 1615 BLUEBELL DR BRIGHTON CO 80601-6782

CURRENT RESIDENT 1235 ASTER WAY BRIGHTON CO 80601-6790

CURRENT RESIDENT 1592 WILDFLOWER PL BRIGHTON CO 80601-6792

CURRENT RESIDENT 1203 WILDFLOWER DR BRIGHTON CO 80601-6793

CERTIFICATE OF POSTING



I, Layla Bajelan, do hereby certify that I had the property posted at

14831 Chambers Rd.

on May 3rd, 2021

In accordance with the requirements of the Adams County Zoning Regulations

fayla Bajelan

Layla Bajelan

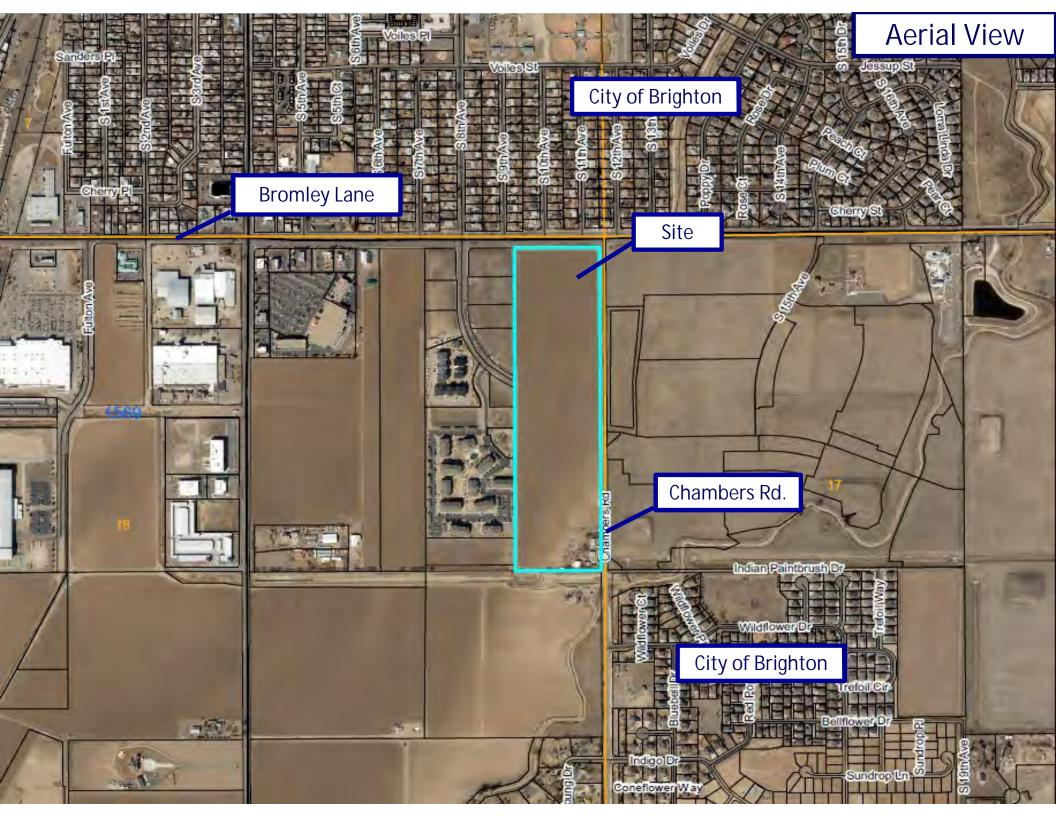
Evelyn Acres Subdivision Exemption PLT2021-00005

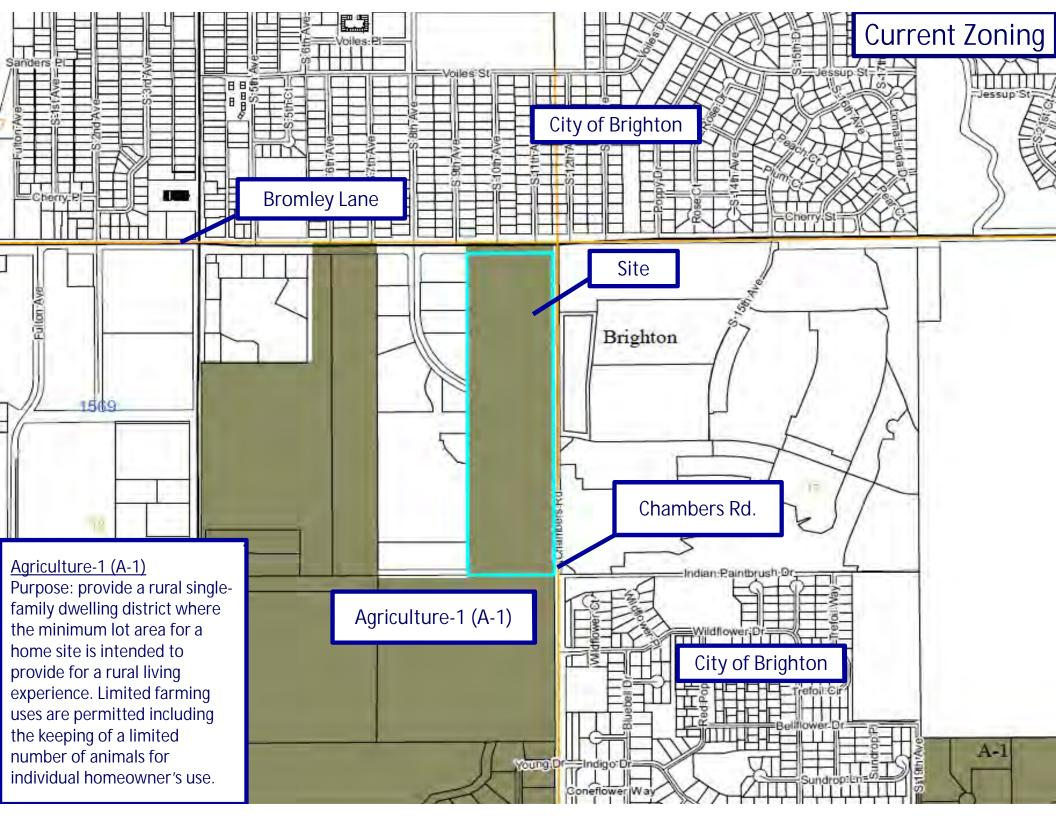
14831 Chambers Rd.

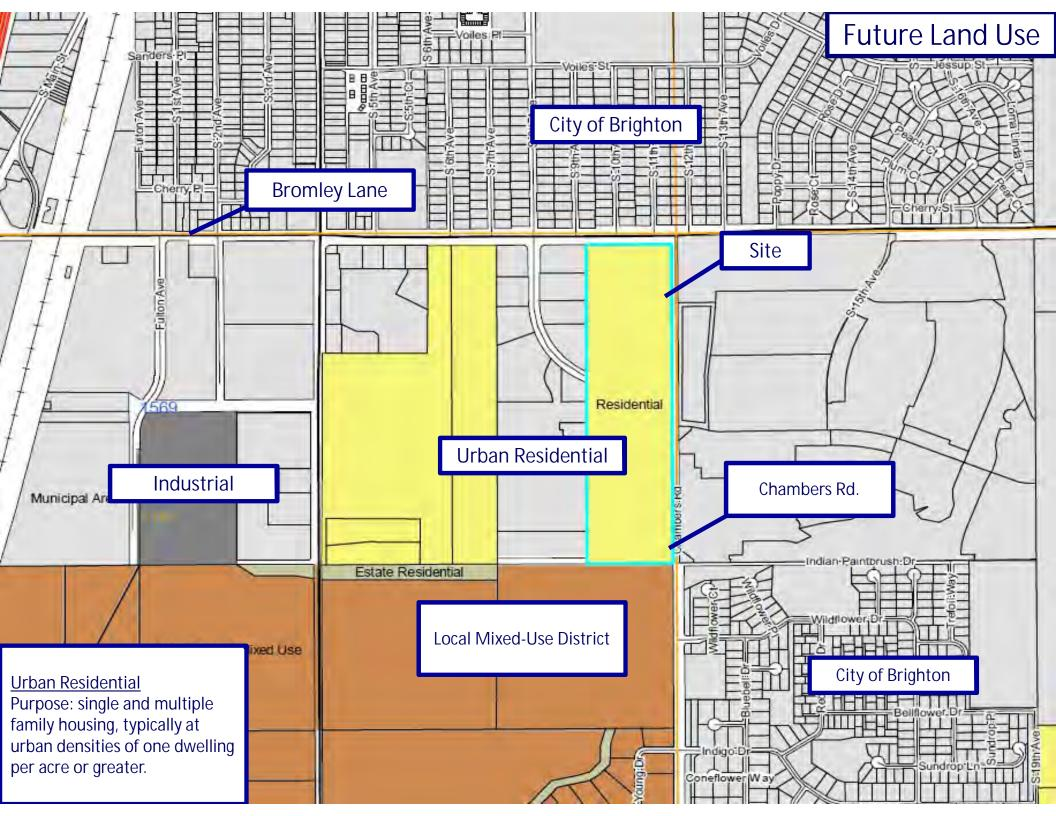
May 25, 2021 Board of County Commissioners Public Hearing Community and Economic Development Department Case Manager: Layla Bajelan

Request

 Subdivision Exemption to create two parcels of approximately 31 acres and 5 acres in size







Criteria for Exemption

Section 2-02-16

1. Consistent with standards and regulations

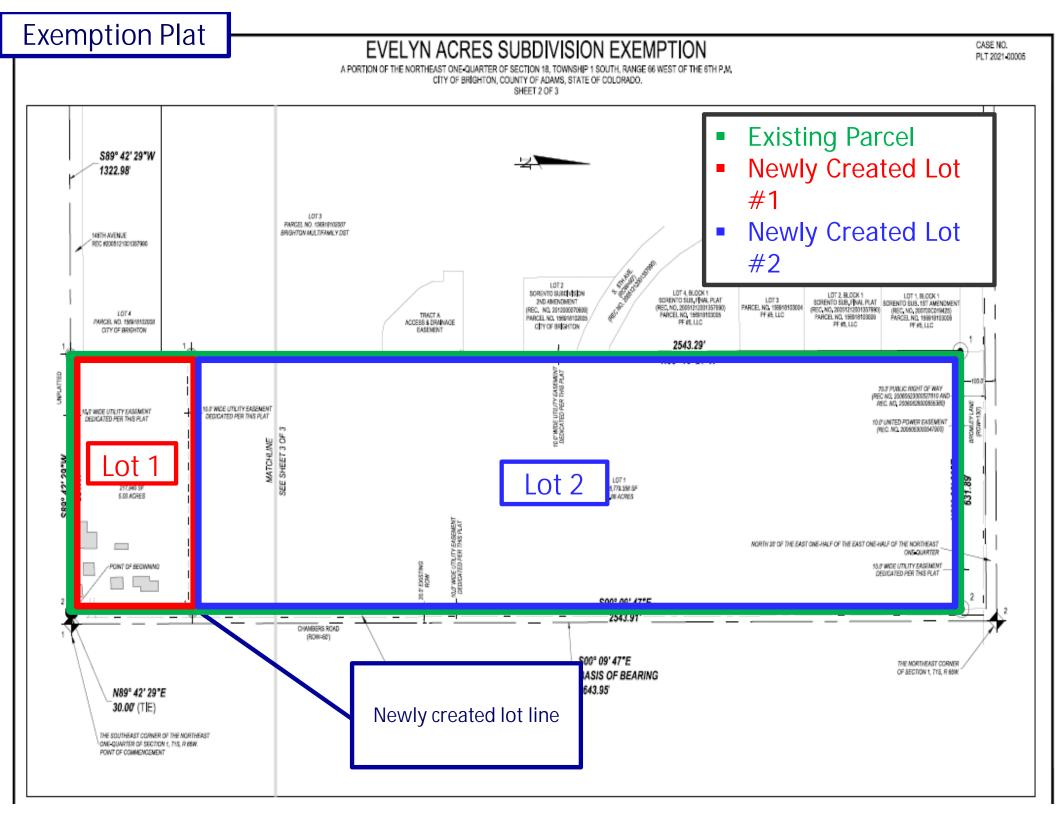
 Subdivision Exemption is a division of land determined not to be within the purpose of Article 28, Title 30 of the Colorado Revised Statutes and is consistent with one of five possible criteria

Criteria of Approval #2

Section 2-02-16

Must meet one of five additional criteria:

- 1. Boundary line adjustments where no additional parcels are created (unplatted land only).
- 2. Exemptions creating additional parcels shall be permitted for parcels with more than one principal residence provided all of the following criteria are met.
- 3. Other divisions of land affected by a deed recorded in the Office of the Adams County Clerk and Recorder that the Board of County Commissioners determines is not within the purposes of this resolution. If it is determined the applicant is using the exemption process to circumvent the subdivision regulations, the applicant shall be required to comply with the applicable sections of this resolution.
- 4. The property which is the subject of the Exemption may not be within any recorded subdivision plat.
- 5. The property which is the subject of the Exemption may not be zoned for commercial or industrial uses.









Referral Comments

Notifications Sent*	# Comments Received
606	1

*Property owners and occupants within 1,000 ft.

Public Comment: Opposition- loss of agricultural lands, traffic concerns, and concerns related to the existing capacity of the schools.

Responding without Concern: ADCO Sherriff's Dept., ADCO Treasure's and Public Trustee, CDOT, City of Commerce City, DWR, RTD, TCHD, Untied Power, Xcel Energy

Staff Recommendation (PLT2021-00005 Evelyn Acres Subdivision Exemption)

Staff recommends APPROVAL of the subject request (PLT2021-00005) with 2 Findings-of-Fact and 1 Note to the Applicant.

Recommended Findings-of-Fact

- 1. The Subdivision Exemption is consistent with and conforms to these standards and regulations.
- 2. The Subdivision Exemption is a division of land determined not to be within the purpose of Article 28, Title 30 of the Colorado Revised Statutes and is consistent with one (1) of the following criteria:
 - a. Boundary line adjustments where no additional parcels are created (unplatted land only).
 - b. Exemptions creating additional parcels shall be permitted for parcels with more than one (1) principal residence provided all of the following criteria are met: (1) Each residence was constructed in conformance with the applicable County regulations in effect at the time the residence was constructed, and provided the structures were not previously considered uninhabitable or accessory to a principal residence (e.g., a guest house, resort or seasonal cabins used in conjunction with a lodge operation or housing for tenant labor); (2) Each residence shall have a documented history of continuous use as a single-family dwelling; and (3) Legal and physical access shall be provided to all parcels by public right-of-way or recorded easement, acceptable to the Adams County Director of Public Works in compliance with the Adams County Engineering Design and Construction Standards.
 - c. Other divisions of land affected by a deed recorded in the Office of the Adams County Clerk and Recorder that the Board of County Commissioners determines is not within the purposes of this resolution. If it is determined the applicant is using the exemption process to circumvent the subdivision regulations, the applicant shall be required to comply with the applicable sections of this resolution.
 - d. The property which is the subject of the Exemption may not be within any recorded subdivision plat.
 - e. The property which is the subject of the Exemption may not be zoned for commercial or industrial uses.

Recommended Note to the Applicant

1. Any additional water rights for the property would need to be approved through a court approved augmentation plan.



COMMUNITY AND ECONOMIC DEVELOPMENT DEPARTMENT

CASE NO.: VAC2020-00003

CASE NAME: Plant and Hall Roadway Vacation

TABLE OF CONTENTS

EXHIBIT 1 – BoCC Staff Report

EXHIBIT 2- Maps

- 2.1 Aerial Map
- 2.2 Zoning Map
- 2.3 Future Land Use Map
- 2.4 Simple Map

EXHIBIT 3- Applicant Information

- 3.1 Applicant Written Explanation
- 3.2 Vacation Plat

EXHIBIT 4- Referral Comments

- 4.1 Referral Comments (Adams County)
- 4.2 Referral Comments (Adams County Sheriff)
- 4.3 Referral Comments (CDOT)
- 4.4 Referral Comments (City of Westminster)
- 4.5 Referral Comments (North Metro Fire Rescue District)
- 4.6 Referral Comments (TCHD)
- 4.7 Referral Comments (United Power)
- 4.8 Referral Comments (Xcel)

EXHIBIT 5- Public Comments

5.1 Public Comment (Burtscher and White)

EXHIBIT 6- Associated Case Materials

- 6.1 Request for Comments
- 6.2 Public Hearing Notice
- 6.3 Newspaper Publication
- 6.4 Referral Agency Labels
- 6.5 Property Owner Labels
- 6.6 Certificate of Posting



COMMUNITY AND ECONOMIC DEVELOPMENT DEPARTMENT STAFF REPORT

Board of County Commissioners

May 25th, 2021

CASE No.: VAC2020-00003 CASE NAME: Plant and Hall Roadway Vacation

Owner/ Applicant's Name:	Robert and Deborah Plant & Erik and Michelle Hall
Owner/Applicant's Address:	1990 West 150th Avenue and 1981 West 149th Avenue
Location of Request:	1990 West 150th Avenue and 1981 West 149th Avenue
	Broomfield, Colorado 80023
Nature of Request:	Vacate a portion of the Shoshone Street public right-of-way that is located adjacent to 1990 West 150th Avenue and 1981 West 149th Avenue
Zone District:	Agriculture-1 (A-1) and Agriculture-2 (A-2)
Parcel Numbers:	0157316206009 & 0157316206011
Proposed Uses:	Single-family residential
Existing Use:	Single-family residential
Hearing Date(s):	BoCC: May 25 th , 2021 / 9:30 a.m.
Report Date:	May 5 th , 2021
Case Manager:	Layla Bajelan, Long Range Planner II
Recommendation:	Approval with 6 Findings-of-Fact

SUMMARY OF APPLICATION

Background

Initially, the applicants were requesting to vacate a portion of Shoshone Street, a portion of West 150th Avenue, and a portion of Tejon Street. The Adams County Public Works Department did not support the vacation requests for the portions of West 150th Avenue and Tejon Street, so the applicants have chosen to only pursue the vacation for a portion of Shoshone Street.

The applicants are requesting to vacate approximately 605 linear feet, or roughly 15,122 square feet (.35 acres) of the west half of the Shoshone Street public right-of-way that is located along

the eastern property line of the properties located at 1990 West 150th Avenue and 1981 West 149th Avenue.

Today, only a portion of the Shoshone Street roadway remains as public right-of-way at this location between West 149th Avenue and West 150th Avenue, as the east half of the road had already been vacated and was incorporated in the residential lots to the east. The roadway vacation for the eastern half of Shoshone Street was finalized in the Waddle Subdivision, Block 6- Amended Plat (Case Number PRJ2004-00008). If approved, the vacated portion of the public right-of-way would be incorporated into the subject properties.

Development Standards and Regulations Requirements

Per Section 2-02-18-08-06 of the County's Development Standards and Regulations, the proposed Roadway Vacation must conform to the requirements of the County's Development Standards. The vacation cannot result in the creation of nonconforming lots, and in the case of nonconforming lots, the nonconformity cannot be increased. No parcel can be created without access because of the street right-of-way vacation. The subject request must not adversely affect the public health, safety, and general welfare.

Half of the Shoshone Street right-of-way has been previously vacated from West 149th Avenue to West 150th Avenue, so therefore this portion of Shoshone Street is not anticipated to ever be developed. Currently, the applicants and their surrounding neighbors do not use any portions of Shoshone Street for access; therefore, this request will not leave any land adjoining the roadway without an established public road or private access easement connecting said land with another established public road.

Future Land Use Designation and Goals of the Comprehensive Plan

The Comprehensive Plan designates the subject site as Estate Residential. Per Chapter 5 of the Imagine Adams Comprehensive Plan, the purpose of the Estate Residential future land use category is to provide limited opportunities for ex-urban or rural lifestyles in the County. Those areas are designated for single family housing at lower densities, typically no greater than one unit per acre, and compatible uses such as schools and parks. Under certain circumstances, net densities for Estate Residential areas may be as low as one unit per acre, provided that development is clustered so as to preserve a significant amount of open space or agricultural land.

The roadway vacation will have no effect on the Future Land Use designation, as the subject properties and surrounding properties are currently developed in conformance with it.

Site Characteristics:

The subject properties are both roughly 1.8 acres in size and are developed with single-family residences and accessory structures. The property at 1990 West 150th Avenue was recently approved for a riding academy and is the location of the Mount Moriah Stables. Meanwhile, the public right-of-way that is proposed to be vacated is currently a grassy strip that is being utilized by the adjacent properties. The subject parcels do have fencing that extends into the right-of-way along this area.

Northwest	North	Northeast
<u>A-1</u>	<u>A-1</u>	<u>A-1</u>
Single-Family residential	Vacant	Vacant
West	Subject Property	East
<u>A-2</u>	<u>A-1 and A-2</u>	<u>A-1</u>
Single- Family residential	Single family residential	Single-Family residential
Southwest	South	Southeast
<u>A-1</u>	<u>A-2</u>	<u>A-2</u>
Single-Family residential	Single-Family residential	Single-Family residential

Surrounding Zoning Designations and Existing Use Activity:

Compatibility with the Surrounding Land Uses

Vacation of the right-of-way and intended development of the site is compatible with the surrounding area. The majority of the properties immediately surrounding the applicant's site are developed with single-family dwellings or are currently undeveloped. The eastern half of the Shoshone Street right-of-way had been previously vacated and incorporated into the adjacent residential lots. This request would bring the subject properties more into conformance with the surrounding properties.

The Roadway Vacation will not negatively impact surrounding uses that exist in the immediate vicinity or throughout the County, as the overall application would not remove existing points of access for any developed lots and would instead remove a nuisance condition that currently exists for properties that are located adjacent to the public roadway.

Staff Recommendation

Based upon the application, the criteria for Roadway Vacation approval, and a recent site visit, staff recommends Approval of this request with 6 Findings-of-Fact.

Findings of fact:

- 1. The roadway vacation complies with these standards and regulations and the original conditions of approval.
- 2. Nonconforming lots are not created, and in the case of nonconforming lots, the nonconformity is not increased.
- 3. The roadway vacation is in keeping with the purpose and intent of the subdivision regulations.
- 4. The approval will not adversely affect the public health, safety, and welfare.
- 5. The vacation does not leave any land adjoining the roadway without an established public road or private access easement connecting said land with another established public road.
- 6. If the roadway is a state or federal highway, the vacation has been approved by the state transportation commission.

CITIZEN COMMENTS

Number of Referrals to Property Owners	Number of Comments Received
32	1

All property owners and occupants within 750 feet of the subject property were notified of the request. Staff has received one public comment on this request. The public comment was in support of this request citing that many of the neighbors in the area have been approved for similar requests.

REFERRAL AGENCY COMMENTS

Responding with Concerns:

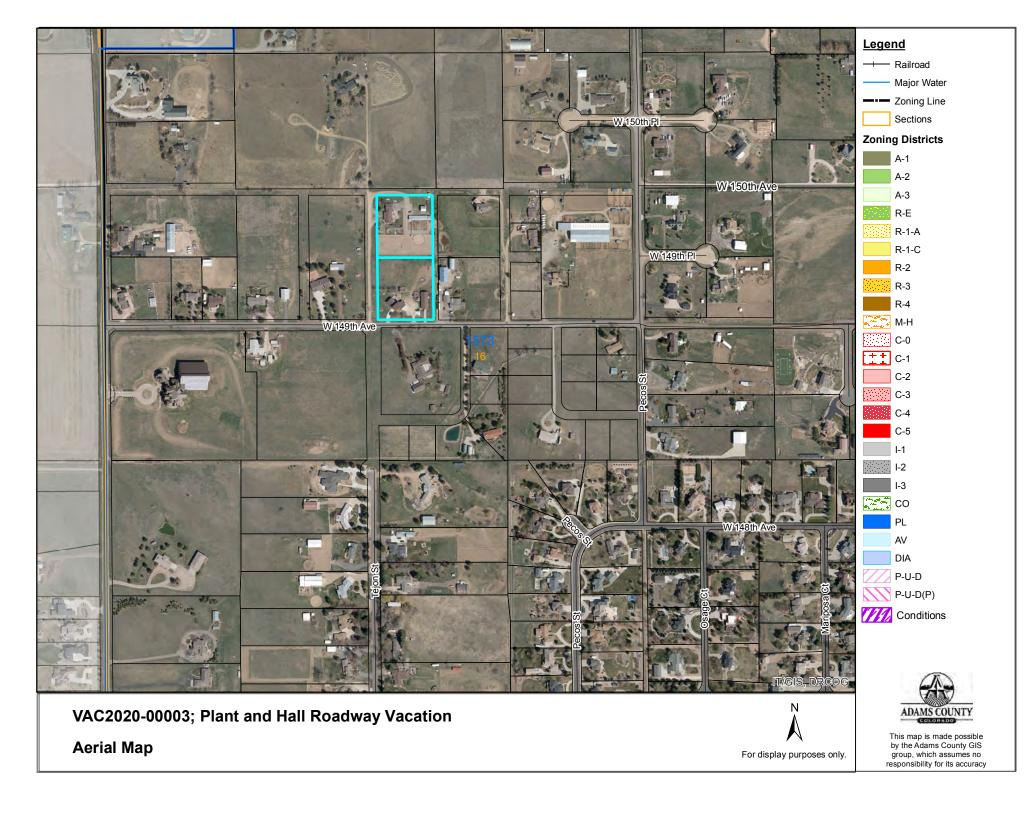
None

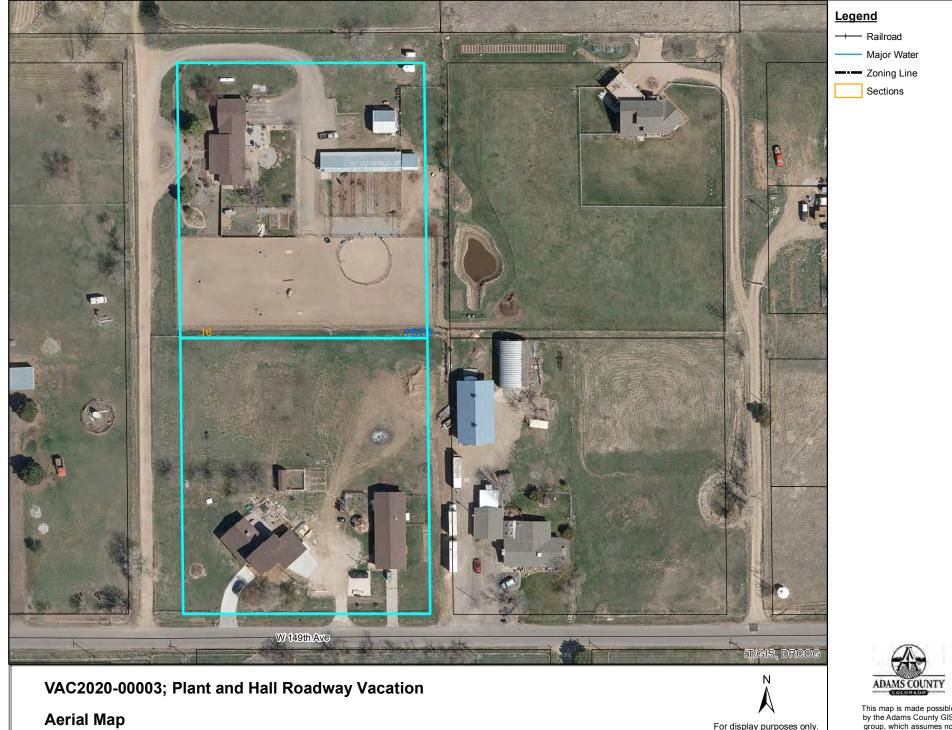
Responding without Concerns:

Adams County Sheriff's Department City of Westminster Colorado Department of Transportation (CDOT) North Metro Fire Rescue District Tri-County Health Department (TCHD) United Power Xcel Energy

Notified but not Responding / Considered a Favorable Response:

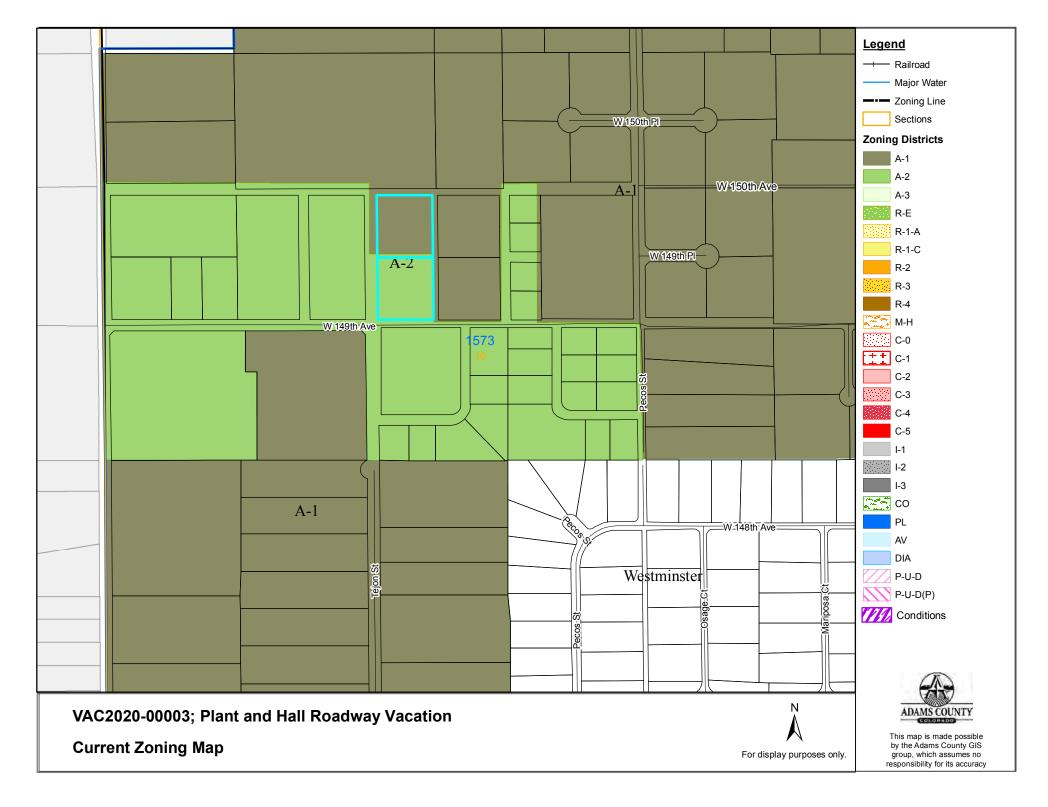
Adams 12 Five Star Schools Adams County Attorney's Office Adams County Code Compliance Adams County Parks and Open Space Department Century Link, Inc. City of Westminster Comcast Metro Wastewater Reclamation North Metro Fire District Regional Transportation District (RTD) Westminster Fire Department



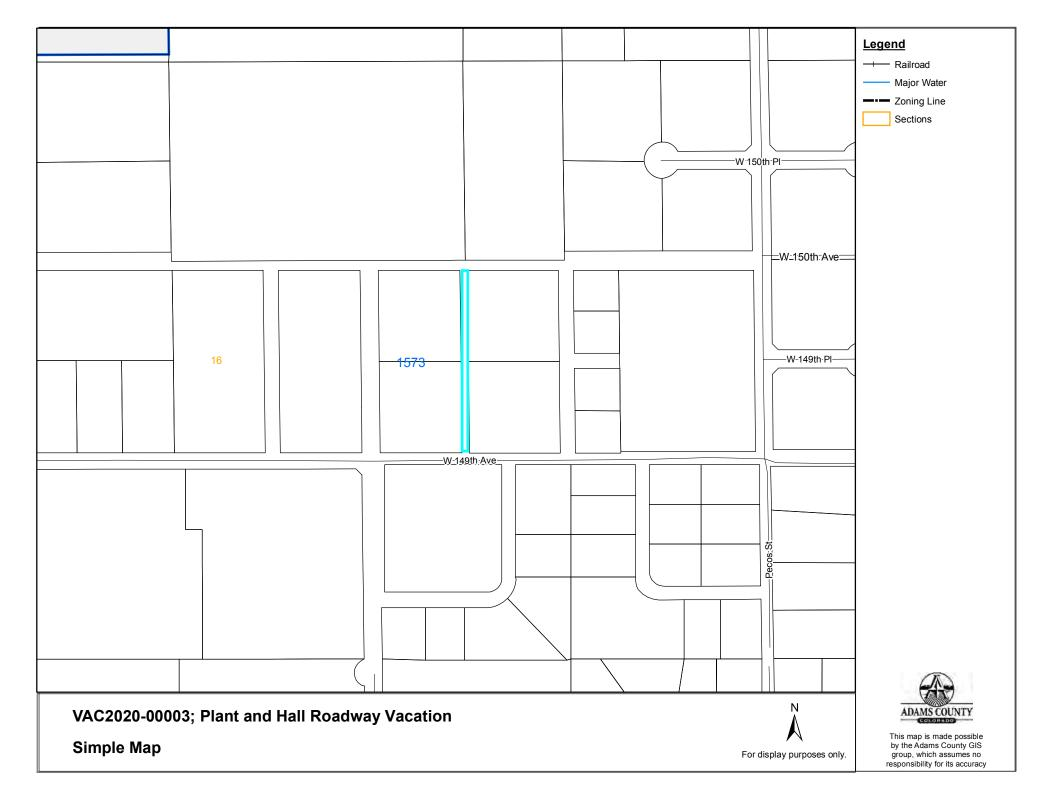


For display purposes only.

This map is made possible by the Adams County GIS group, which assumes no responsibility for its accuracy





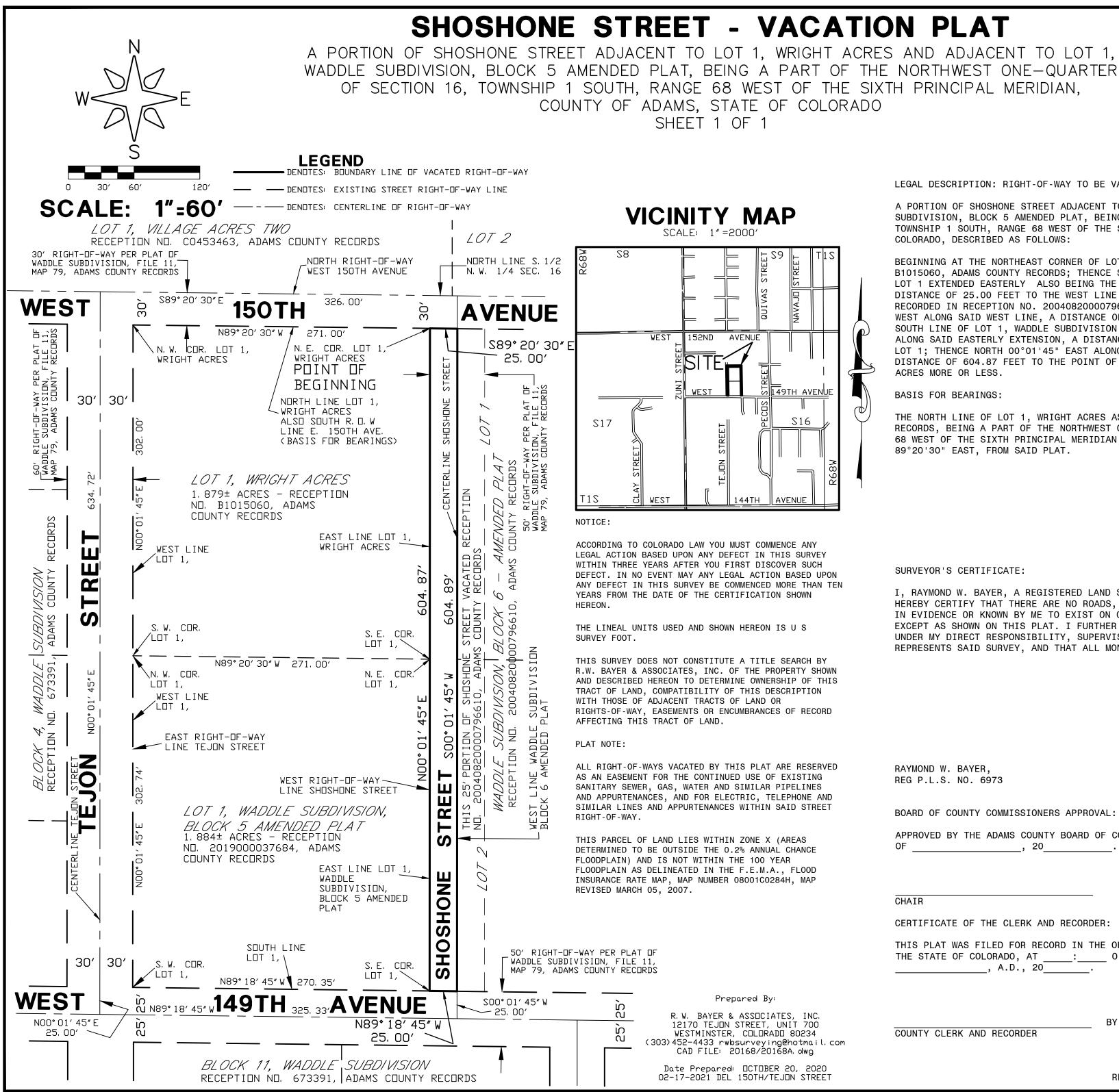


EXPLANATION OF PROJECT

Shoshone Street Right-Of-Way Vacation

We are applying as Applicant and Co-Applicant, in coordination with the adjacent neighboring property owners to our south, Erik and Michelle Hall, for the purpose of vacating the undeveloped, west half of the Shoshone Street Right-of-way (ROW) between W. 149th Avenue and W. 150th Avenue. This ROW is adjacent to parcels 0157316206011 (Hall) and 0157316206009 (Plant) and extends neither north nor south of these two parcels.

The eastern half was previously vacated (Case # PRI2004-00008). Any utility easements within this ROW will remain as they are.



CASE NO.: VAC2020-00003

LEGAL DESCRIPTION: RIGHT-OF-WAY TO BE VACATED BY THIS PLAT

A PORTION OF SHOSHONE STREET ADJACENT TO LOT 1, WRIGHT ACRES AND ADJACENT TO LOT 1, WADDLE SUBDIVISION, BLOCK 5 AMENDED PLAT, BEING A PART OF THE NORTHWEST ONE-QUARTER OF SECTION 16, TOWNSHIP 1 SOUTH, RANGE 68 WEST OF THE SIXTH PRINCIPAL MERIDIAN, COUNTY OF ADAMS, STATE OF COLORADO, DESCRIBED AS FOLLOWS:

BEGINNING AT THE NORTHEAST CORNER OF LOT 1, WRIGHT ACRES AS RECORDED IN RECEPTION NO. B1015060, ADAMS COUNTY RECORDS; THENCE SOUTH 89°20'30" EAST ALONG THE NORTH LINE OF SAID LOT 1 EXTENDED EASTERLY ALSO BEING THE SOUTH RIGHT-OF-WAY LINE OF EAST 150TH AVENUE, A DISTANCE OF 25.00 FEET TO THE WEST LINE OF WADDLE SUBDIVISION, BLOCK 6 AMENDED PLAT AS RECORDED IN RECEPTION NO. 20040820000796610, ADAMS COUNTY RECORDS; THENCE SOUTH 00°01'45" WEST ALONG SAID WEST LINE, A DISTANCE OF 604.89 FEET TO THE EASTERLY EXTENSION OF THE SOUTH LINE OF LOT 1, WADDLE SUBDIVISION, BLOCK 5 AMENDED PLAT; THENCE NORTH 89°18'45" WEST ALONG SAID EASTERLY EXTENSION, A DISTANCE OF 25.00 FEET TO THE SOUTHEAST CORNER OF SAID LOT 1; THENCE NORTH 00°01'45" EAST ALONG THE WEST RIGHT-OF-WAY LINE OF SHOSHONE STREET, A DISTANCE OF 604.87 FEET TO THE POINT OF BEGINNING. CONTAINS 15,122 SQUARE FEET OR 0.347 ACRES MORE OR LESS.

BASIS FOR BEARINGS:

THE NORTH LINE OF LOT 1, WRIGHT ACRES AS RECORDED IN RECEPTION NO. B1015060, ADAMS COUNTY RECORDS, BEING A PART OF THE NORTHWEST ONE-QUARTER OF SECTION 16, TOWNSHIP 1 SOUTH, RANGE 68 WEST OF THE SIXTH PRINCIPAL MERIDIAN, COUNTY OF ADAMS, STATE OF COLORADO, BEARS SOUTH 89°20'30" EAST, FROM SAID PLAT.

SURVEYOR'S CERTIFICATE:

I, RAYMOND W. BAYER, A REGISTERED LAND SURVEYOR, REGISTERED IN THE STATE OF COLORADO, DO HEREBY CERTIFY THAT THERE ARE NO ROADS, PIPELINES, IRRIGATION DITCHES OR OTHER EASEMENTS IN EVIDENCE OR KNOWN BY ME TO EXIST ON OR ACROSS THE HEREIN BEFORE DESCRIBED PROPERTY, EXCEPT AS SHOWN ON THIS PLAT. I FURTHER CERTIFY THAT THIS SURVEY WAS PERFORMED BY ME OR UNDER MY DIRECT RESPONSIBILITY, SUPERVISION AND CHECKING, AND THAT THIS PLAT ACCURATELY REPRESENTS SAID SURVEY, AND THAT ALL MONUMENTS EXIST AS SHOWN HEREON.

RAYMOND W. BAYER, REG P.L.S. NO. 6973

BOARD OF COUNTY COMMISSIONERS APPROVAL:

APPROVED BY THE ADAMS COUNTY BOARD OF COUNTY COMMISSIONERS THIS DAY _, 20

CHAIR

CERTIFICATE OF THE CLERK AND RECORDER:

THIS PLAT WAS FILED FOR RECORD IN THE OFFICE OF THE ADAMS COUNTY CLERK AND RECORDER. IN THE STATE OF COLORADO, AT _____ O'CLOCK ____.M., ON THE _____ DAY OF , A.D., 20

COUNTY CLERK AND RECORDER

```
BY:
   DEPUTY
```

RECEPTION NO.:

Commenting Division: Planning Name of Reviewer: Holden Pederson Email and Phone Number: HPederson@adcogov.org / 720-523-6847

PLN1: Staff can bring this three part request forward to public hearing as a single Roadway Vacation application, but it may be in the applicant's best interest to separate this request into three different applications that can be considered individually by the Board of County Commissioners. If the commissioners approve of one or two of the components but disapprove of the third component, separating this request into three different applications would allow the commissioners to choose which of the components of the overall request they will allow to be vacated and which they will not allow to be vacated. Otherwise, the commissioners may be required to outright deny the entire request if they disapprove of a single component.

- a. If the applicant chooses to separate their overall request into three different applications, they will need to submit separate Roadway Vacation Plats as part of each application that are specific for each component and each roadway that is proposed to be vacated.
- b. If the applicant does not choose to separate their overall request into three different applications, the applicant can proceed with the single Vacation Plat but should be aware of the risk that the commissioners may deny the entire request if they do not approve of a single component. Public Work's support or lack of support for each right-of-way that is proposed to be vacated may be a good indication whether or not each component will be supported by staff during the public hearing.

PLN2: Applicant should clarify, if the east half of Tejon Street is vacated, will the entirety of the private roadway that provides access to the Plant and Gerbrandt properties remain within the public right-of-way? Or would a portion of that roadway be removed from the public right-of-way?

PLN3: Does the applicant intend to vacate the entirety of West 150th Avenue and incorporate it into the Plant property? The south half appears to represent the existing private road that provides access to the Plant property, while the north half appears to be located within the Gerbrandt property as part of their enclosed pasture with improvements (fencing) already constructed within the area.

- a. Applicant should clarify if they intend to vacate the entirety of the roadway or only the south half. A request to vacate the entire roadway will require additional research by staff in order to determine the legality of the proposal and in order to determine exactly how the road was originally created.
- b. Similar to the PLN2 comment above, if the applicant does intend to vacate only the south half, will the entirety of the private roadway that provides access to the Plant property be incorporated into their property? Or would a portion of that roadway remain within the public right-of-way?
- c. If the applicant does intend to vacate only the south half, will any portion of the Gerbrandt property's enclosed pasture that is currently located within the public right-of-way be impacted by this request? Has the applicant consulted with the Gerbrandt property owners in order to verify that none of their constructed improvements that are located within the public right-of-way will be impacted and that they support this request?

PLN4: Private roadways along Tejon Street and West 150th Avenue are being maintained per the zoning hearing agreement case #59-91-ZC-AP that was recorded on July 8, 1991. Improvements (such as fencing and landscaping) within Shoshone Street are currently allowed by an encroachment agreement

that was recorded for the Plant property on June 23, 2020. The east half of Shoshone Street has already been vacated as part of case #PRJ2004-00008 into the neighboring properties.

a. Applicant should provide some additional details in order to describe how the private roadways are currently being maintained according to the agreement that is in place between the Plant and Gerbrandt properties.

PLN5: If the applicant is uncertain whether or not existing improvements or roadways are currently located in the areas that are proposed to be vacated, then the services of a professional land surveyor may be required in order to verify the location of the existing property lines as compared to the centerlines of the rights-of-way.

- a. Staff recommends referencing the Improvement Survey Plat that was submitted in order to assist the applicant in verifying this information.
- b. Applicant should provide a revised written explanation for this project in order to include these types of details about existing improvements and whether or not they will be impacted by the three components of the overall request. The resubmitted written explanation should also describe the proposal for vacating all of or only a portion of West 150th Avenue in greater detail.

Commenting Division: Engineering Name of Reviewer: Greg Labrie Email and Phone Number: <u>GLabrie@adcogov.org</u> / 720-523-6824

ENG1: The applicant is required to apply for each proposed street vacation separately. The applicant shall submit a street vacation application for each proposed street.

ENG2: Public Works staff is required to review each street vacation request.

Commenting Division: Right-of-Way Name of Reviewer: Holden Pederson Email and Phone Number: <u>HPederson@adcogov.org</u> / 720-523-6847

ROW1: Staff is completing the review for the submitted Vacation Plat as if it will be considered as a single request that is depicted by a single Plat. If the request is eventually split into three separate components and individual Vacation Plats are required for each new application, then similar comments will apply to each Plat that is created as part of this overall request.

ROW2: The legal description for the right-of-way to be vacated by this plat will need to be changed if new Vacation Plats are required for each new application. Each separate Plat should depict a single Roadway Vacation request in relation to the existing lots and right-of-way within the project area (the existing conditions of the surrounding area), as compared to including all three requests on each Plat and depicting all three roads as being vacated.

ROW3: Vacation Name: (MAIN STREET VACATION PLAT) at the top of the sheet, followed by a subtitle identifying the section, township and range information along with County and State.

ROW4: Need to include a Purpose Statement as described in item #3 of the Roadway Vacation checklist. Example provided by the checklist: The purpose of this roadway vacation plat is to (describe).

ROW5: Need to include an Easement Preservation Note as described in item #5 of the Roadway Vacation checklist. Example provided by the checklist: Reserving, however, an easement for the continued use of existing sewer, gas, water and similar pipelines and appurtenances, and for electric, telephone, and similar lines and appurtenances within said street right-of-way.

ROW6: Provide labels or a legend to differentiate the line weights in order to clearly distinguish the areas that are proposed to be vacated as well as to clearly distinguish all street rights-of-way defined by the plat from other map lines by use of a distinct line type and/or thickness. The following statements are from the Roadway Vacation checklist:

- a. Street widths must be labeled from each right-of-way line normal to the corresponding street center line.
- b. All street center lines defined by the plat will be clearly distinguishable from other map lines by use of distinct line type and/or thickness.
- c. The plat must show the right-of-way lines, widths, locations and street names of all existing and proposed public or private streets within the proposed subdivision and immediately abutting the proposed subdivision.
- d. Legend: Provide a legend which designates all lines and symbols except where called out on plat drawing.

ROW7: Provide appropriate deed or plat recording information for each street that borders the subdivision boundary. From the Roadway Vacation checklist:

A. Existing street rights of way that intersect the subdivision boundary or are adjacent to said boundary lines shall be clearly labeled with the street name, right of way width and appropriate deed or plat recording information wherein the right of way is defined.

ROW8: Right-of-way width must be provided on the Plat for West 150th Avenue. If the applicant's proposal changes in order to vacate the entirety of this portion of West 150th Avenue or in order to vacate only half of this portion of the road, then the legal description for the right-of-way to be vacated by this plat may also need to be updated. The entirety of West 150th Avenue should be depicted on the Plat, not only the portion that is proposed to be vacated. Need street widths to indicate size of the portion that will be vacated and the size of any portion that will not be vacated.

ROW9: Provide current area in square feet of all lots impacted by this Roadway Vacation request.

ROW10: A second sheet may be required if all additional requirements cannot be fit on Sheet 1. The following statements are from the Roadway Vacation checklist.

- a. Readability: All line annotation and all other text will be easily and clearly readable. No text shall overwrite other text or be overwritten by map lines.
- b. Leader Lines: Use leader lines whenever a dimension is not clearly and unmistakably associated with a given line, line segment or arc.
- Multiple Sheets: Whenever a plat drawing spans multiple sheets, clear and well labeled match lines and a key map shall be included on each sheet. Labels will be of the nature "See Sheet of ".
 Duplicate street names, widths, lot numbers, tract names, easement labeling or any such labeling when any feature is shown on multiple sheets.

Commenting Division: Planning Name of Reviewer: Holden Pederson Email and Phone Number: <u>HPederson@adcogov.org</u> / 720-523-6847

No comment.

Commenting Division: Engineering Name of Reviewer: Greg Labrie Email and Phone Number: GLabrie@adcogov.org / 720-523-6824

ENG1: Development Engineering approves the vacation of Shoshone Street as described in the revised plat and supporting documentation.

Commenting Division: Right-of-Way Name of Reviewer: David Dittmer Email and Phone Number: DDittmer@adcogov.org / 720-523-6811 **Resubmittal Required**

ROW1: Revise Clerk and Recorder's signature block as follows:

At o'clock .M. on the day of , 20.

_____By:_____ Clerk and Recorder Deputy

Reception No._____

ROW2: Provide and/or note if the 100 yr. floodplain affects the ROW vacation

Complete

Complete

From:	Rick Reigenborn
То:	Holden Pederson
Subject:	RE: Request for Comments: VAC2020-00003 Plant and Hall Roadway Vacation
Date:	Wednesday, December 9, 2020 10:07:37 AM
Attachments:	image001.wmz
	image003.png

The Sheriff's Office is not opposed to the change.

Richard A. Reigenborn Sheriff Adams County Sheriff's Office 4430 S. Adams County Parkway, 1st Floor, Suite W5400 Brighton, CO 80601 303-655-3218 I <u>RReigenborn@adcogov.org</u>

From:	Loeffler - CDOT, Steven
То:	Holden Pederson
Cc:	David Dixon - CDOT
Subject:	Re: Request for Comments: VAC2020-00003 Plant and Hall Roadway Vacation
Date:	Wednesday, December 9, 2020 10:12:33 AM

Holden,

I have reviewed the referral request to vacate portions of the West 150th Avenue, Shoshone Street, and Tejon Street public right-of-way that are located adjacent to 1990 West 150th Avenue and 1981 West 149th Avenue and have no objections.

Thank you fo the opportunity to review this referral.

Steve Loeffler Permits Unit- Region 1

?

P 303.757.9891 | F 303.757.9886 2829 W. Howard PI. 2nd Floor, Denver, CO 80204 <u>steven.loeffler@state.co.us</u> | <u>www.codot.gov</u> | <u>www.cotrip.org</u>

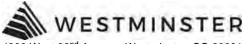
From:	McConnell, John
To:	Holden Pederson
Subject:	Request for Comments: VAC2020-00003 Plant and Hall Roadway Vacation
Date:	Wednesday, December 9, 2020 4:01:57 PM

Holden,

Thanks for allowing us to review this referral. The City of Westminster has no comments or concerns regarding this vacation application.

Best regards, John

John McConnell, AICP | Principal Planner City of Westminster Community Development V: 303.658.2474



4800 West 92nd Avenue, Westminster, CO 80031 Monday – Thursday, 7am to 6pm (Closed Friday)

Visit <u>eTRAKit</u> online to apply for projects and permits, submit plans, make payments and schedule inspections

PLEASE NOTE: City Hall remains closed to the public as the City of Westminster continues to support efforts to lessen the spread of COVID-19 (coronavirus). No reopening date has been established at this time. City Hall Staff members are available to serve you in a remote capacity and will interact with you via email during the closure. Thank you for your understanding and patience. We look forward to serving you.

From:	Gosselin, Steve
То:	Holden Pederson
Cc:	Justin Blair; Rick Reigenborn; dhall@ci.westminster.co.us
Subject:	RE: Request for Comments: VAC2020-00003 Plant and Hall Roadway Vacation
Date:	Wednesday, December 9, 2020 10:06:37 AM

Dear Holden,

The Fire District approves of the proposed vacations but wishes to clarify that both the currentlyused east half of Tejon Street and West 150th Avenue are required fire apparatus access roads for the properties located off of such roadways (i.e., presently only 1990 W. 150th Avenue and 15055 Tejon Street) and, therefore, shall be continued to be maintained as such in accordance with the Adams County Standards as noted in the proposal.

Should you have any additional questions, please do not hesitate to contact me.

Have a great day!

Steven Gosselin Division Chief - Fire Prevention North Metro Fire Rescue District 101 Spader Way Broomfield, CO 80020 Phone: (303) 252-3540 Fax: (720) 887-8336 E-mail: sgosselin@northmetrofire.org Website: www.northmetrofire.org



"Excellence Through Each Individual Act."



December 16, 2020

Holden Pederson Adams County Community and Economic Development 4430 South Adams County Parkway, Suite W2000A Brighton, CO 80601

RE: Plant and Hall Roadway Vacation, VAC2020-00003 TCHD Case No. 6669

Dear Mr. Pederson,

Thank you for the opportunity to review and comment on the roadway vacation for portions of West 150th Avenue, Shoshone Street, and Tejon Street located adjacent to 1990 West 150th Avenue and 1981 West 149th Avenue. Tri-County Health Department (TCHD) staff has reviewed the application for compliance with applicable environmental and public health regulations and principles of healthy community design. After reviewing the application, TCHD has no comments.

Please feel free to contact me at 720-200-1575 or <u>kboyer@tchd.org</u> if you have any questions about TCHD's comments.

Sincerely,

KBG____

Kathy Boyer, REHS Land Use and Built Environment Specialist III

cc: Sheila Lynch, Monte Deatrich, TCHD



December 21, 2020

Community & Economic Development Department 4430 South Adams County Parkway 1st Floor, Suite W2000B Brighton, CO 80601-8204

Re: VAC2020-00003 - Plant and Hall Roadway Vacation

Dear Holden Pederson:

On behalf of United Power, Inc., thank you for inviting us to review and comment on the VAC2020-00003 – Plant and Hall Roadway Vacation. After review of the information, United Power has no concerns or objection to the proposed vacate portions; contingent upon United Power's ability to maintain all existing rights, facilities/equipment, and existing easements. This request should not hinder our ability for future expansion, including all present and any future accommodations for electrical distribution.

Please note, the property owner/developer/contractor must submit an application along with CAD data for new electric service via <u>https://www.unitedpower.com/construction</u>. United Power would like to work with these persons early in the construction process on getting an electric design prepared so that we can request any additional easements needed and hopefully have those easements dedicated on the plat rather than obtaining separate document(s). Obtaining easements via a separate document can be time consuming and could cause delays.

<u>As a Reminder</u>: If further development in this area in the future occurs, future dedication for utilities will be **needed**. No permanent structures are acceptable within the dry utility easement(s); such as, window wells, wing walls, retaining walls, basement walls, roof overhang, anything affixed to the house like decks, etc. United Power considers any structure that impedes the access, maintenance, and safety of our facilities a permanent structure. No exceptions will be allowed, and any encroachments could result in penalties.

Service will be provided according to the rules, regulations, and policies in effect by United Power at the time service is requested. We look forward to safely and efficiently providing reliable electric power and outstanding service.

Thank you,

Amber Mendoza

Amber Mendoza ROW Agent 720.249.9315 | platreferral@unitedpower.com



Right of Way & Permits 1123 West 3rd Avenue Denver, Colorado 80223 Telephone: **303.571.3306** Facsimile: 303.571.3284 donna.l.george@xcelenergy.com

December 21, 2020

Adams County Community and Economic Development Department 4430 South Adams County Parkway, 3rd Floor, Suite W3000 Brighton, CO 80601

Attn: Holden Pederson

Re: Plant and Hall Roadway Vacation, Case # VAC2020-00003

Public Service Company of Colorado's Right of Way & Permits Referral Desk has reviewed the documentation for **Plant and Hall Roadway Vacation** and has **no apparent conflict**.

Donna George Right of Way and Permits Public Service Company of Colorado dba Xcel Energy Office: 303-571-3306 – Email: donna.l.george@xcelenergy.com

From:	Elizabeth White
To:	Holden Pederson
Cc:	"Elizabeth White"; michael@raritanfarm.com
Subject:	Plant and Hall Roadway Vacation, case number VAC2020-00003
Date:	Wednesday, December 23, 2020 11:25:06 AM

We wholeheartedly support our neighbors, Robert and Debra Plant, in their petition to vacate the portion of the West 150th Avenue, Shoshone Street, and Tejon Street public right of way at 1990 W 150th Avenue. We do this partly because we admire them and their mission of Mount Moriah Stables. Also, from a practical standpoint, many of our other neighbors have also vacated this right of way, and it seems very unlikely that a street will ever get built there, which is also fine by us. Thank you for your time.

Sincerely, Michael Burtscher and Elizabeth White 14985 Raritan St. Broomfield, CO 80023 Community & Economic Development Department Development Services Division

www.adcogov.org



4430 South Adams County Parkway 1st Floor, Suite W2000B Brighton, CO 80601-8218 PHONE 720.523.6800 FAX 720.523.6967

Request for Comments

Case Name: Plant and Hall Roadway Vacation Case Number: VAC2020-00003

December 9, 2020

The Adams County Board of County Commissioners is requesting comments on the following application: Vacate portions of the West 150th Avenue, Shoshone Street, and Tejon Street public right-of-way that are located adjacent to 1990 West 150th Avenue and 1981 West 149th Avenue. This request is located at 1990 W 150TH AVE. The Assessor's Parcel Number is 0157316206009, 0157316206011.

Applicant Information:

ROBERT AND DEBR PLANT 1990 W 150TH AVE BROOMFIELD, CO 800238718

Please forward any written comments on this application to the Community and Economic Development Department at 4430 South Adams County Parkway, Suite W2000A Brighton, CO 80601-8216 or call (720) 523-6800 by 12/23/2020 in order that your comments may be taken into consideration in the review of this case. If you would like your comments included verbatim please send your response by way of e-mail to HPederson@adcogov.org.

Once comments have been received and the staff report written, the staff report and notice of public hearing dates may be forwarded to you upon request. The full text of the proposed request and additional colored maps can be obtained by contacting this office or by accessing the Adams County web site at www.adcogov.org/planning/currentcases.

Thank you for your review of this case.

Holden Pederson Planner II

BOARD OF COUNTY COMMISSIONERS

Eva J. Henry DISTRICT 1 Charles "Chaz" Tedesco DISTRICT 2

Emma Pinter DISTRICT 3 Steve O'Dorisio

Mary Hodge

Community & Economic Development Department Development Services Division

www.adcogov.org



4430 South Adams County Parkway 1st Floor, Suite W2000B Brighton, CO 80601-8218 PHONE 720.523.6800 FAX 720.523.6967

Public Hearing Notification

Case Name: Case Number: Board of County Commissioners Hearing Date: Plant and Hall Roadway Vacation VAC2020-00003 05/25/2021 at 9:30 a.m.

April 15, 2021

A public hearing has been set by the Board of County Commissioners to consider the following request: Vacate a portion of the Shoshone Street public right-of-way that is located adjacent to 1990 West 150th Avenue and 1981 West 149th Avenue. The Assessor's Parcel Number(s) are 0157316206009 & 0157316206011.

Applicant/ Owner Information: Robert and Deborah Plant 1990 W 150th Avenue Broomfield, Colorado 80023

The Board of County Commissioners meeting is broadcast live on the Adams County YouTube channel and members of the public will be able to submit comments prior to the start of the public hearing that will then be entered into the record. The eComment period opens when the agenda is published and closes at 4:30 p.m. the Monday prior to the noticed meeting. For instructions on how to access the public hearing and submit comments, please visit http://www.adcogov.org/bocc for up to date information.

This will be a public hearing and any interested parties may attend and be heard. The Applicant and Representative's presence at this hearing is requested. The full text of the proposed request and additional colored maps can be obtained by accessing the Adams County Community and Economic Development Department website at www.adcogov.org/planning/currentcases.

Thank you for your review of this case.

-fayla Bajelan

Layla Bajelan, Long Range Planner II Case Manager LBajelan@adcogov.org 720.523.6863

BOARD OF COUNTY COMMISSIONERS

Charles "Chaz" Tedesco DISTRICT 2 Emma Pinter DISTRICT 3 Steve O'Dorisio DISTRICT 4 Lynn Baca DISTRICT 5

PUBLICATION REQUEST

Case Name: Plant and Hall Roadway Vacation

Case Number: VAC2020-00003

Board of County Commissioners Hearing Date: 05/25/2021 at 9:30 a.m.

Case Manager: Layla Bajelan, Long-Range Planner II, <u>LBajelan@adcogov.org</u> 720.523.6863 **Request:** Vacate a portion of the Shoshone Street public right-of-way that is located adjacent to 1990 West 150th Avenue and 1981 West 149th Avenue.

Parcel Number (s): 0157316206009 & 0157316206011

Address of the Request: 1990 W 150th Avenue & 1981 W 149th Avenue

Applicant/Owner: Robert and Deborah Plant 1990 W 150th Avenue Broomfield, Colorado 80023 Legal Description: Lot 1, Wright Acres, formerly known as Lots 1 through 4 of Block 5, Waddle Subdivision, County of Adams, State of Colorado. & WADDLE SUBD BLK 5 AMND PLAT LOT 1 County of Adams, State of Colorado.

Virtual Meeting and Public Comment Information:

These meetings will be held virtually. Please visit <u>http://www.adcogov.org/bocc</u> for up to date information on accessing the public hearings and submitting comment prior to the hearings. The full text of the proposed request and additional colored maps can be obtained by accessing the Adams County Community and Economic Development Department website at www.adcogov.org/planning/currentcases.



Referral Listing Case Number VAC2020-00003 Plant and Hall Roadway Vacation

Agency	Contact Information
ADAMS 12 FIVE STAR SCHOOLS	MATT SCHAEFER - PLANNING MANAGER 1500 E. 128TH AVENUE THORNTON CO 80241 720-972-4289 matt.schaefer@adams12.org
Adams County Attorney's Office	Christine Fitch 4430 S Adams County Pkwy Brighton CO 80601 720-523-6352 CFitch@adcogov.org
Adams County CEDD Development Services Engineer	Devt. Services Engineering 4430 S. Adams County Pkwy. Brighton CO 80601 720-523-6800
Adams County CEDD Right-of-Way	Mark Alessi 4430 S. Adams County Pkwy. Brighton CO 80601 720-523-6837 malessi@adcogov.org
Adams County Community Safety & Wellbeing, Neighborhood Services	Gail Moon 4430 S. Adams County Pkwy. Brighton CO 80601 720-523-6856 gmoon@adcogov.org
Adams County Development Services - Building	Justin Blair 4430 S Adams County Pkwy Brighton CO 80601 720-523-6825 JBlair@adcogov.org
Adams County Parks and Open Space Department	Aaron Clark (303) 637-8005 aclark@adcogov.org
Adams County Parks and Open Space Department	Marc Pedrucci 303-637-8014 mpedrucci@adcogov.org
Adams County Sheriff's Office	Rick Reigenborn (303) 654-1850 rreigenborn@adcogov.org

Agency	Contact Information
Adams County Sheriff's Office	303-655-3283 CommunityConnections@adcogov.org
Century Link, Inc	Brandyn Wiedreich 5325 Zuni St, Rm 728 Denver CO 80221 720-578-3724 720-245-0029
CITY OF WESTMINSTER	Rita McConnell 4800 W 92ND AVE. WESTMINSTER CO 80031 303-658-2093 planning@cityofwestminster.us
CITY OF WESTMINSTER	Andy Walsh 4800 W 92nd Avenue WESTMINSTER CO 80031 303-658-2563 awalsh@cityofwestminster.us
COLORADO DEPT OF TRANSPORTATION	Steve Loeffler 2000 S. Holly St. Region 1 Denver CO 80222 303-757-9891 steven.loeffler@state.co.us
COMCAST	JOE LOWE 8490 N UMATILLA ST FEDERAL HEIGHTS CO 80260 303-603-5039
METRO WASTEWATER RECLAMATION	CRAIG SIMMONDS 6450 YORK ST. DENVER CO 80229 303-286-3338 CSIMMONDS@MWRD.DST.CO.US
NORTH METRO FIRE DISTRICT	Steve Gosselin 101 Lamar Street Broomfield CO 80020 (303) 452-9910 sgosselin@northmetrofire.org
NS - Code Compliance	Brooke Pettry 4430 S. Adams County Pkwy Brighton CO 80601 720.523.6206 bpettry@adcogov.org
REGIONAL TRANSPORTATION DIST.	Engineering RTD 1560 BROADWAY SUITE 700 DENVER CO 80202 303-299-2439 engineering@rtd-denver.com
United Power	303-659-0551 platreferral@unitedpower.com

Agency	Contact Information
WESTMINSTER FIRE DEPT.	CAPTAIN DOUG HALL 9110 YATES ST. WESTMINSTER CO 80031 303-430-2400 x4542 dhall@ci.westminster.co.us
Xcel Energy	Donna George 1123 W 3rd Ave DENVER CO 80223 303-571-3306 Donna.L.George@xcelenergy.com
Xcel Energy	Donna George 1123 W 3rd Ave DENVER CO 80223 303-571-3306 Donna.L.George@xcelenergy.com

ARJUNA JAMES AND ARJUNA SANDRA A 14971 RARITAN ST BROOMFIELD CO 80023-6224

FARASI INVESTMENTS LLC 601 BRECKENRIDGE DR BROOMFIELD CO 80020-6083

FAUST RUSSELL E AND CELESTE M 1740 W 149TH AVE BROOMFIELD CO 80023-6272

GREEN DAN A AND GREEN DOROTHEA B 14832 SHOSHONE ST BROOMFIELD CO 80023-6227

GREEN DOROTHEA B 14832 SHOSHONE ST BROOMFIELD CO 80023-6227

HAY ARTHUR JAMES AND HAY ARTHUR REBECCA 14880 ZUNI ST BROOMFIELD CO 80023-6207

RIVERA DOROTHY C 305 BAKER LN ERIE CO 80516-9062

STEPHEN GARY W 1622 W 149TH AVE BROOMFIELD CO 80023-6214

ARJUNA JAMES AND ARJUNA SANDRA A OR CURRENT RESIDENT 14971 RARITAN ST BROOMFIELD CO 80023-6224

BETHERS JOHN AND BETHERS AILEEN OR CURRENT RESIDENT 1780 W 152ND AVE BROOMFIELD CO 80023-6362 BROWN CHRISTI L OR CURRENT RESIDENT 1720 W 150TH PL BROOMFIELD CO 80023-6237

BURTSCHER MICHAEL AND WHITE ELIZABETH K OR CURRENT RESIDENT 14985 RARITAN ST BROOMFIELD CO 80023-6224

DE CARLO DAVID J AND DE CARLO ROBIN L OR CURRENT RESIDENT 2231 W 149TH AVE BROOMFIELD CO 80023-6279

DEFFENBAUGH THEODORE R REVOCABLE TRUST AND QUARATINO NATALIE A REVOCABLE TRUST THE OR CURRENT RESIDENT 15000 ZUNI ST BROOMFIELD CO 80023-6235

DI VIRGILIO JOHN A AND DI VIRGILIO ROBYN K OR CURRENT RESIDENT 14844 TEJON ST BROOMFIELD CO 80023-8425

FARMER RUSSELL E AND FARMER NADA C OR CURRENT RESIDENT 15098 ZUNI ST BROOMFIELD CO 80023-6235

FAUST RUSSELL E AND FAUST CELESTE M OR CURRENT RESIDENT 1740 W 149TH AVE BROOMFIELD CO 80023-6272

GERBRANDT GORDON E AND GERBRANDT KAREN R OR CURRENT RESIDENT 15055 TEJON ST BROOMFIELD CO 80023-6253

GREEN DAN A AND GREEN DOROTHEA B OR CURRENT RESIDENT 14832 SHOSHONE ST BROOMFIELD CO 80023-6227

HALL ERIK AND HALL MICHELLE OR CURRENT RESIDENT 1981 W 149TH AVE BROOMFIELD CO 80023-6216 HAY ARTHUR JAMES AND HAY ARTHUR REBECCA OR CURRENT RESIDENT 14880 ZUNI ST BROOMFIELD CO 80023-6207

LECHTENBERG KAREN S AND LECHTENBERG TRAVIS F OR CURRENT RESIDENT 1650 W 150TH PL BROOMFIELD CO 80023-6237

MARINI ROMANO AND MARINI LILLIAN OR CURRENT RESIDENT 2081 W 149TH AVE BROOMFIELD CO 80023-6217

PFRETZSCHNER DONALD B AND PFRETZSCHNER BARBARA L OR CURRENT RESIDENT 1881 W 149TH AVE BROOMFIELD CO 80023-6215

PITARD FRANCIS F AND PITARD DELORIS A OR CURRENT RESIDENT 14800 TEJON ST BROOMFIELD CO 80023-8410

PLANT ROBERT B AND PLANT DEBRA L OR CURRENT RESIDENT 1990 W 150TH AVE BROOMFIELD CO 80023-8718

SANDER RONALD/HELENE LIVING TRUST OR CURRENT RESIDENT 2181 W 149TH AVE BROOMFIELD CO 80023

SWEARNGAIN DONALD E AND PATRICIA H OR CURRENT RESIDENT 1721 W 150TH PL BROOMFIELD CO 80023

THE RHONDA D ROBERTS LIVING TRUST OR CURRENT RESIDENT 14781 TEJON ST BROOMFIELD CO 80023-6232

VIJAY FAMILY 2020 TRUST OR CURRENT RESIDENT 14980 ZUNI ST BROOMFIELD CO 80023-6239 CURRENT RESIDENT 2190 W 149TH AVE BROOMFIELD CO 80023-6219

CURRENT RESIDENT 1757 W 149TH AVE BROOMFIELD CO 80023-6226

CERTIFICATE OF POSTING



I, Layla Bajelan, do hereby certify that I had the property posted at

R.O.W. East of 1990 West 150th Avenue and 1981 West 149th Avenue

on May 3rd, 2021

In accordance with the requirements of the Adams County Zoning Regulations

fayla Bajelan

Layla Bajelan

Plant and Hall Roadway Vacation

VAC2020-00003 1990 West 150th Avenue and 1981 West 149th Avenue

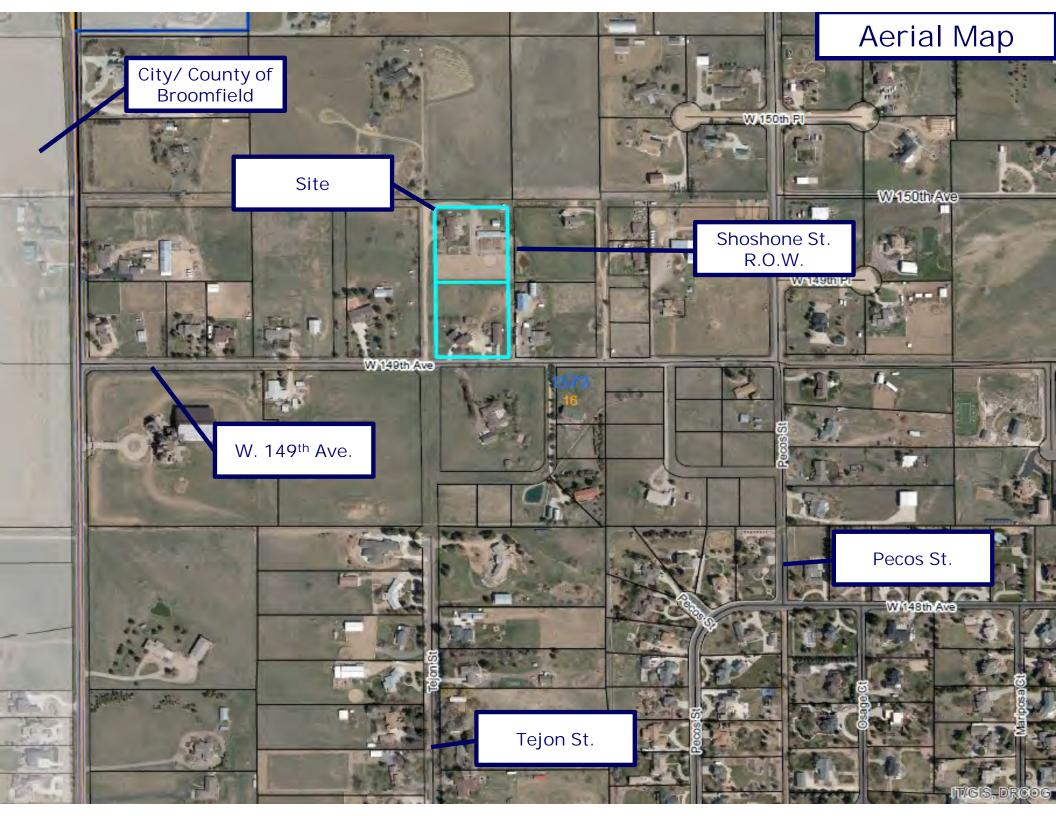
May 25, 2021 Board of County Commissioners Public Hearing Case Manager: Layla Bajelan on behalf of Holden Pederson

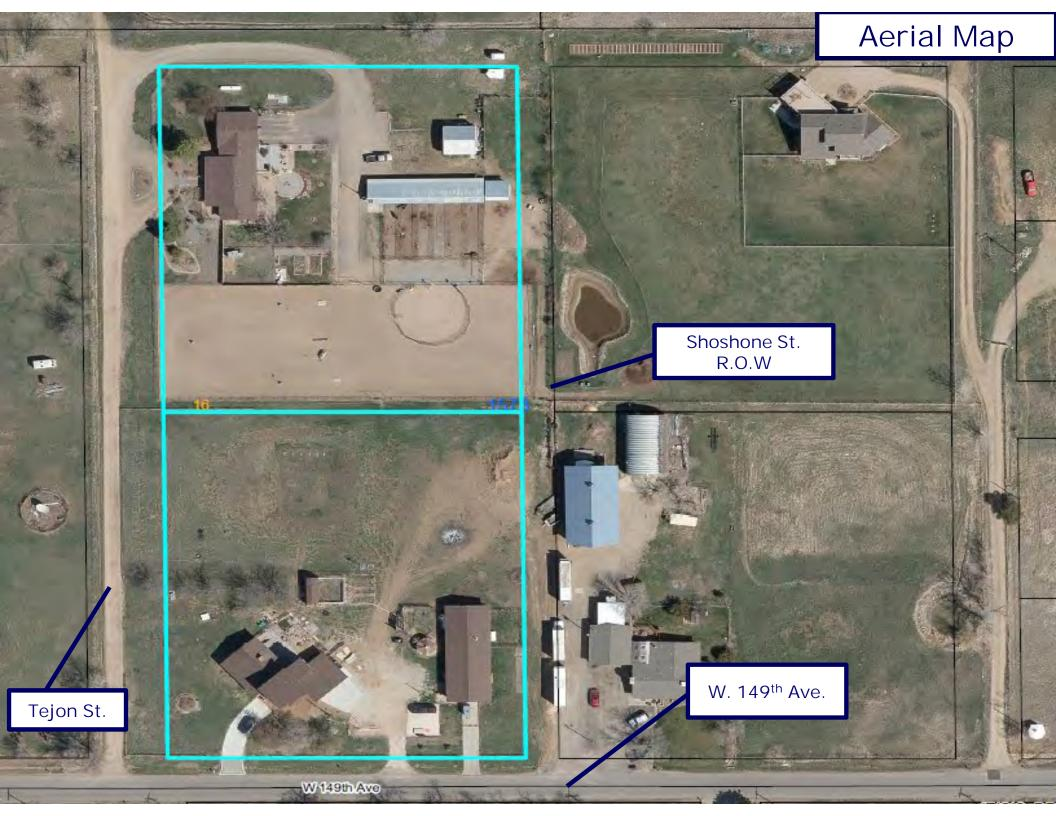


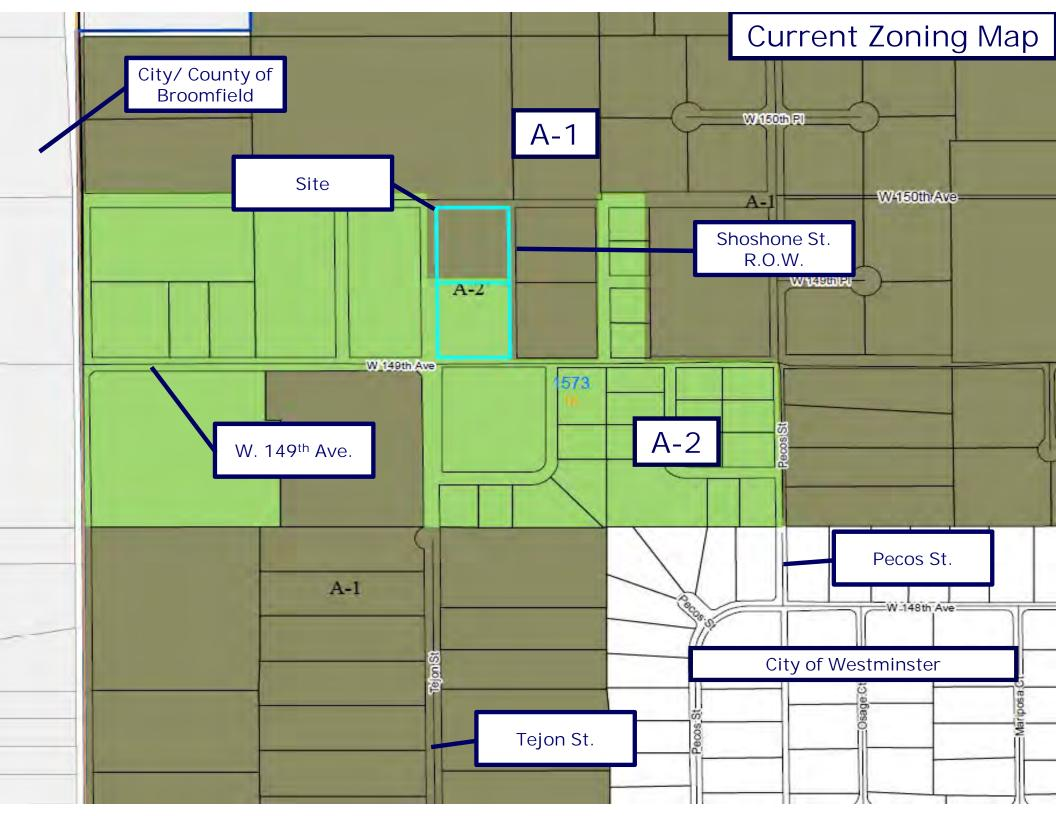
 Vacate a portion of the Shoshone Street public right-of-way that is located adjacent to 1990 West 150th Avenue and 1981 West 149th Avenue

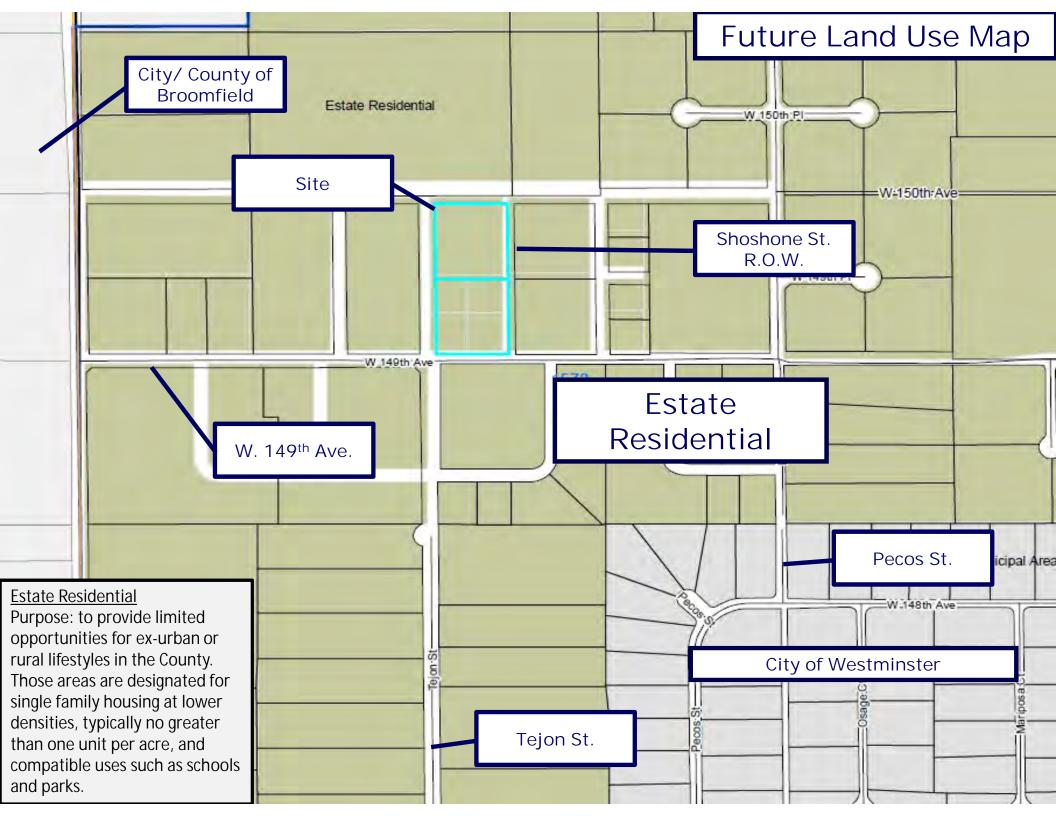
Background

- Initial Request- vacate a portion of Shoshone Street, a portion of West 150th Avenue, and a portion of Tejon Street.
- Today, only the western half of the Shoshone Street ROW exists
- In 2004, approval of the nearby Waddle Subdivision, Block 6 Amended Plat vacated the eastern portion of the Shoshone Street ROW.





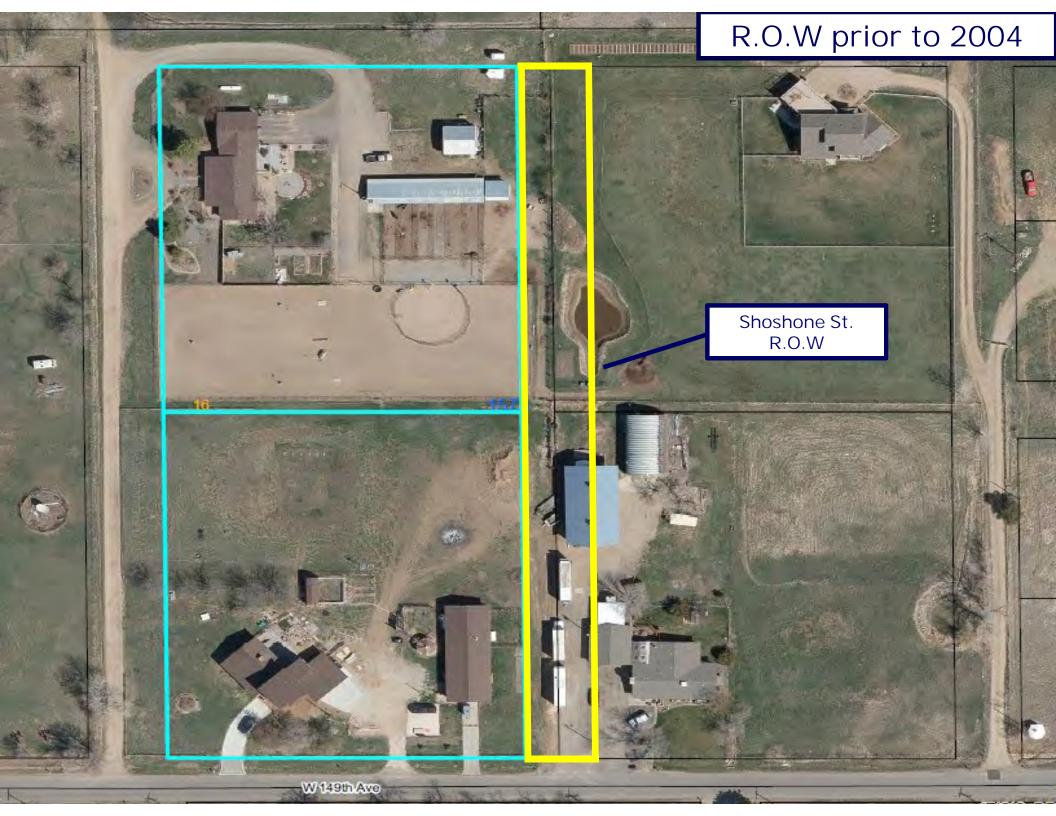


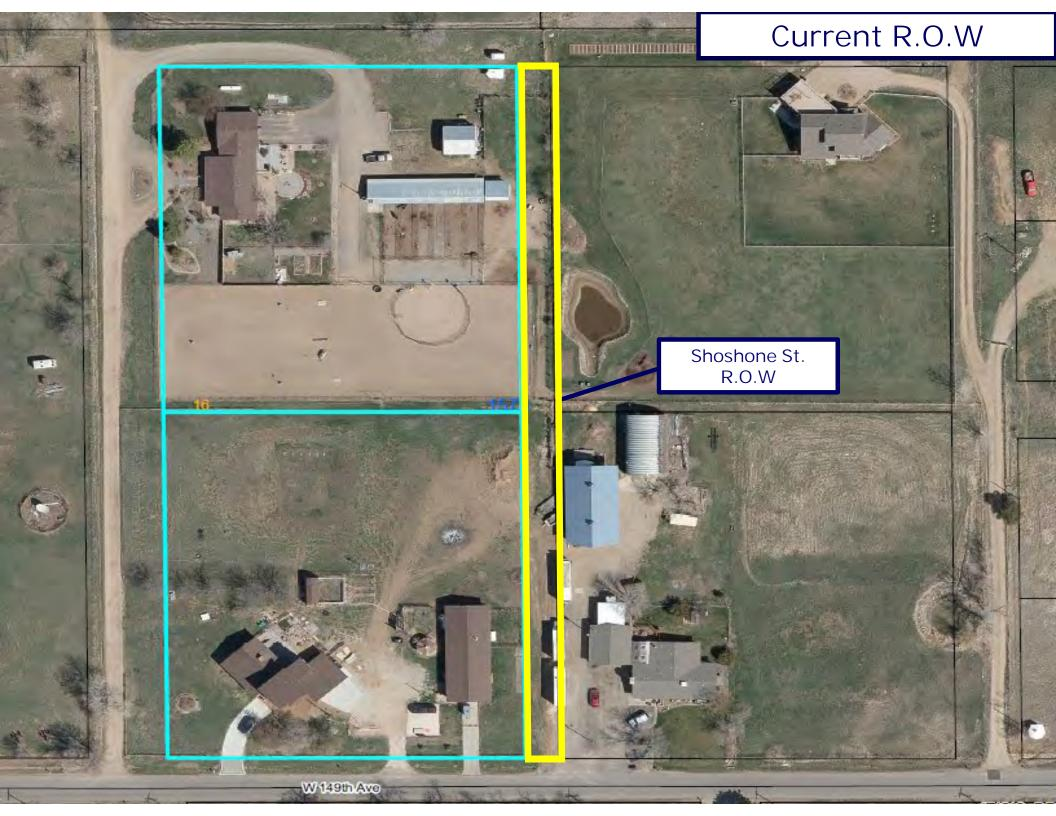


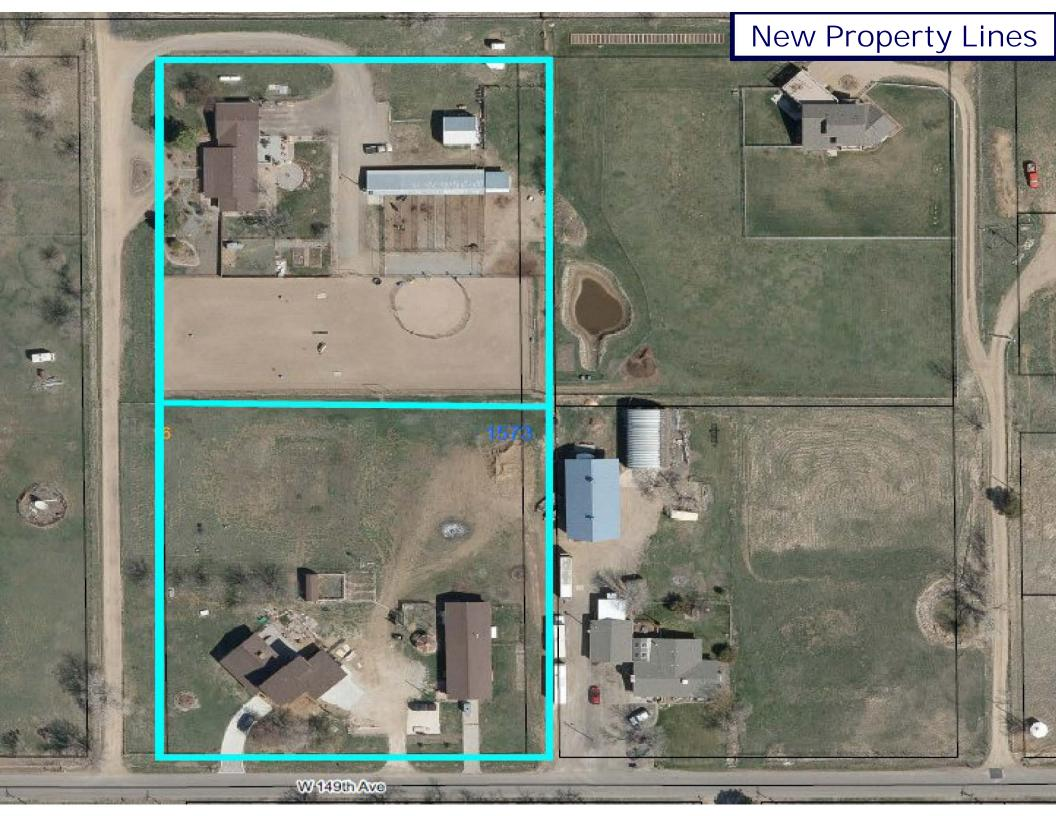
Criteria of Approval

Section 2-02-18-08-05

- 1. Complies with standards and regulations.
- 2. Nonconforming lots are not created, or nonconformity is not increased.
- 3. Complies with purpose and intent of subdivision regulations.
- 4. Approval will not harm public health, safety, and welfare.
- 5. Does not leave any land without an established public road or private access easement.
- 6. If the roadway is a state or federal highway, approval by the state transportation commission.













Referral Period

Notifications Sent *	# of Comments Received
32	1

* Property Owners and Occupants within 750-feet

Public Comment: Support

Referral Agencies:

- Responding with Initial Concern: ADCO Public Works and North Metro Fire Rescue District
- Responding without Concern: ADCO Sherriff's Dept., City of Westminster, CDOT, TCHD, United Power, Xcel

Recommendation

• Staff recommends Approval of the Roadway Vacation request VAC2020-00003 with 6 Findings-of-Fact.

Recommended Findings-of-fact:

- 1. The roadway vacation complies with these standards and regulations and the original conditions of approval.
- 2. Nonconforming lots are not created, and in the case of nonconforming lots, the nonconformity is not increased.
- 3. The roadway vacation is in keeping with the purpose and intent of the subdivision regulations.
- 4. The approval will not adversely affect the public health, safety, and welfare.
- 5. The vacation does not leave any land adjoining the roadway without an established public road or private access easement connecting said land with another established public road.
- 6. If the roadway is a state or federal highway, the vacation has been approved by the state transportation commission.