

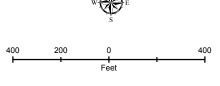
Attachment A Adams County Fair Parking Plan: Overview Map











Map Prepared: 5/24/2016

Adams County Business Solutions Group 4430 South Adams County Parkway, 1st Floor Brighton, CO 80601 Tel: 720.523.6800 www.adcogov.org/gis

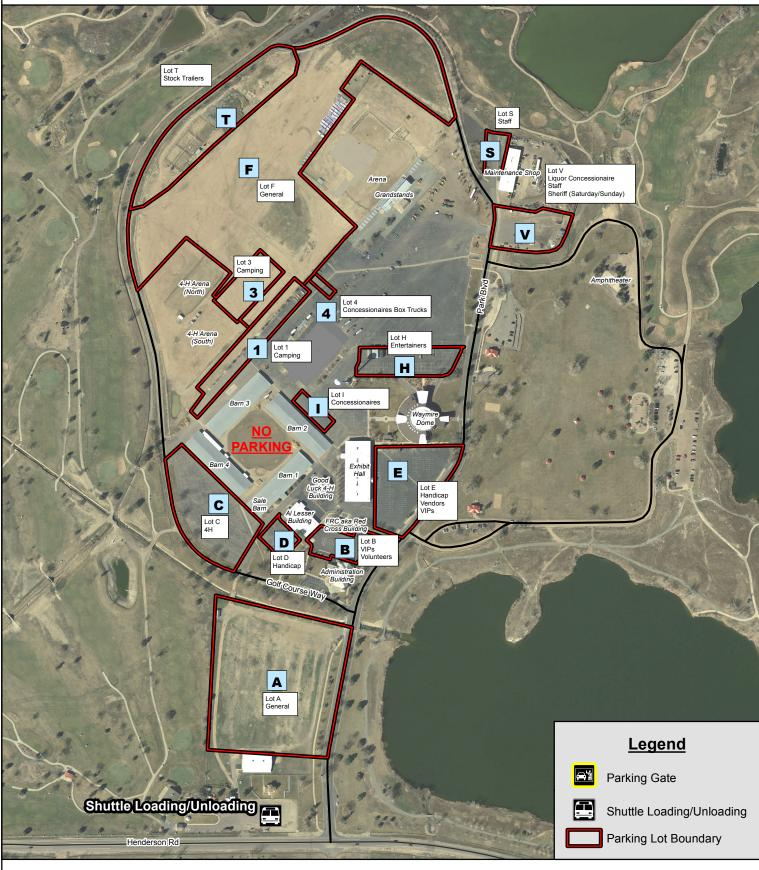
<u>Disclaimer</u>.

Although every reasonable effort has been made to ensure the accuracy of the information provided on this map, Adams County cannot be responsible for consequences resulting from omissions or errors in the information and raphic representations made herein. Users should consult with the Adams County Business Solutions Group to ascertain whether any modifications have been made since the publication of this material.



Attachment B Adams County Fair Parking Plan: On-Site Map

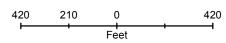




<u>Disclaimer:</u>
Although every reasonable effort has been made to ensure the accuracy of the information provided on this map, Adams County cannot be responsible for consequences resulting from omissions or errors in the information and graphic representations made herein. Users should consult with the Adams County Business Solutions Group to ascertain whether any modifications have been made since the publication of this material.

Map Prepared: 5/24/2016

Adams County Business Solutions Group 4430 South Adams County Parkway, 1st Floor Brighton, CO 80601 Tel: 720.523.6800 www.adcogov.org/gis







Attachment B-1 Adams County Fair Parking Plan: Parking Gates Map

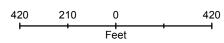




<u>Disclaimer:</u>
Although every reasonable effort has been made to ensure the accuracy of the information provided on this map, Adams County cannot be responsible for consequences resulting from omissions or errors in the information and graphic representations made herein. Users should consult with the Adams County Business Solutions Group to ascertain whether any modifications have been made since the publication of this material.

Map Prepared: 5/24/2016

Adams County Business Solutions Group 4430 South Adams County Parkway, 1st Floor Brighton, CO 80601 Tel: 720.523.6800 www.adcogov.org/gis

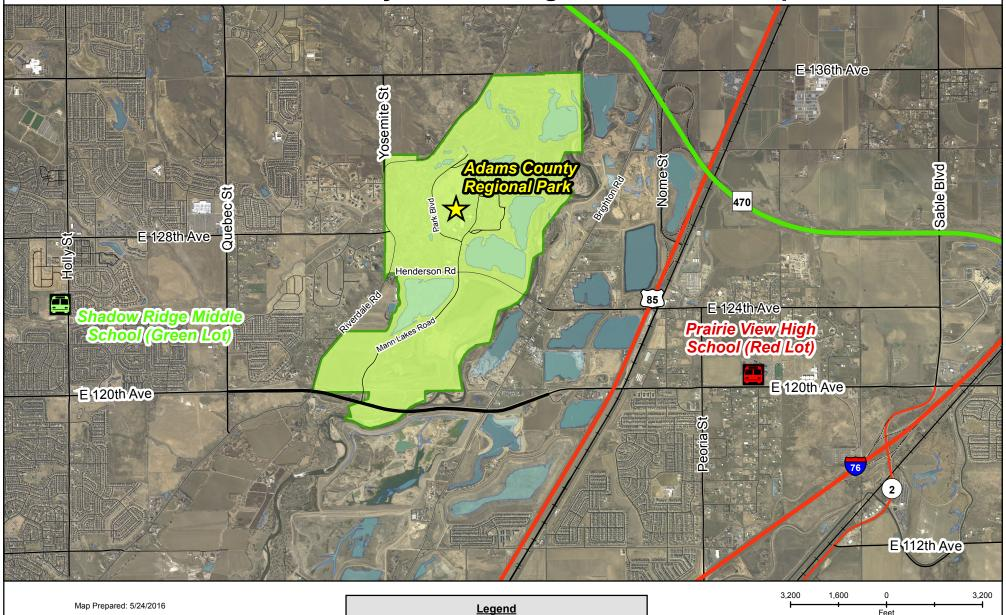






Attachment C Adams County Fair Parking Plan: Off-Site Map





Adams County Business Solutions Group 4430 South Adams County Parkway, 1st Floor Brighton, CO 80601 Tel: 720.523.6800 www.adcogov.org/gis

Disclaimer:
Although every reasonable effort has been made to ensure the accuracy of the information provided on this map, Adams County cannot be responsible for consequences resulting from omissions or errors in the information and graphic representations made herein.

Users should consult with the Adams County Business Solutions Group to ascertain



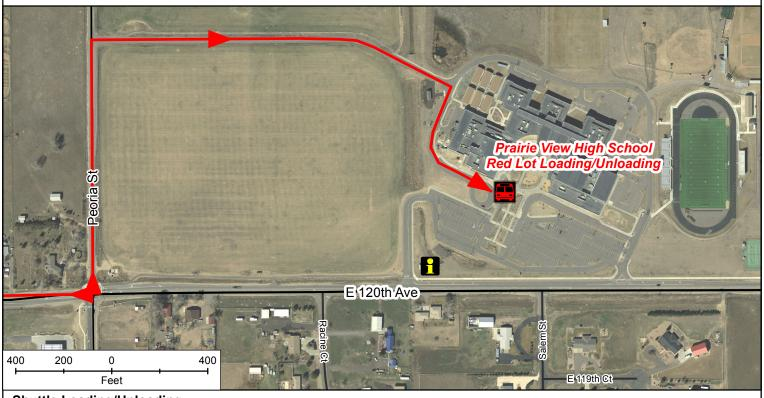






Attachment C-1 Adams County Fair Parking Plan: Prairie View High School Map





Shuttle Loading/Unloading



Shuttle Route to Fair

Map Prepared: 5/24/2016

Adams County Business Solutions Group Additis County Dustriess Solutions Group
4430 South Adams County Parkway, 1st Floor
Brighton, CO 80601
Tel: 720.523.6800
www.adcogov.org/gis



www.accogov.org/gis

<u>Disclaimer:</u>
Although every reasonable effort has been made to ensure the accuracy of the information provided on this map, Adams County cannot be responsible for consequences resulting from omissions or errors in the information and graphic representations made herein. Users should consult with the Adams County Business Solutions Group to ascertain whether any modifications have been made since the publication of this material. Approximately 4 miles one-way 9 minutes estimated travel time

Thursday (8/4/16): 9:30AM-12AM Friday (8/5/16): 9AM-12:30AM Saturday (8/6/16): 9AM-12:30AM Sunday (8/7/16): 9AM-10PM





Adams County Regional Park



Prairie View High School



Variable Message Board Location

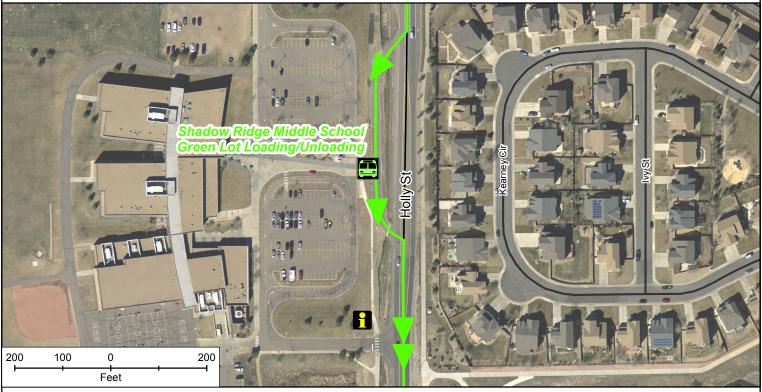


Shuttle Route

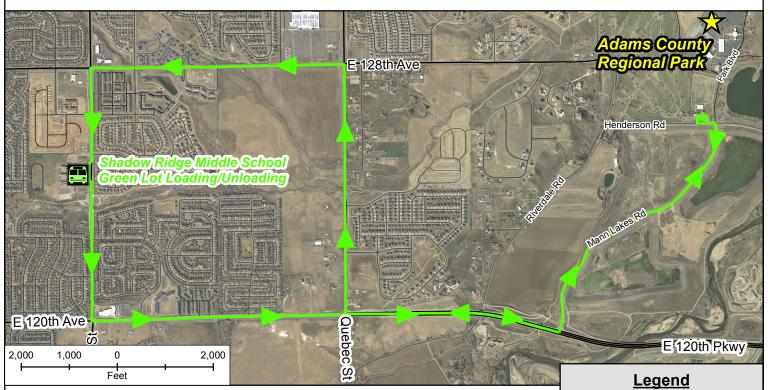


Attachment C-2 Adams County Fair Parking Plan: Shadow Ridge Middle School Map





Shuttle Loading/Unloading



Shuttle Route to Fair

Map Prepared: 5/24/2016

Adams County Business Solutions Group Additis County Dustriess Solutions Group
4430 South Adams County Parkway, 1st Floor
Brighton, CO 80601
Tel: 720.523.6800
www.adcogov.org/gis



www.accogov.org/gis

<u>Disclaimer:</u>
Although every reasonable effort has been made to ensure the accuracy of the information provided on this map, Adams County cannot be responsible for consequences resulting from omissions or errors in the information and graphic representations made herein. Users should consult with the Adams County Business Solutions Group to ascertain whether any modifications have been made since the publication of this material. Approximately 4 miles one-way 10 minutes estimated travel time

Schedule:

Thursday (8/4/16): 9:30AM-12AM Friday (8/5/16): 9AM-12:30AM Saturday (8/6/16): 9AM-12:30AM Sunday (8/7/16): 9AM-10PM



Adams County Regional Park



Shadow Ridge Middle School



Variable Message Board Location



Shuttle Route



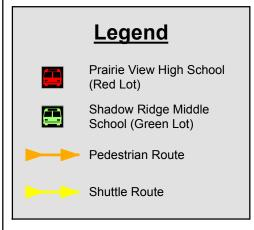
Attachment C-3 Adams County Fair Parking Plan: Museum Map





Shuttle Loading/Unloading





Map Prepared: 5/24/2016

Adams County Business Solutions Group 4430 South Adams County Parkway, 1st Floor Brighton, CO 80601 Tel: 720.523.6800

Disclaimer:

Although every reasonable effort has been made to ensure the accuracy of the information provided on this map, Adams County cannot be responsible for consequences resulting from omissions or errors in the information and graphic representations made herein. Users should consult with the Adams County Business Solutions Group to ascertain whether any modifications have been made since the publication of this material.

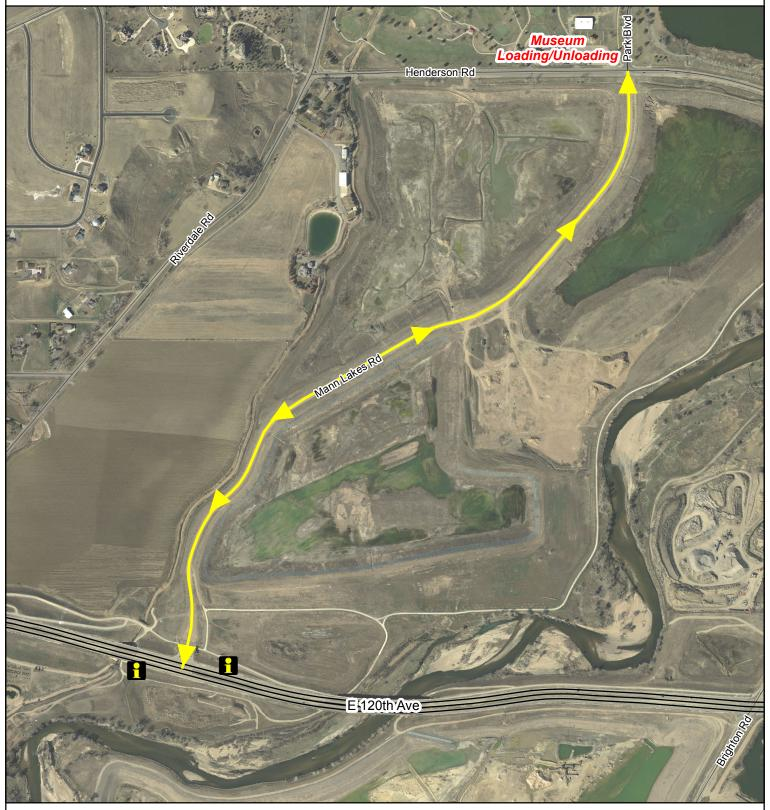


Pedestrian Routes from Shuttle to Fair



Attachment C-4 Adams County Fair Parking Plan: Mann Lakes Road Map





Map Prepared: 5/24/2016

Adams County Business Solutions Group
4430 South Adams County Parkway, 1st Floor
Brighton, CO 80601
Tel: 720.523.6800
www.adcogov.org/gis



<u>Disclaimer:</u> www.adcogov.org/gis
<u>Although every reasonable effort has been made to ensure the accuracy of the information provided on this map, Adams County cannot be responsible for consequences resulting from omissions or errors in the information and graphic representations made herein. Users should consult with the Adams County Business Solutions Group to ascertain whether any modifications have been made since the publication of this material.</u>

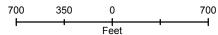
<u>Legend</u>



Variable Message Board Location



Mann Lakes Road





Attachment F Adams County Fair Parking Plan - Message Board Location Map



